MISSOURI ROAD AND BRIDGE PROGRAM



Missouri Department of Transportation



www.modot.org

TABLE OF CONTENTS

Message from the Director	i
Financial and Regional Planning Process Summary	iii
Reference Information	iv
About this Program	v
Summary of At Risk Projects	1
Northwest District Construction Program	14
Northeast District Construction Program	30
Kansas City District Construction Program	51
Central District Construction Program	78
St. Louis District Construction Program	107
Southwest District Construction Program	135
Southeast District Construction Program	168
Statewide Summary Reports	214
Operations and Maintenance Summary	216

MESSAGE FROM THE DIRECTOR



The state's transportation system is a tremendous asset for Missouri. A significant component of the state system is the 33,825 miles of roads and 10,387 bridges, both of which rank among the largest for any state in the nation. On average, Missouri drivers pay \$32 per month in fuel taxes and fees to fund the maintenance and improvements to this asset. Over the last 10 years, Missourians have invested in 4,221 projects totaling \$10.7 billion to maintain and improve the system. Looking forward, \$7.75 billion is estimated to be available for projects over the next five years for additional improvements. Including design and project development costs, the 2023-2027 Statewide Transportation Improvement Program totals \$10 billion, the largest program in Missouri history.

Last year, Missouri's motor fuel tax increased for the first time in 25 years. Senate Bill 262 increased Missouri's 17-cent motor fuel tax for the first time since 1996. Beginning in October 2021, the state fuel tax increased by 2.5 cents per gallon and will be phased in over five years, increasing each year by 2.5 cents until reaching the full 12.5 cents in July 2025. When fully implemented, Missouri's state fuel tax will be 29.5 cents per gallon. In total, the additional 12.5 cents will generate approximately \$500 million a year with \$350 million for the State Road Fund and \$75 million each for counties and cities.

The projects listed as "at risk" in this document could be removed with the repeal of SB262, subject to further review during the annual Statewide Transportation Improvement Program process with planning partners. The recent increase does offer a unique refund option. Missourians can request a refund for the amount they spend annually on the portion of the new tax through the Missouri Department of Revenue.

The list of projects is fiscally constrained by programming 80% of estimated financial resources for the five-year plan. This constraint is proving its value as inflation pressures continue to mount. The FY2022 projects came in at \$139 million, or 11.3%, over budget, which must be covered in the FY2024 STIP update, as well as construction cost increases in FY2023-2025. The schedule identified in this document may have to be adjusted unless inflation abates.

Despite the funding increase, transportation needs still greatly outweigh funding available. MoDOT works with its regional transportation planning partners to prioritize needs and fund projects that provide the greatest return on investment to taxpayers. Across every region of the state, feedback from Missourians has consistently prioritized maintaining the existing system as the highest priority. Other priorities include projects that improve safety and reliability, spur economic growth and provide more transportation choices. The five-year list of projects is fiscally constrained. The FY2022 projects came in \$139 million, or 11.3%, over budget, which must be covered in the FY2024 costs.

MESSAGE FROM THE DIRECTOR

With the priority of maintaining the existing system, MoDOT has developed asset management plans for each district with the goal to maintain current pavement and bridge conditions. The asset management plans focus on preventive maintenance improvements to keep good roads and bridges in good condition. Research shows preventive maintenance solutions, such as cyclical overlays on roads in good condition, are the most cost-effective approach to taking care of road and bridge assets. If preventive maintenance investments were not made, the cost of improving the asset in poor condition can cost four to ten times more.

One of the assets we're striving to maintain is our rural infrastructure. Over the next five years, the Missouri Highways and Transportation Commission is making a historic \$1.98 billion investment in minor and low-volume pavement and bridges. This includes thousands of lane miles of roadway improvements and hundreds of bridge repairs and replacements.

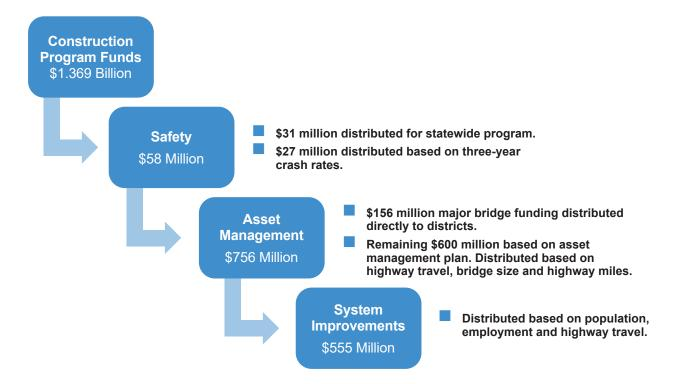
The projects in the Program deliver what taxpayers have asked for – take care of the existing system. While \$7.75 billion of available funding for construction represents a significant investment, many regions will only have adequate funding to maintain current pavement and bridge conditions. While maintaining the status quo is not what Missourians desire, it is not prudent for the state to expand the transportation system in regions that struggle to take care of the existing system.

Each MoDOT district receives funding to invest in Missouri's transportation system. Since 2003, the Missouri Highways and Transportation Commission has used a formula to distribute construction program funds for road and bridge improvements to each of its districts. The formula provides funding for safety improvements, asset management and system improvements.

Financial and Regional Planning Process Summary

The majority of funding for state roads and bridges comes from state and federal fuel taxes. Other funding sources include vehicle sales taxes, vehicle and driver licensing fees, interest earned on invested funds and other miscellaneous collections.

These funds are available for MoDOT's operating and construction program budgets. MoDOT's operating budget includes staff and expenses for maintenance, fleet, facilities, information systems and administrative activities. The remaining funds are available for the Program, which is the largest area of MoDOT's budget. STIP funds are allocated annually to districts using the following formula (based on 2023 categories and amounts):



Once construction program funds are distributed to districts, MoDOT collaborates with regional planning groups to identify local priorities based on projected available funding. The regional transportation improvement plans are brought together to form MoDOT's Program. There are two types of regional planning groups in the state: urban areas have Metropolitan Planning Organizations, and rural areas have Regional Planning Commissions. Board members for each of these groups are typically city and county leadership, elected officials and local business owners.

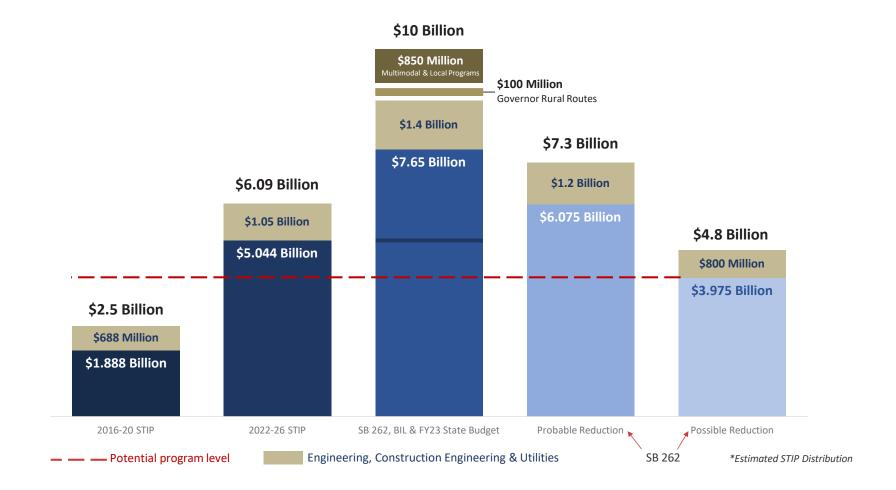
The regional planning groups reach out to local citizens to identify transportation needs. MoDOT staff assists regions to prioritize those needs based on road and bridge conditions, traffic safety data and overall mobility. The prioritization process also includes balancing priorities with available funds.

Reference Information

Asset Management	A strategic practice focused on using limited resources for the preservation, operation and management of the state's transportation infrastructure.
Bipartisan Infrastructure Law (BIL)/ Infrastructure Investment and Jobs Act (IIJA)	Authorizes federal surface transportation funding for highways, highway safety, transit and rail for the five-year period from October 1, 2021 to September 30, 2026.
Capital Improvement Project	A transportation improvement that substantially increases the capacity of the transportation system, such as new travel lanes, interchanges or bridges.
CARES Act	The Coronavirus, Aid, Relief, and Economic Security (CARES) Act provides economic stimulus to Americans in response to the economic fallout of the Coronavirus (COVID-19) pandemic.
CRRSAA	The Coronavirus Response and Relief Supplemental Appropriations Act was signed into law on December 27, 2020, to help mitigate the financial impact of the COVID-19 pandemic.
Fiscal Year	This is the 12-month period to which the annual Program budget applies. The State of Missouri fiscal year is July 1 through June 30. The Program fiscal year is July 1 through June 30.
Focus on Bridges	A program to repair or replace several of the state's worst bridges. Projects are noted with a "FOCUS ON BRIDGES" watermark.
Governor's Rural Route Funds	The Governor's FY 2023 budget included \$100 million for rural low-volume routes across the state. Projects are noted with a "GOVERNORS RURAL ROUTE FUNDS" watermark.
Inflation	Three percent project growth factor compounded annually is applied to right-of-way and construction in programs years 2, 3, 4, and 5.
Lane Miles	Represents the centerline length multiplied by the number of lanes on pavement improvement projects.
Length	Represents the calculated centerline distance on a project based on the primary direction of each route.
Payment Projects	A transportation improvement project administered by a partnering agency. The funding represents MoDOT's state and federal resources allocated to the project. Projects are noted with a "PAYMENT" watermark.
SB262	The 2021 senate bill increases Missouri's fuel tax by 2.5 cents annually each year for five years from 17 cents to 29.5 cents in 2025, the first Missouri state fuel tax increase passed in 25 years.
Est. Total Cost	Represents the planning estimates of the total costs of the project. These include: preliminary engineering, right- of-way, utilities, construction and construction engineering.

ABOUT THIS PROGRAM

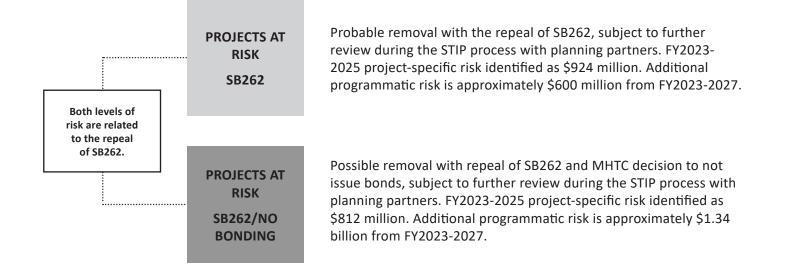
The annual Statewide Transportation Improvement Program (STIP), provides information regarding the different levels of available state and federal road and bridge funds. The 2021 passage of state Senate Bill 262 increasing the Missouri state fuel tax for the first time in 25 years as well as the increase in federal funds from the November 2021 Bipartisan Infrastructure Law (BIL) are shown in the list of projects on the following pages. Different levels of funding associated with SB 262, BIL and the potential debt issued by the Missouri Highways and Transportation Commission may affect this project list.



ABOUT THIS PROGRAM

This Road and Bridge program of the STIP is not fully programmed as per our annual common practice. The last two years are programmed at 50% to accommodate any unforeseen changes.

Some projects on the page are grayed out. The gray colors represent the following:



PROJECT AND PROGRAMMATIC RISK OF SB262 REPEAL											
	IDENTIFIED PROJECT RISK (IN MILLIONS)	ADDITIONAL PROGRAM RISK (IN MILLIONS)	TOTAL (IN MILLIONS)								
SB262	\$924	\$600	\$1,524								
2B262/NO BONDING	\$812	\$1,340	\$2,152								
TOTAL	\$1,736	\$1,940	\$3,676								

 County	<u>Route</u>	<u>Job</u> <u>Number</u>	Description	<u>Length</u>	Lane Miles	<u>Number of</u> <u>Bridges</u>	<u>Est Total</u> <u>Cost</u> (\$1000)
ANDREW	RT B E	NW0008	Bridge rehabilitation in Atchison, Andrew, Buchanan and Holt Counties. Project involves bridges R0274, A1782, A2280, A2582, N0811 and A1906.	0.363	0.726	6	4,143
ATCHISON	MO 111 S	NW0006	Bridge replacement over Pike Creek Drainage Ditch 1.2 miles north of Rte. Z near Corning. Project involves bridge X0170.	0.011	0.011	1	686
ATCHISON	US 275 N	NW0055	Bridge replacement over the West Fork of High Creek and over High Creek near Rte. T. Project involves bridges J0221 and J0222.	0.22	0.44	2	2,844
ATCHISON	MO 46 E	NW0005	Bridge replacement over Little Tarkio Creek 0.4 mile west of Rte. MM near Fairfax. Project involves bridge T0103.	0.027	0.054	1	1,474
CALDWELL	RT D S	153414	Bridge replacement over Shoal Creek 3.5 miles north of Rte. HH and on Rte. E over Tom Creek 1.0 mile east of Rte. 13. Project involves bridge P0428 and N0318.	0.394	0.788	2	2,810
CLINTON	MO 33 N	NW0011	Pavement resurfacing from Rte. 36 to Rte. 116 near Plattsburg and from Rte. 116 in Lathrop to the Clay County line.	19.975	39.95	0	1,859
GENTRY	RT YY S	NW0007	Bridge replacement over Bear Creek 1.8 miles north of Rte. 169 near Gentry. Project involves bridge H0551.	0.116	0.232	1	1,701
HOLT	MO 111 N	NW0056	Bridge replacement over the Tarkio River near Craig. Project involves bridge T0104.	0.359	0.718	1	1,582
LINN	MO 5 N	NW0054	Pavement resurfacing from Rte. 36 to Rte. 6 north near Milan.	32.476	65.154	0	9,388
MERCER	RT E E	NW0059	Bridge rehabilitation over Little Medicine Creek 2 miles west of Rte. 139 near Harris. Project involves bridge A2636.	0.402	0.804	1	3,100
NODAWAY	US 71 S	NW0044	Pavement resurfacing from the Iowa State line to Rte. 148 north of Maryville.	21.545	43.09	0	6,146
NODAWAY	RT VV E	NW0046	Bridge replacement over Platte River 0.4 mile west of Rte. AH near conception Junction. Project involves bridge R0014.	0.207	0.414	1	2,867
PUTNAM	MO 5 S	NW0040	Pavement resurfacing and add rumblestripes from Rte. 136 east of Unionville to Rte. 6 north of Milan. \$770,000 Open Container funds.	20.667	41.334	0	10,049
LEWIS	RT C E	NE0027	Pavement improvement from Rte. 6 in Ewing to Rte. B in LaGrange.	14.38	28.76	0	1,485

County	<u>Route</u>	<u>Job</u> Number	Description	<u>Length</u>	Lane Miles	<u>Number of</u> <u>Bridges</u>	<u>Est Total</u> <u>Cost</u> (\$1000)
LINCOLN	US 61 S	NE0144	Safety and intersection improvements at Rte. B and Rte. E near Troy.	0.7	2.802	0	18,437
MACON	US 63 S	NE0137	Interchange improvement at Rte. 36 in Macon. Project involves bridge A2043.	0.258	1.29	1	2,002
MARION	MO 168 E	NE0065	Pavement improvement from 0.2 mile east of Rte. JJ to Rte. 61 at Hannibal.	6.68	13.36	0	2,433
MONTGOMERY	MO 19 S	NE0016	Pavement improvement and rumblestripes from 1.7 miles south of I-70 to 1.2 miles south of Rte. 94 near McKittrick.	13.406	26.931	0	4,119
РІКЕ	MO 161 S	253388	Pavement resurfacing from Rte. M to Rte. I-70 near Danville in Montgomery County.	23.25	46.5	0	2,998
SHELBY	MO 168 E	NE0063	Pavement improvement from Rte. 15 to Bus. 61 in Palmyra in Marion County.	31.272	62.544	0	11,520
CASS	IS 49 S	KU0028	Add lanes from 155th Street to North Cass Parkway in Belton.	4.646	20.725	0	71,142
CASS	MO 7 S	KU0007	Pavement resurfacing from 0.2 mile west of I-49 to 0.3 mile east of Rte. B in Creighton.	18.053	72.738	0	15,078
CASS	RT D S	KU0109	Bridge rehabilitation over Massey Creek, 0.9 mile south of 231st Street and 1.1 mile north of Rte. Y. Project involves bridge A2251.	0.048	0.096	1	1,345
CLAY	MO 1 N	453412	Pavement reconstruction, upgrade pedestrian facilities and upgrade signals from north of 72nd Street to north of NE 42nd Street.	3.77	18.517	0	21,084
CLAY	529S TO IS35	KU0025	Bridge rehabilitation over I-35, 0.2 mile south of Davidson Road and 0.5 mile west of Rte. 1. Project involves bridge A1763.	0	0.155	1	11,245
JACKSON	IS 70 E	KU0114	Bridge rehabilitation over Rte. 40, 0.1 mile west of Blue Ridge Boulevard and bridge rehabilitation over Sterling Avenue, 0.7 mile east of Pittman Road. Project involves twin bridges L0973 and L0972. Potential Design-Build.	0.509	3.359	4	20,506
JOHNSON	US 50 E	KR0136	Add J-turns from 0.7 mile east of Rte. 58 and 0.2 mile east of NW 121st Road.	3.239	12.956	0	9,101
JOHNSON	US 50 E	KR0137	Intersection improvements at Bus. 50.	0.64	2.56	0	1,685

<u>County</u>	<u>Route</u>	<u>Job</u> Number	Description	<u>Length</u>	Lane Miles	<u>Number of</u> <u>Bridges</u>	<u>Est Total</u> <u>Cost</u> (\$1000)
LAFAYETTE	MO 131 S	313075	Bridge replacement and interchange operational improvements from I-70 to 0.5 mile west of Rte. 131 on the south outer road of I-70 in Odessa. Project involves bridge A0057. \$1,111,000 Open Container funds.	0.558	0.677	1	25,149
PLATTE	MO 92 E	KU0057	Rebuild pavement from Marshall Street to Kentucky Avenue.	1.003	4.892	0	7,670
VARIOUS	Various	KU0004	ITS asset management and device replacements at various locations in the urban Kansas City District.	0	0	0	2,532
VARIOUS	Various	KU0026	Scout Intelligent Transportation System (ITS) asset management and device replacements at various locations in Cass and Jackson Counties in the urban Kansas City District.	0	0	0	945
VARIOUS	Various	KU0108	Scout Intelligent Transportation System (ITS) asset management and device replacements at various locations in Cass and Jackson Counties in the urban Kansas City District.	0	0	0	647
BOONE	US 63C S	553411	Modify interchange configuration at I-70 in Columbia. Potential Design-Build.	0.599	4.107	0	140,000
OSAGE	US 63 S	CD0108	Corridor improvements from Rte. 50 to County Road 611 south of Westphalia.	5.78	12.703	2	62,910
FRANKLIN	MO 47 S	SL0082	Safety and capacity improvements from Washington to St. Clair (Phase I). Potential Design-Build.	12.366	27.747	0	85,742
ST. CHARLES	US 61 S	SL0083	Safety and operational improvements from Lincoln County to I-64 (Phase I). Potential Design-Build.	6.044	25.121	0	46,131
ST. LOUIS	IS 270 E	SL0021	Bridge replacements and rehabilitations, pavement resurfacing, upgrade signals and drainage and add pedestrian facilities from Rte. 367 to Lilac Avenue and Dunn Road from Rte. 367 to Riverview Drive. Project involves bridges J0847, L0749, A0241 and J0493.	6.089	21.841	6	32,721
ST. LOUIS	IS 70 E	SL0058	Corridor improvements from the Missouri River to Rte. 67. Potential Design-Build. Project involves various bridges.	6.971	57.33	25	58,927
ST. LOUIS CITY	IS 64 E	SL0087	Bridge rehabilitation and reconfigure ramps from Kingshighway to Jefferson (Partial). Project involves bridge A3651.	2.547	18.426	1	18,820
BARRY	US 60 E	SR0021	Pavement resurfacing, add roundabout at County Road 1100 and add turn lanes at County Roads 1160, 1180, 1200, 1235, 1247, 1250, 2000 and 2210 from Rte. 37 in Monett to Rte. 14 in Marionville.	18.745	49.252	0	11,362
BARTON	RT V E	SR0096	Bridge replacement and curve straightening over Little Drywood Creek 4.4 miles west of I-49. Project involves bridge P0343.	0.702	1.404	1	2,881

 <u>County</u>	<u>Route</u>	<u>Job</u> Number	Description	<u>Length</u>	Lane Miles	<u>Number of</u> <u>Bridges</u>	<u>Est Total</u> <u>Cost</u> (\$1000)
BATES	MO 52 E	SR0081	Replace railroad underpass on Fort Scott Street in Butler.	0.095	0.19	0	14,581
CEDAR	MO 32 E	SR0059	Realign curves at Rte. CC, County Road 1350 and 2.3 miles west of Bolivar, bridge replacement over Barren Creek and add turn lanes at Rte. 245 and Rte. 123. Project involves bridge H0021.	1.555	3.11	1	6,191
CHRISTIAN	RT CC E	8S0736F	Add roundabout at Main Street in Nixa.	0.225	0.392	0	2,140
DADE	US 160 E	SR0104	Curve realignment from County Road 114 to Rte. 245.	0.573	1.146	0	2,044
GREENE	MO 266 E	SU0080	Add roundabout at Rte. AB and at Rte. B west of Springfield.	0.096	0.192	0	5,339
GREENE	RT MM S	853239	Add signals at ramps and reconfigure lanes at I-44.	0.125	0.25	0	1,253
GREENE	OR 60	7S3488	Add outer roads from Rte. 125 to County Road 243 in Rogersville.	1.13	0	0	2,533
JASPER	RT FF E	7S3059	Add railroad overpass on 32nd Street at Kansas City Southern Railway in Joplin.	0.4	2	0	11,263
JASPER	RT FF E	7S3059B	Relocate Davis Boulevard intersection and add signal on 32nd Street in Joplin.	0.4	2	0	2,570
STONE	MO 13 S	SR0094	Add roundabout at Rte. 160 near Reeds Spring.	0.088	0.217	0	3,376
VERNON	RT T S	7\$3535	Rebuild pavement from Rte. 54 to 0.6 mile south of Rte. 54 and pavement resurfacing from 0.6 mile south of Rte. 54 to Rte. FF.	8.16	16.32	0	4,571
WEBSTER	US 60 E	SR0112	Remove at-grade intersections and add access roads in Seymour.	2.55	10.506	0	34,775
BOLLINGER	MO 51 S	SE0113	Pavement resurfacing from Rte. 91 to Rte. 60.	36.019	72.038	0	6,333
BOLLINGER	RT N E	953716	Pavement preservation treatment and add rumblestripes from Rte. 51 to Rte. 25 in Delta.	17.4	34.8	0	3,601

County	<u>Route</u>	<u>Job</u> Number	Description	<u>Length</u>	Lane Miles	Number of Bridges	<u>Est Total</u> <u>Cost</u> (\$1000)
BUTLER	US 160 W	SE0060	Intersection improvements at Rte. C and Rte. V.	0.1	0.2	0	1,956
BUTLER	RT PP E	SE0066	Pavement resurfacing from roundabout to Bus. 60.	2.76	12.995	0	1,499
CAPE GIRARDEAU	MO 25 S	SE0072	Add roundabout at Rte. 74 and Rte. A.	0.2	0.4	0	1,120
CAPE GIRARDEAU	MO 25 S	SE0128	Pavement resurfacing from Rte. 61 to Rte. 77 and add turn lanes at Rte. Z and County Roads 325, 324 and 318.	11.18	23.443	0	3,610
CAPE GIRARDEAU	US 61 S	9P3122	Bridge replacement over I-55 and capacity improvements at Exit 93. Project involves bridge A0628.	0.08	0.16	1	10,238
DUNKLIN	RT J E	953403	Pavement resurfacing and add rumblestripes from Bus. 25 in Malden to Rte. 53.	11.503	23.006	1	3,408
IRON	MO 49 S	9P3796	Pavement preservation treatment from Rte. 21 to Rte. 34 and add rumblestripes from Rte. 143 to Rte. 34.	28.8	57.6	0	3,053
SCOTT	MO 91 S	9\$3525	Pavement resurfacing from Rte. P to Rte. 61 and Rte. 61 to Kelly Street in Morley.	10.174	19.233	0	3,674
SCOTT	RT Y E	SE0150	Intersection improvements at Rte. BB.	0.5	1	0	1,299
ST. FRANCOIS	US 67 N	SE0099	Installation of Closed Circuit TV along Rtes. 32, 67 and 72.	0.158	17.997	0	1,132
ST. FRANCOIS	US 67 S	SE0068	Interchange improvements and bridge replacement at Rte. 32 in Leadington. Project involves bridge A0144.	0.4	1.615	1	16,039
ST. FRANCOIS	RT B S	SE0152	Add rumblestripes from Rte. 32 to Rte. 221.	7.253	14.506	0	1,544
ST. FRANCOIS	RT OO S	953490	Pavement and bridge resurfacing and add rumblestripes from 0.1 mile south of Rte. 32 in Farmington to Rte. 72 in Fredericktown. Project involves bridges H0488, J0081, J0080, H0500, J0079 and H0501.	16.76	33.52	6	6,918
STE. GENEVIEVE	MO 32 E	SE0121	Installation of Closed Circuit TV including Rtes. 60, 61, 51, 67, 72 and I-55.	1.606	7.383	0	1,080

<u>County</u>	<u>Route</u>	<u>Job</u> <u>Number</u>	Description	<u>Length</u>	Lane Miles	Number of Bridges	<u>Est Total</u> <u>Cost</u> (\$1000)
STE. GENEVIEVE	RT Z E	SE0100	Add rumblestripes from Rte. N to Rte. 61.	4.32	8.64	0	960
STODDARD	MO 114 E	SE0087	Pavement resurfacing from Rte. 25 to Rte. 60.	14.904	29.808	0	3,826
TEXAS	US 60 E	SE0096	Upgrading dynamic message signs at various locations including I-55 and I-57.	1.4	4.8	0	1,082
WRIGHT	US 60 W	SE0024	Pavement resurfacing from Rte. 95 to Webster County line.	23.619	47.238	0	7,836
WRIGHT	MO 95 S	SE0145	Add center turn lane from Red Springs Road to Bus. 60.	1.623	3.49	0	14,050
		Number of Projects		Length	Lane Miles	Number of Bridges	Est. Total Cost (\$1000)
		75		485.17	1,180.70	69	924,160

<u>County</u>	Route	<u>Job</u> <u>Number</u>	Description	<u>Length</u>	Lane Miles	<u>Number of</u> <u>Bridges</u>	<u>Est Total</u> <u>Cost</u> (\$1000)
ANDREW	BU 71 N	NW0012	Pavement resurfacing from Rte. 71 to Price Street in Savannah and in the southbound lane from Price Street to Swenson Street and in the northbound lane from Price Street to I-29.	3.703	19.571	0	2,852
ATCHISON	MO 46 E	NW0041	Pavement resurfacing from Rte. 59 near Fairfax to Rte. 113 near Burlington Junction.	16.219	32.438	0	1,745
BUCHANAN	N US 169 S	NW0016	Pavement resurfacing from Rte. FF to Clay County and Rte. U from west of Stockyards Expressway to end of state maintenance.	29.954	60.074	0	5,852
BUCHANAN	N IS 29 N	NW0051	Pavement resurfacing from Pigeon Creek to the Platte County line near Faucett.	8.608	34.703	0	5,791
BUCHANAN	N US 36 E	NW0063	Pavement resurfacing on eastbound lane from east of Rte. AC to east of Rte. 31 north near St. Joseph.	10.99	44.292	0	3,166
CARROLL	MO 10 E	NW0015	Pavement preservation treatment from Ray County line to Rte. 65 and on Rte. 136 (Nodaway County) from 0.8 miles east of Rte. 169 to west of Rte. C in Albany.	21.518	43.036	0	699
CARROLL	US 65 S	NW0024	Pavement resurfacing from Rte. 24 in Carrollton to the bridge over the Missouri River near Waverly.	10.081	20.681	0	2,773
DAVIESS	MO 190 E	NW0031	Bridge replacement over Clear Creek 0.3 miles from Rte. V near Lock Springs. Project involves bridge S0442.	0.028	0.056	1	1,340
GENTRY	RT B N	NW0009	Bridge rehabilitation in Daviess, Gentry, Harrison and Worth Counties. Project involves bridges A1589, A1874, A07448, A2291 and A1048.	0.745	1.49	5	5,590
HARRISON	RT N E	NW0058	Bridge rehabilitation over East Fork Big Creek 1.6 miles east of I-35. Project involves bridge A2402.	0.469	0.938	1	1,532
LIVINGSTO	N US 65 S	NW0022	Pavement resurfacing from 1.3 miles north of Rte. 190 to Rte. 36 in Chillicothe.	4.447	22.075	0	1,951
SULLIVAN	MO 6 E	NW0023	Pavement resurfacing from Rte. 129 in Green City to west city limits of Green Castle.	3.58	7.16	0	720
LINCOLN	MO 47 S	2P3304	Pavement resurfacing from Rte. A in Hawk Point to 0.2 mile north of I-70 in Warrenton.	10.523	21.046	0	2,635
LINCOLN	MO 47 S	NE0003	Pavement, safety and shoulder improvements from 0.3 mile west of Rtes. H and J in Troy to Rtes. A and D in Hawk Point.	6.691	13.382	0	20,594

County	<u>Route</u>	<u>Job</u> Number	Description	<u>Length</u>	Lane Miles	<u>Number of</u> <u>Bridges</u>	<u>Est Total</u> <u>Cost</u> (\$1000)
LINCOLN	US 61 S	NE0004	Corridor and safety improvement from 0.2 mile north of Rtes. V and K to 0.2 mile south of Creech Lane.	2.895	8.778	0	22,575
SCHUYLER	RT N S	NE0097	Pavement improvement from Iowa State line to Rte. 136 in Downing.	7.981	15.962	0	870
SCOTLAND	RT MM S	NE0098	Pavement improvement from Rte. 136 in Memphis to Rte. M.	5.238	10.476	0	571
JACKSON	IS 70 E	4I1486D	Bridge replacement, removal and rebuild pavement from Paseo to I-435. Potential Design-Build. Project includes various bridges in Jackson County. \$576,000 Open Container funds.	4.489	5.178	28	169,501
JOHNSON	US 50 E	KR0101	Bridge rehabilitation over Blackwater Creek and bridge replacement over Butchers Branch, 0.4 mile east of County Road 671 and 1.4 mile west of County Road NW 601. Project involves bridges A1175 and A1176.	0.739	2.97	2	5,530
LAFAYETTE	MO 13 N	KR0141	Pavement resurfacing, guardrail upgrades and replace existing rumblestripes from Burns School Road to Rte. 20.	5.27	10.54	0	2,369
LAFAYETTE	US 24 E	KR0105	Bridge rehabilitation over Tabo Creek, 1.1 miles east of Northrup Road and 0.4 mile west of Garr Road. Project involves bridge A2850.	0.684	1.368	1	2,131
FRANKLIN	MO 100 E	SL0036	Pavement resurfacing, pavement repairs and upgrade guardrail from Rte. AT to 0.7 mile east of Rte. OO.	8.615	18.606	0	2,532
JEFFERSON	IS 55 S	SL0020	Add lanes and bridge rehabilitations from 1.5 miles north of Rte. Z to 1 mile south of Rte. 67. Operations and safety improvements on Rte. 67 between I-55 and Buck Creek Road. Potential Design-Build. Project potentially involves various bridges.	12.588	53.535	25	130,140
ST. CHARLES	IS 64 E	613033	Capacity improvements from I-70 to Rte. K. Potential Design-Build. Project involves bridges A1456 and A6754.	9.992	43.297	2	43,968
ST. CHARLES	IS 64 E	SL0057	Interchange improvements at I-64 and I-70 interchange (Phase 1). Potential Design-Build.	6.571	33.506	6	92,939
ST. LOUIS	MO 141 S	SL0078	Pavement resurfacing from 0.1 mile north of St. Luke's Hospital Road to I-64.	0.941	6.257	0	450
ST. LOUIS	MO 364 E	SL0030	Bridge rehabilitation at Page Avenue over I-270. Project involves bridge A1243.	0.88	6.9	2	4,441
ST. LOUIS CITY	T WEBER RE	653442	Bridge replacements and ramp realignment on Weber Road, Loughborough Avenue over I-55, northbound I-55 exit and on ramp at Loughborough Avenue. Project involves bridges A0918 and A1077.	0.132	0.557	3	11,326

_	<u>County</u>	<u>Route</u>	<u>Job</u> <u>Number</u>	Description	<u>Length</u>	Lane Miles	<u>Number of</u> <u>Bridges</u>	<u>Est Total</u> <u>Cost</u> (\$1000)
	BENTON	MO 7 S	SR0110	Add roundabout at Cold Spring Avenue, add pedestrian signal at Main Street in Warsaw and add safety signage at various locations from 0.3 mile west of Rte. C to Rte. 65 in Warsaw.	20.905	41.949	0	1,795
	CHRISTIAN	US 65 S	8P0605I	Add lanes from Rte. CC to Rte. 14 in Ozark.	3.271	13.207	0	12,878
	CHRISTIAN	US 65 S	8P0605J	Add lanes from Rte. 14 to Rte. F and bridge rehabilitation over the Finley River in Ozark. Project involves bridges A0646 and A3110.	1.439	6.067	2	10,291
	CHRISTIAN	US 65 S	SR0105	Add climbing lanes, guard cable and safety signage at various locations and add northbound right turn lane at Saddlebrooke Drive from 0.4 mile north of Rte. EE in Christian County to 0.8 mile north of Rte. 76 in Taney County.	16.18	65.405	0	8,167
	CHRISTIAN	RT EE E	SR0061	Safety improvements at various locations from Rte. 160 in Highlandville to Rte. 65 and add roundabout at Rte. 160.	3.713	7.551	0	8,532
	DALLAS	US 65 S	SR0089	Add roundabouts at Rte. 73 and at Truman Road in Buffalo and add passing lane from Rte. D to Rte. 64 in Urbana.	6.41	13.005	0	3,297
	GREENE	MO 125 S	853238	Intersection improvements at various locations from 0.2 mile north of Evergreen Street to 0.1 mile west of Washington Avenue in Strafford.	1.098	3.347	0	5,055
	GREENE	MO 13 S	SU0079	Interchange improvements at I-44 in Springfield.	0.203	0.667	0	30,053
	GREENE	IS 44 E	SU0076	Add lanes and replace bridges from Rte. 13 (Kansas Expressway) to Rte. H (Glenstone Avenue) in Springfield. Project involves bridges A0444, A0445, A0446 and A0447.	2.648	11.281	4	27,859
	GREENE	LP 44 E	8P3144	Safety improvements on Chestnut Expressway from I-44 to Rte. 65 in Springfield.	9.213	45.363	0	1,779
	GREENE	US 60 E	8P0683G	Capital improvements from Rte. 65 to Rtes. NN and J.	1.433	6.173	0	19,904
	GREENE	US 60 E	SU0078	Capital improvement from west of County Road 103 to Rte. 360 (James River Freeway) in Republic.	1.058	4.76	0	6,628
	JASPER	MO 43 S	SR0008	Bridge replacements on Main Street over Kansas City Southern railroad and Turkey Creek and add sidewalk from F Street to Murphy Boulevard in Joplin. Project involves bridges K0415 and J0339.	0.221	1.058	2	9,335
	JASPER	IS 44 E	SR0102	Roadway improvements at the I-49 and Rte. 59 interchange in Fidelity.	4.08	16.541	0	28,846

<u>County</u>	<u>Route</u>	<u>Job</u> <u>Number</u>	Description	<u>Length</u>	Lane Miles	<u>Number of</u> <u>Bridges</u>	<u>Est Total</u> <u>Cost</u> (\$1000)
JASPER	MO 96 E	SR0060	Pavement and operational improvements on Central Avenue from I-49 to Rte. 571 (Garrison Street) in Carthage.	1.12	5.195	0	8,464
TANEY	US 65 S	SR0091	Intersection improvements at Rte. 265.	0.401	2.118	0	3,354
WEBSTER	IS 44 E	713010	Pavement resurfacing from 2.8 miles east of Rte. 125 in Strafford to 2 miles west of Rtes. J and Y in Conway, realign curve 3.5 miles east of Rte. 125 in Strafford and extend exit ramps at Rte. B, Rte. 38, Sampson Road and Conway Rest Area.	20.228	80.954	0	17,392
BOLLINGER	MO 34 E	SE0067	Intersection improvements at the north intersection of Rte. 51 in Marble Hill.	0.2	0.4	0	1,404
BOLLINGER	RT FF E	SE0098	Pavement resurfacing from Rte. H to Rte. 51 and on Spur N from Rte. N to end of state maintenance.	7.318	14.636	0	725
BUTLER	MO 53 S	SE0061	Add turn lane from Rte. 142 to Rte. UU.	2.043	4.086	0	7,060
BUTLER	US 67 S	SE0140	Bridge replacements over Harviell Drainage Ditch, Hart Drainage Ditch and Neelyville Drainage Ditch. Project involves bridges F0665, K0982 and K0983.	0.6	1.2	3	4,044
BUTLER	W OR 67 S	SE0092	Pavement resurfacing from Rte. 67 to end of state maintenance.	1.409	2.818	0	300
BUTLER	RT M W	SE0090	Pavement resurfacing from Rte. 67 to end of state maintenance.	8.182	16.812	0	946
CAPE GIRARDEAU	MO 25 S	SE0117	Pavement resurfacing from Rte. 77 to Rte. 91.	15.638	31.276	0	4,033
CAPE GIRARDEAU	US 61 S	SE0071	Add intersection turn lanes and upgrade signals at Donna Drive.	0.2	1	0	1,790
CARTER	RT D S	SE0149	Add rumblestripes from County Road 123 to Bus. 60.	2.062	4.124	0	769
DUNKLIN	BU 25 S	SE0144	Add center turn lane from Rte. 25 to Broadwater Road.	1.405	2.863	0	1,633
IRON	MO 32 E	SE0148	Pavement preservation treatment, add shoulders, curve widening and curve relocation from Rte. KK to Rte. Z.	8.22	16.44	0	4,852

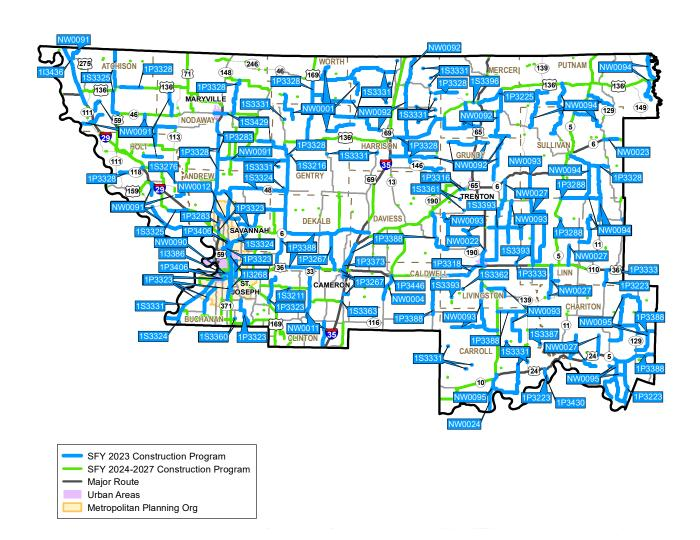
County	<u>Route</u>	<u>Job</u> <u>Number</u>	Description	<u>Length</u>	Lane Miles	<u>Number of</u> <u>Bridges</u>	<u>Est Total</u> <u>Cost</u> (\$1000)
MADISON	MO 72 E	SE0043	Pavement resurfacing from Rte. 67 to Rte. OO.	2.155	4.282	0	651
MADISON	MO 72 W	SE0085	Bridge replacement over Turkey Creek. Project involves bridge G0328.	0.2	0.4	1	2,559
MISSISSIPPI	IS 57 N	913730	Pavement resurfacing in the northbound lane from east of Rte. B to west of Rte. 105 and from Rte. 105 to Rte. 60 and on I-55 in the southbound lane from 0.6 mile north of Rte. O to the Arkansas State line.	1.728	5.475	0	8,812
NEW MADRID	RT W E	SE0124	Pavement resurfacing from Rte. Z to Rte. 61.	8.229	16.458	0	827
OREGON	US 160 E	SE0021	Pavement resurfacing from Rte. FF to Rte. 21 and add rumblestripes from Rte. C to Rte. 21.	28.747	57.52	1	4,795
PEMISCOT	RT C S	SE0084	Pavement resurfacing from Rte. 412 to Rte.164.	10.976	21.952	0	2,345
RIPLEY	MO 142 E	SE0031	Bridge replacement over Harris Creek. Project involves bridge S0814.	0.038	0.076	1	790
SCOTT	RT H S	SE0123	Pavement resurfacing from Rte. U to Rte. 62.	8.09	16.18	0	1,361
SCOTT	RT N N	SE0143	Intersection improvements at Rte. K.	0.1	0.2	0	462
ST. FRANCOIS	RT D S	SE0050	Rebuild pavement and add turn lanes from Rte. EE to Rte. 32.	0.52	1.04	0	2,844
ST. FRANCOIS	RT K E	SE0154	Intersection improvements at North Wood Drive.	0.135	0.299	0	2,037
STE. GENEVIEVE	MO 32 E	953854	Drainage improvements 0.25 mile east of Rte. 61 and at Siebert Rd.	0.8	2	0	3,476
STE. GENEVIEVE	US 61 S	9P3855	Intersection improvements at Rte. Y.	0.8	1.6	0	806
STODDARD	RT BB N	SE0122	Pavement resurfacing from Rte. C to Rte. M.	10.771	21.542	0	882

		72		421.01	1,132.70	90	811,563
		Number of Projects		Length	Lane Miles	Number of Bridges	Est. Total Cost (\$1000)
WRIGHT	RT PP S	SE0005	Pavement resurfacing from Rte. C to end of state maintenance.	2.427	4.854	0	226
TEXAS	RT VV E	SE0007	Pavement resurfacing from Rte. 137 to end of state maintenance in Dent County.	9.826	19.652	0	922
<u>County</u>	<u>Route</u>	<u>Job</u> Number	Description	<u>Length</u>	Lane Miles	Number of Bridges	<u>Est Total</u> <u>Cost</u> (\$1000)

		Number of Projects	Length	Lane Miles	Number of Bridges	Total Est. Cost (\$1,000)
Northwest	SB262	13	96.76	193.72	16	48,649
	SB262/No Bonding	12	110.34	286.51	7	34,011
-	Total Projects	130	2,142.67	5,216.64	226	639,793
Northeast	SB262	7	89.95	182.19	1	42,994
	SB262/No Bonding	5	33.33	69.64	0	47,245
	Total Projects	174	1,634.80	3,904.18	101	517,821
Kansas City	SB262	13	32.47	136.68	7	188,129
	SB262/No Bonding	4	11.18	20.06	31	179,531
	Total Projects	248	747.86	2,304.83	152	1,331,221
Central	SB262	2	6.38	16.81	2	202,910
District	Total Projects	250	4,108.01	12,923.81	168	880,748
St. Louis	SB262	5	34.02	150.47	32	242,341
	SB262/No Bonding	7	39.72	162.66	38	285,796
	Total Projects	288	1,095.09	4,804.10	456	2,470,145
Southwest	SB262	14	34.84	86.98	2	104,879
	SB262/No Bonding	17	93.62	324.64	8	203,629
	Total Projects	309	1,760.26	5,374.11	152	1,152,361
Southeast	SB262	21	190.76	413.87	9	94,258
	SB262/No Bonding	27	132.82	269.19	6	61,351
	Total Projects	402	4,101.49	12,024.25	188	1,102,697
Statewide		2				150
	TOTAL Probable removal with the repeal of SB262	75	485.17	1,180.70	69	924,160
	TOTAL Possible removal with the repeal of SB262 and MHTC decision to not issue bonds	72	421.01	1,132.70	90	811,563
	Total Projects	1,803	15,605.18	46,665.82	1,443	8,094,936

NORTHWEST DISTRICT

Contact Information





MoDOT Northwest District Office

3602 N. Belt HWY Saint Joseph, MO 64506

(816) 387-2350

District Engineer: Marty Liles

Northwest District

<u>County</u>	<u>Route</u>	<u>Job</u> <u>Number</u>	Description	<u>Length</u>	<u>Lane</u> <u>Miles</u>	<u>Number of</u> <u>Bridges</u>	<u>Est Total</u> <u>Cost</u> (\$1000)
ASSET MA	ANAGEI	MENT					
ANDREW	IS 29	113268	Pavement resurfacing from Bus. 71 to 1.5 miles south of Rte. O near St. Joseph.	14.05	58.56	0	9,578
ANDREW	US 59	1P3323	Pavement preservation treatment including Rte. 71, LP 29, Rte. E and Rte. C in Andrew County; Rte. 752, LP 29, Rte. 6, Rte. AC, Rte. A, Rte. MM, Rte. JJ in Buchanan County; and Rte. VV in Clinton County.	69.36	160.63	0	2,581
ANDREW	BU 71	NW0012	Pavement resurfacing from Rte. 71 to Price Street in Savannah and in the southbound lane from Price Street to Swenson Street and in the northbound lane from Price Street to I-29.	3.70	19.57	0	2,852
ATCHISON	US 136	1P3328	Pavement preservation treatment on routes in Andrew, Atchison, DeKalb, Gentry, Harrison, Holt, Mercer, Nodaway, Sullivan and Worth Counties. Includes routes 71, 136, 169, 118, 146, 136, 46, EE, C and N.	138.71	290.83	0	5,133
ATCHISON	IS 29	113436	Pavement preservation treatment from the Iowa State line to Rte. 111 near Rock Port.	16.27	66.69	0	1,394
BUCHANAN	IS 229	113386	Bridge rehabilitation over 6th Street and Atchison Street 0.5 mile south of Rte. 36 in St. Joseph. Project involves bridge A3032.	0.32	1.28	1	5,552
BUCHANAN	LP 29	NW0090	Urgent project to replace culvert and ditch grading due to local drainage concern near South 30th Street in St. Joseph.	0.05	0.10	0	240
BUCHANAN	MO 752	1P3406	Pavement resurfacing from Sherman Ave. to 22nd Street on Loop 29 from 22nd Street to Rte. 169 (Belt Highway) in St. Joseph and on Rte. 59 from Country Club Road to I-29 in Country Club Village.	5.31	17.68	0	1,622
BUCHANAN	RT KK	1\$3331	Bridge rehabilitation on various bridges in Buchanan, Carroll, Gentry and Harrison Counties. Safe and Sound bridges.	0.77	1.54	33	1,612
BUCHANAN	RT Y	1\$3360	Bridge replacement over Bee Creek 0.7 mile south of Rte. 116 and 0.4 mile north of Rte. 116 near Dearborn. Project involves bridges Y0010 and W0444.	0.04	0.07	2	1,486

Northwest District

<u>County</u>	<u>Route</u>	<u>Job</u> Number	Description	<u>Length</u>	<u>Lane</u> <u>Miles</u>	<u>Number of</u> <u>Bridges</u>	<u>Est Total</u> <u>Cost</u> (\$1000)
ASSET MA	NAGE	MENT					
CALDWELL	MO 13	1P3446	Bridge rehabilitation over Rte. 36 in Hamilton. Project involves bridge A0010.	0.07	0.15	1	2,184
CALDWELL	MO 13	NW0004	Pavement resurfacing from south city limits of Hamilton to north of Rte. HH in Kingston.	6.45	12.90	0	5,550
CARROLL	MO 41	1P3430	Bridge rehabilitation over the Missouri River near Miami. Project involves bridge K0999.	0.38	0.75	1	2,494
CARROLL	US 65	NW0024	Pavement resurfacing from Rte. 24 in Carrollton to the bridge over the Missouri River near Waverly.	10.08	20.68	0	2,773
CARROLL	/₽R	NW0095	Pavement resurfacing including Rte. MM in Carroll County and Rtes. 129, HH, O, WW, KK, VV and DD in Chariton County.	84.42	168.85	0	9,939
CARROLL	RT M	1S3387	Bridge rehabilitation over the Grand River near Bosworth. Project involves bridge A2867.	0.31	0.61	1	3,177
CARROLL	RTYR	NW0093	Pavement resurfacing including Rtes. Z and C in Carroll County, Rtes. BB, Y, JJ, KK, K and U in Livingston County, Rtes. K and U in Grundy County and Rte. 139 in Linn and Sullivan Counties.	106.74	213.49	0	11,700
CHARITON	MO 5	1P3223	Pavement resurfacing from Rte. 24 to Saline County line and in Linn County from Rte. 36 to Chariton County line. Project also includes Rte. 41 in Carroll County from Rte. 24 to the Saline County line.	20.95	41.90	0	2,402
CLINTON	MO 33	NW0011	Pavement resurfacing from Rte. 36 to Rte. 116 near Plattsburg and from Rte. 116 in Lathrop to the Clay County line.	19.98	39.95	0	1,859
CLINTON	LP 35	1P3267	Pavement resurfacing on Bus. 36 (Dekalb County), Rte. C (DeKalb County), Rte. 69 (Clinton County), Rte. 121 and LP 35 (Clinton County).	15.68	33.95	0	2,168

Northwest District

<u>County</u>	<u>Route</u>	<u>Job</u> <u>Number</u>	Description	<u>Length</u>	<u>Lane</u> <u>Miles</u>	<u>Number of</u> <u>Bridges</u>	<u>Est Total</u> <u>Cost</u> (\$1000)
ASSET M	ANAGE	MENT					
CLINTON	RT H	153363	Bridge replacement over I-35 6.5 miles south of Cameron. Project involves bridge R0228.	0.04	0.08	1	2,202
CLINTON	RT NN	153211	Bridge replacement over Castile Creek 0.9 mile east of Rte. K near Stewartsville. Project involves bridge T0045.	0.03	0.05	1	1,430
DEKALB	US 169	1\$3324	Pavement resurfacing on Rte. 169 (DeKalb, Andrew and Buchanan County), Rte. 48 (Andrew and Gentry County), Rte. 59 (Buchanan County), Rte. 45 (Buchanan County) and Rte. E (Andrew County).	50.05	100.42	0	7,544
DEKALB	US 36	1P3388	Pavement preservation treatment including routes in Chariton, Caldwell, Carroll and Daviess Counties. Includes routes 36 (eastbound lanes), 24, 6, 69, 31, 190, A, J, and W.	107.17	214.49	0	2,708
DEKALB	US 69	1P3373	Add intersection turn lanes at intersection with Rte. EE north of Cameron.	0.10	0.20	0	994
GENTRY	RT E	153216	Bridge replacement over Walnut Fork 1.1 miles east of Rte. 169 near Stanberry. Project involves bridge T0195.	0.02	0.05	1	1,033
GENTRY	RT FF	NW0001	Pavement resurfacing in Gentry, Harrison and Worth Counties. Includes Rtes. FF, U and J in Gentry and Worth County, Rte. NN in Harrison County, and Rte. Y in Worth County. \$2,460,000 District Operation funds.	33.54	67.08	0	2,649
GRUNDY	MO 6	1P3316	Add intersection turn lanes at Rte. 146 and at 30th Avenue, 1.4 miles and 0.3 mile west of the Thompson River near Trenton. \$493,000 Open Container funds.	0.36	0.72	0	2,686
GRUNDY	RT W	1\$3361	Bridge replacement over Hickory Creek 0.7 mile north of Rte. F and Wolf Creek 1.3 miles north of Rte. WW near Trenton. Project involves bridges P0202 and S0657.	0.04	0.08	2	2,390
HOLT	US 59	1\$3325	Pavement resurfacing and add rumble stripes from east of Rte. B to I-29 in Holt County; pavement resurfacing from Iowa State line to Rte. 136 in Tarkio; from Rte. 136 east of Tarkio to Rte. 46 in Atchison County. \$759,000 Open Container funds.	22.12	44.25	0	2,849

Northwest District

<u>County</u>	<u>Route</u>	<u>Job</u> <u>Number</u>	Description	<u>Length</u>	<u>Lane</u> <u>Miles</u>	<u>Number of</u> <u>Bridges</u>	<u>Est Total</u> <u>Cost</u> (\$1000)
ASSET MA	NAGEI	MENT					[31000]
HOLT	RT B	1\$3276	Bridge replacement over Hickory Creek 4.2 miles south of Rte. 113 near Mound City. Project involves bridge K0841.	0.02	0.03	1	1,667
Gerv	/₽R	NW0091	Pavement resurfacing including Rtes. T, DD, BB and HH in Holt County, Rtes. EE, CC, Z, and KK in Atchison County, Rte. PP in Nodaway County and Rte. M in Gentry and Nodaway Counties.	76.39	152.79	0	8,005
LINN	US 36	1P3333	Curve safety improvements in the eastbound and westbound lanes 0.5 mile east of Rte. 5 near Marceline and in the westbound lane 0.1 mile east of Rte. B near Wheeling in Livingston County.	0.29	1.19	0	143
LINN	MO 5	1P3288	Upgrade pedestrian facilities to comply with the ADA Transition Plan along Rte. O in Purdin and along Rte. MM in Browning. \$423,000 Statewide Transportation Alternatives funds.	1.12	2.24	0	1,052
LINN	RT Y	NW0027	Pavement resurfacing on Rte. Y, Rte. FF, Rte. DD, Rte. 130 and Rte. Y (Linn County), Rte. YY, Rte. Y, Rte. FF and Rte. MM (Chariton County), Rte. V (Livingston County) and Rte. V (Grundy County).	77.63	155.26	0	6,700
LIVINGSTON	US 36	1P3318	Pavement resurfacing in westbound lanes from bridge over Coon Creek (Livingston County) to Catawaba Road (Caldwell County) near Chillicothe. Project includes pavement under Rte. 65 overpass and RR bridge in Chillicothe.	11.65	23.64	0	4,431
LIVINGSTON	US 65	NW0022	Pavement resurfacing from 1.3 miles north of Rte. 190 to Rte. 36 in Chillicothe.	4.45	22.08	0	1,951
LIVINGSTON	RT B	153393	Upgrade pedestrian facilities to comply with the ADA Transition Plan on Rte. B in Wheeling Rte K in Chula and Rtes. D and DD in Ludlow.	0.89	1.79	0	1,954
LIVINGSTON	RT C	153362	Bridge replacement over Shoal Creek drainage ditch 4.2 miles south of Utica. Project involves bridge S0639.	0.04	0.04	1	2,318
MERCER	US 136	1P3225	Pavement resurfacing and add rumblestripes from Rte. 65 in Princeton to Rte. C. \$505,000 Open Container funds.	7.40	14.80	0	1,528

Northwest District

<u>County</u>	<u>Route</u>	<u>Job</u> <u>Number</u>	Description	<u>Length</u>	<u>Lane</u> <u>Miles</u>	<u>Number of</u> <u>Bridges</u>	<u>Est Total</u> <u>Cost</u> (\$1000)
ASSET MA	NAGEN	VENT					
MERCER	US 136	1S3396	Section 14 streambank protection at bridge over Weldon Fork. Corps of Engineers to design and administer project. Cost shown represents MoDOT's share. Payment to Corps for design work. Project involves bridge A3767.	0.11	0.22	1	254
NODAWAY	MO 46	1\$3429	Pavement resurfacing from Icon Road to east of 102 River in Maryville and from Rte. J to Rte. 169 in Stanberry.	11.65	25.23	0	3,870
NODAWAY	US 71	1P3283	Pavement resurfacing in Andrew County in southbound lanes from south of Rte. B to north of Rte. 48 and on various sections of northbound lane in Andrew and Nodaway Counties from north of Rte. 59 south of Rte. V in Maryville.	5.16	44.91	0	6,150
	/ER	NW0094	Pavement resurfacing including Rtes. FF, N, KK, EE and BB in Putnam County, Rtes. BB, M, V, O and U in Sullivan County and Rtes. V and CC in Linn County.	111.90	223.81	0	13,112
SULLIVAN	MO 6	NW0023	Pavement resurfacing from Rte. 129 in Green City to west city limits of Green Castle.	3.58	7.16	0	720
VARIOUS	Various	1P3244	Job Order Contracting for guardrail and guard cable repair on various major route locations in the Northwest District.	0.00	0.00	0	2,152
VARIOUS	Various	NW0025	Job Order Contracting for concrete pavement repair on various routes in the Northwest district.	0.00	0.00	0	2,150
WORTH	RTM	NW0092	Pavement resurfacing including Rtes. F, MM, T and M in Harrison County, Rtes. U, JJ, D, C and NN in Mercer County and Rtes. NN, B and C in Grundy County.	119.35	238.70	0	13,982
ASSET MANA	GEMENT	Projects	48		2,491.48	47	174,920

Northwest District

		<u>Job</u>			<u>Lane</u>	<u>Number of</u>	Est Total
<u>County</u>	<u>Route</u>	<u>Number</u>	Description	<u>Length</u>	<u>Miles</u>	<u>Bridges</u>	<u>Cost</u> (\$1000)
CAPITAL			Г				
			Roadway and bridge improvements around the proposed East Locust Creek Reservoir				
SULLIVAN	Various	1\$3392		0.00	0.00	0	22,887
			funds.				
CAPITAL IMI	PROVEME	NT Project	ts 1		0.00	0	22,887

Northwest District

<u>County</u>	<u>Route</u>	<u>Job</u> <u>Number</u>	Description	<u>Length</u>	<u>Lane</u> <u>Miles</u>	<u>Number of</u> <u>Bridges</u>	<u>Est Total</u> <u>Cost</u> (\$1000)
ASSET M	ANAGEN	VENT					
ANDREW	IS 29	113262	Bridge rehabilitation over Mill Creek 2.2 miles north of Rte. K near Amazonia. Project involves bridges A1290 in the northbound and southbound lanes.	0.05	0.18	2	2,568
ANDREW	MO 48	1S3413	Bridge rehabilitation on various bridges in Andrew, Buchanan, Caldwell, Carroll, Chariton, Clinton, Daviess, Gentry, Grundy, Harrison, Linn, Livingston, Mercer, Nodaway, Putnam and Sullivan Counties.	1.84	3.75	46	2,509
ANDREW	RT B	NW0008	Bridge rehabilitation in Atchison, Andrew, Buchanan and Holt Counties. Project involves bridges R0274, A1782, A2280, A2582, N0811 and A1906.	0.36	0.73	6	4,143
ANDREW	RT B	NW0047	Bridge rehabilitation over One Hundred and Two River 0.8 mile west of Bolckow. Project involves bridge A1251.	0.30	0.59	1	1,625
ANDREW	RT DD	1S3415	Bridge rehabilitation on various bridges in Andrew, Atchison, Daviess, DeKalb, Holt and Nodaway Counties.	1.82	3.64	47	1,940
ATCHISON	MO 111	NW0006	Bridge replacement over Pike Creek Drainage Ditch 1.2 miles north of Rte. Z near Corning. Project involves bridge X0170.	0.01	0.01	1	686
ATCHISON	US 136	1P3391	Bridge washing over the Missouri River at Brownsville, Nebraska. Project involves bridge L0098.	0.23	0.45	1	47
ATCHISON	US 136	NW0021	Pavement resurfacing from I-29 to the Tarkio River and from the Little Tarkio Creek Bridge to Rte. 71.	23.70	47.46	0	7,130
ATCHISON	US 275	NW0055	Bridge replacement over the West Fork of High Creek and over High Creek near Rte. T. Project involves bridges J0221 and J0222.	0.22	0.44	2	2,844
ATCHISON	IS 29	NW0060	Pavement resurfacing from Iowa State line to Rte. 111 near Rock Port.	16.26	66.67	0	11,658

Northwest District

<u>County</u>	<u>Route</u>	<u>Job</u> <u>Number</u>	Description	<u>Length</u>	<u>Lane</u> <u>Miles</u>	<u>Number of</u> <u>Bridges</u>	<u>Est Total</u> <u>Cost</u> (\$1000)
ASSET MA	ANAGEI	MENT					
ATCHISON	IS 29	1 3280	Bridge rehabilitation over Mill Creek 0.2 mile south of Rte. Z near Corning. Project involves bridge A2714.	0.03	0.12	1	2,228
ATCHISON	IS 29	NW0018	Job Order Contracting for pavement repair from the Iowa State line to Platte County line. Includes I-229 in Andrew and Buchanan Counties.	107.78	441.41	0	1,115
ATCHISON	MO 46	NW0005	Bridge replacement over Little Tarkio Creek 0.4 mile west of Rte. MM near Fairfax. Project involves bridge T0103.	0.03	0.05	1	1,474
ATCHISON	MO 46	NW0041	Pavement resurfacing from Rte. 59 near Fairfax to Rte. 113 near Burlington Junction.	16.22	32.44	0	1,745
ATCHISON	US 59	153326	Pavement resurfacing from Rte. 46 near Fairfax to 1.1 miles west of Rte. O near Oregon.	36.46	72.93	0	4,344
BUCHANAN	MO 116	NW0035	Pavement resurfacing from Rte. 59 near Rushville to Rte. 169.	29.60	59.20	0	2,792
BUCHANAN	US 169	NW0036	Pavement preservation treatments in Buchanan, DeKalb and Nodaway Counties. In Buchanan County Rtes. 36, 169 and 6; in DeKalb County Rte. 36 and in Nodaway County Rte. 136.	24.92	91.21	0	1,742
BUCHANAN	US 169	NW0016	Pavement resurfacing from Rte. FF to Clay County and Rte. U from west of Stockyards Expressway to end of state maintenance.	29.95	60.07	0	5,852
BUCHANAN	US 169	NW0045	Intersection improvements at Riverside Terrace 0.6 miles south of Rte. AC.	0.50	1.00	0	2,621
BUCHANAN	IS 229	NW0033	Pavement resurfacing from 22nd Street (Rte. 371) to I-29 in St. Joseph.	2.77	11.29	0	1,614

Northwest District

<u>County</u>	<u>Route</u>	<u>Job</u> <u>Number</u>	Description	<u>Length</u>	<u>Lane</u> <u>Miles</u>	<u>Number of</u> <u>Bridges</u>	<u>Est Total</u> <u>Cost</u> (\$1000)		
ASSET M	ASSET MANAGEMENT								
BUCHANAN	IS 29	NW0051	Pavement resurfacing from Pigeon Creek to the Platte County line near Faucett.	8.61	34.70	0	5,791		
BUCHANAN	US 36	NW0063	Pavement resurfacing on eastbound lane from east of Rte. AC to east of Rte. 31 north near St. Joseph.	10.99	44.29	0	3,166		
BUCHANAN	US 59	NW0002	Intersection improvements at Rte. 752 and Rte. U in St. Joseph. \$999,829 from DEMO ID MO249, \$950,000 from FY 2009 IMD and \$1,186,000 Open Container funds.	0.24	0.57	0	6,179		
BUCHANAN	RT AC	1S3030	Bridge rehabilitation over Rte. 36 in St. Joseph. Project involves bridge A2822.	0.05	0.13	1	2,010		
BUCHANAN	CST COOK RD	1 3330	Bridge rehabilitation over I-29 in St. Joseph. Project involves bridge A0700.	0.04	0.04	1	1,166		
BUCHANAN	RT DD	NW0048	Bridge rehabilitation over Bee Creek near Faucett. Project involves bridge A2581.	0.05	0.11	1	668		
BUCHANAN	CST GENE FIELD RD	1 3332	Bridge rehabilitation over I-29 in St. Joseph. Project involves bridge A0701.	0.04	0.08	1	1,433		
CALDWELL	US 36	NW0037	Pavement preservation treatment in Caldwell, Daviess, Grundy, and Linn Counties. Includes Rte. 36 in Linn County and Rte. 6 in Daviess and Grundy Counties.	41.51	141.87	0	2,561		
CALDWELL	RT D	1S3414	Bridge replacement over Shoal Creek 3.5 miles north of Rte. HH and on Rte. E over Tom Creek 1.0 mile east of Rte. 13. Project involves bridge P0428 and N0318.	0.39	0.79	2	2,810		
CARROLL	MO 10	NW0015	Pavement preservation treatment from Ray County line to Rte. 65 and on Rte. 136 (Nodaway County) from 0.8 miles east of Rte. 169 to west of Rte. C in Albany.	21.52	43.04	0	699		

Northwest District

<u>County</u>	<u>Route</u>	<u>Job</u> <u>Number</u>	Description	<u>Length</u>	<u>Lane</u> <u>Miles</u>	<u>Number of</u> <u>Bridges</u>	<u>Est Total</u> <u>Cost</u> (\$1000)
ASSET M	ASSET MANAGEMENT						
CARROLL	MO 139	NW0030	Upgrade pedestrian facilities to comply with the ADA Transition Plan in Carroll and Chariton Counties. Cities include Hale, Norborne, Bosworth, Keytesville, Sumner, Mendon and Rothville. \$1,695,000 Statewide Transportation Alternatives funds.	2.48	4.96	0	2,977
CARROLL	RT B	NW0010	Bridge rehabilitation in Carroll, Chariton and Livingston Counties. Project involves bridges R0470, N0826, N0727, N0857, A1889 and L0548.	0.95	1.89	6	3,758
CLINTON	US 69	NW0042	Pavement resurfacing from Rte. 116 near Lathrop to the Clay County line.	7.02	14.03	0	860
CLINTON	RT H	NW0029	Pavement resurfacing on Rte. CC, Rte. V and Rte. Z (Andrew County), Rte. CC, Rte. NN and Rte. Z (Buchanan County), Rte. J (Clay County), Rte. H, Rte. J, Rte. NN and Rte. O (Clinton County), Rte. D, Rte. F and Rte. V (DeKalb County) and Rte. D (Gentry County).	82.67	165.34	0	7,404
DAVIESS	MO 13	NW0089	Pavement resurfacing from Rte. 6 in Gallatin to Hamilton south city limits.	14.78	29.55	0	2,969
DAVIESS	MO 190	NW0031	Bridge replacement over Clear Creek 0.3 miles from Rte. V near Lock Springs. Project involves bridge S0442.	0.03	0.06	1	1,340
DAVIESS	IS 35	NW0032	Pavement resurfacing from Rte. C near Pattonsburg to Rte. 69.	9.41	38.21	0	9,684
DAVIESS	MO 6	NW0062	Pavement resurfacing west of Rte. V to the Grundy County line near Jamesport.	8.46	17.09	0	2,473
DEKALB	US 36	NW0003	Pavement preservation treatment in westbound lanes from 0.8 mile east of Rte. 31 to Reservoir Road and eastbound lanes from 2.0 miles west of Rte. C to the Caldwell County line near Cameron.	5.52	43.72	0	934
DEKALB	MO 6	NW0038	Pavement resurfacing from Rte. 31 to Rte. 69 near Altamont.	22.77	45.63	0	2,855

Northwest District

County	<u>Route</u>	<u>Job</u> <u>Number</u>	Description	<u>Length</u>	<u>Lane</u> <u>Miles</u>	<u>Number of</u> <u>Bridges</u>	<u>Est Total</u> <u>Cost</u> (\$1000)
ASSET MA	ASSET MANAGEMENT						
GENTRY	US 136	1P3235	Pavement resurfacing from Stanberry to 0.7 mile east of Rte. 169 and from 0.6 mile east of Rte. C in Albany to Rte. 13 near Bethany. Two disconnected sections.	24.74	49.54	0	5,241
GENTRY	RT B	NW0009	Bridge rehabilitation in Daviess, Gentry, Harrison and Worth Counties. Project involves bridges A1589, A1874, A07448, A2291 and A1048.	0.74	1.49	5	5,590
GENTRY	RT YY	NW0007	Bridge replacement over Bear Creek 1.8 miles north of Rte. 169 near Gentry. Project involves bridge H0551.	0.12	0.23	1	1,701
GRUNDY	MO 190	NW0053	Pavement resurfacing from Rte. 46 to Rte. 6 near Jamesport.	11.46	22.92	0	1,210
GRUNDY	RT E	NW0013	Bridge rehabilitation in Grundy and Linn Counties. Project involves bridges X0153, P0891 and A1802.	0.68	1.35	4	1,595
HARRISON	IS 35	NW0052	Pavement resurfacing from Iowa State line to Rte. N near Eagleville.	7.88	32.73	0	8,924
HARRISON	IS 35	1 3437	Pavement preservation treatment from Rte. N to Rte. 136 in Bethany.	14.04	57.39	0	710
HARRISON	IS 35	NW0017	Job Order Contracting for pavement repair from the Iowa State line to the Clay County line.	81.29	332.70	0	1,124
HARRISON	US 69	NW0057	Bridge replacement over Zadie Branch 1.0 mile west of I-35. Project involves bridge L0267.	0.16	0.33	1	439
HARRISON	RT N	NW0058	Bridge rehabilitation over East Fork Big Creek 1.6 miles east of I-35. Project involves bridge A2402.	0.47	0.94	1	1,532

Northwest District

<u>County</u>	<u>Route</u>	<u>Job</u> <u>Number</u>	Description	<u>Length</u>	<u>Lane</u> <u>Miles</u>	<u>Number of</u> <u>Bridges</u>	<u>Est Total</u> <u>Cost</u> (\$1000)		
ASSET MA	ASSET MANAGEMENT								
HOLT	MO 111	NW0056	Bridge replacement over the Tarkio River near Craig. Project involves bridge T0104.	0.36	0.72	1	1,582		
HOLT	US 159	1P3383	Payment to Nebraska DOT for bridge rehabilitation over the Missouri River, near Rulo Nebraska. Project involves bridge A7698.	0.46	0.92	1	353		
HOLT	US 159	1S3329	Pavement resurfacing from Little Tarkio Creek to I-29 near Mound City.	6.40	12.80	0	2,064		
HOLT	IS 29	NW0050	Pavement resurfacing from Rte. 118 to Rte. W near Mound City.	15.09	61.42	0	10,266		
HOLT	IS 29	NW0061	Pavement resurfacing from Rte. 59 to Rte. 118.	9.32	38.11	0	19,827		
HOLT	IS 29	1 3317	Pavement resurfacing from Rte. 59 north of Nodaway River to Bus. 71 north of St. Joseph.	14.03	57.94	0	8,242		
HOLT	US 59	NW0019	Repair slide 1.1 miles south of Rte. 111 near Oregon.	0.10	0.20	0	2,035		
LINN	MO 5	NW0054	Pavement resurfacing from Rte. 36 to Rte. 6 north near Milan.	32.48	65.15	0	9,388		
LIVINGSTON	US 65	1P3367	Pavement resurfacing from Rte. 36 in Chillicothe to Rte. 24 in Carrollton.	30.66	62.56	0	9,956		
MERCER	US 136	1P3226	Pavement resurfacing from Harrison County line to Rte. 65 in Princeton.	11.98	23.96	0	2,725		

Northwest District

<u>County</u>	<u>Route</u>	<u>Job</u> <u>Number</u>	Description	<u>Length</u>	<u>Lane</u> <u>Miles</u>	<u>Number of</u> <u>Bridges</u>	<u>Est Total</u> <u>Cost</u> (\$1000)
ASSET MA	ANAGE	VENT					
MERCER	US 136	1S3442	Pavement resurfacing from Rte. C to Rte. 5 west of Unionville.	24.18	48.91	0	3,053
MERCER	US 65	153438	Upgrade pedestrian facilities to comply with ADA Transition Plan in Mercer and Putnam Counties. Towns involved are Mercer, Princeton, South Lineville and Powersville. \$776,000 Statewide Transportation Alternatives funds.	2.05	3.61	0	3,014
MERCER	RT D	NW0026	Bridge replacements in Carroll, Chariton, Grundy, Linn, Livingston, Mercer, Putnam and Sullivan Counties. Design-Build project.	1.08	2.30	34	27,571
MERCER	RT E	NW0014	Bridge rehabilitation in Mercer, Putnam and Sullivan Counties. Project involves bridges A2636, N0254, P0833 and N0973.	0.90	1.80	5	2,290
MERCER	RT E	NW0059	Bridge rehabilitation over Little Medicine Creek 2 miles west of Rte. 139 near Harris. Project involves bridge A2636.	0.40	0.80	1	3,100
NODAWAY	US 136	NW0034	Pavement resurfacing from Rte. 46 south of Ravenwood to Rte. J.	7.35	14.71	0	1,946
NODAWAY	US 71	NW0044	Pavement resurfacing from the Iowa State line to Rte. 148 north of Maryville.	21.54	43.09	0	6,146
NODAWAY	RT NN	NW0028	Pavement resurfacing in Andrew, Holt and Nodaway Counties. Routes include Rte. Y (Andrew County); Rte. C (Holt County); Rte.'s NN, AH, WW, AB, JJ, N and Y (Nodaway County).	78.24	156.47	0	6,873
NODAWAY	RT VV	NW0046	Bridge replacement over Platte River 0.4 mile west of Rte. AH near conception Junction. Project involves bridge R0014.	0.21	0.41	1	2,867
PUTNAM	US 136	NW0043	Pavement resurfacing from Rte. 5 west of Unionville to Rte. N at Livonia.	17.84	35.68	0	2,949

Northwest District

		Jop			<u>Lane</u>	<u>Number of</u>	<u>Est Total</u>
<u>County</u>	<u>Route</u>	<u>Number</u>	Description	<u>Length</u>	<u>Miles</u>	<u>Bridges</u>	<u>Cost</u> (\$1000)
ASSET M	ANAGEN	VENT					
PUTNAM	MO 5	1P3246	Pavement resurfacing from Iowa State line to Rte. 136 in Unionville.	8.44	16.87	0	2,590
PUTNAM	MO 5	NW0040	Pavement resurfacing and add rumblestripes from Rte. 136 east of Unionville to Rte. 6 north of Milan. \$770,000 Open Container funds.	20.67	41.33	0	10,049
SULLIVAN	MO 129	1P3168	Upgrade pedestrian facilities to comply with the ADA Transition Plan in Green City. \$135,000 Statewide Transportation Alternatives funds.	1.19	2.38	0	986
VARIOUS	Various	NW0065	Job Order Contracting for guardrail and guard cable repair on various major routes in the Northwest District.	0.00	0.00	0	2,131
WORTH	US 169	NW0049	Bridge rehabilitation over Middle Fork Grand River 2.3 miles south of Grant City. Project involves bridge A0448.	0.89	1.77	1	1,425
WORTH	US 169	1P3304	Pavement resurfacing from the Iowa State line to Rte. 46 at Grant City.	5.86	11.73	0	1,461
WORTH	MO 46	NW0020	Bridge replacement over Marlowe Branch and over the West Fork Grand River. Project involves bridges J0024 and X0142.	0.07	0.15	2	3,024
ASSET MANA	AGEMENT	Projects	77		2,725.16	179	298,393

Fiscal Years 2023 - 2027

Totals Northwest District

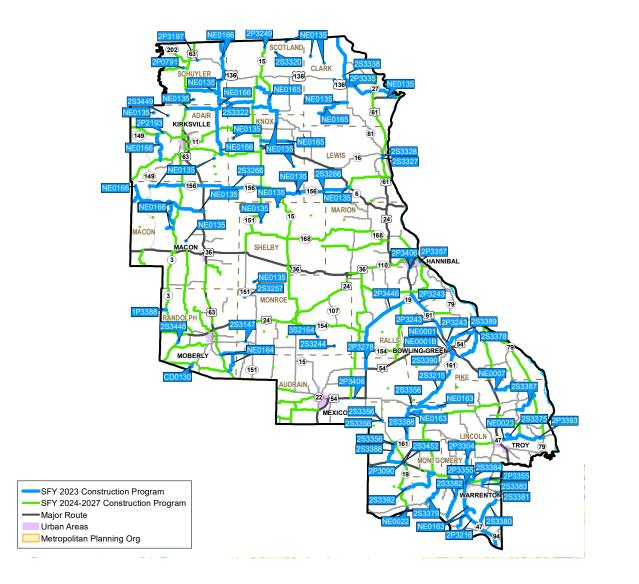
District	<u>Number of</u> <u>Projects</u>	<u>Length</u>	<u>Lane</u> <u>Miles</u>	<u>Number of</u> <u>Bridges</u>	<u>Est Total</u> <u>Cost(\$1000)</u>
NORTHWEST	126	2,142.67	5,216.64	226	496,200
Other Projects*	3				36
Garvee Payments**	1				143,557
Totals	130				639,793

*Other projects are not considered Asset Management or Capital Improvement projects therefore included as total only. Other projects include such things as emergency response operations, Intelligent Transportation System (ITS) operations, and on-call work zone enforcement.

**GARVEE Payments are debt repayments for Safe and Sound, I-64 and Mississippi River Bridge. Includes programmed totals prior to fiscal year 2023.

NORTHEAST DISTRICT

Contact Information





MoDOT Northeast District Office

1711 S. Highway 61 Hannibal, MO 63401

(573) 248-2490

District Engineer: Paula Gough

Northeast District

<u>County</u>	<u>Route</u>	<u>Job</u> <u>Number</u>	Description	<u>Length</u>	<u>Lane</u> <u>Miles</u>	<u>Number of</u> <u>Bridges</u>	<u>Est Total</u> <u>Cost</u> (\$1000)
ASSET M	ANAGEN	VENT					
ADAIR	MO 6	2P2193	Bridge replacement over Chariton River 1 mile east of Rte. 149 near Novinger. Project involves bridge L0534.	0.17	0.34	1	5,403
ADAIR	RT A	NE0135	Bridge deck sealing in Adair, Schuyler, Scotland, Clark, Knox, Lewis and Shelby Cos. Bridges B0113, B0114, B0118, B0177, B0178, B0179, B0181, B0182, B0183, B0184, B0185, B0186, B0187, B0580, B0188, B0141, B0143, B0144, B0160, B0161, B0162, B0217, B0218, B0219, B0221.	0.98	1.97	25	1,503
ADAIR	RT B	2S3449	Bridge replacement over Hazel Creek 3.8 miles south of Rte. K near Fegley. Project involves bridge P0092.	0.03	0.07	1	1,338
AUDRAIN	US 54	2P3406	Bridge painting over West Fork Cuivre River and on Rte. 61 over Norfolk Southern Railroad and over Bear Creek in Ralls County. Project involves bridges G0870, A1060 and A1061.	0.10	0.53	3	536
CLARK	US 136	2P3335	Pavement resurfacing from 2.5 miles east of Rte. BB to Rte. 61 near Alexandria (two disconnected sections).	19.01	38.21	0	6,013
CLARK	MO 81	253338	Pavement resurfacing from Iowa State line to Rte. 136 at Kahoka.	14.28	28.57	0	1,638
CLARK	/rtr	NE0165	Pavement resurfacing from Rte. A to Rte. 81 and on Rte. AA in Knox County, Rte. W in Scotland County and Rte. M in Scotland and Knox Counties.	41.66	83.31	0	6,578
LEWIS	MO 16	2S3328	Bridge rehabilitation over Rte. 61 0.7 mile north of Rte. P at Canton. Project involves bridge A3381.	0.09	0.19	1	680
LEWIS	RT P	2S3327	Bridge rehabilitation over Rte. 61 0.7 mile south of Rte. 16 at Canton. Project involves bridge A3382.	0.08	0.17	1	530
LINCOLN	MO 147	2\$3375	Pavement resurfacing from beginning of state maintenance to Rte. 47 near Troy.	2.33	4.67	0	267

Northeast District

<u>County</u>	<u>Route</u>	<u>Job</u> <u>Number</u>	Description	<u>Length</u>	<u>Lane</u> <u>Miles</u>	<u>Number of</u> <u>Bridges</u>	<u>Est Total</u> <u>Cost</u> (\$1000)
ASSET M	ANAGE	MENT					
LINCOLN	MO 47	2P3304	Pavement resurfacing from Rte. A in Hawk Point to 0.2 mile north of I-70 in Warrenton.	10.52	21.05	0	2,635
LINCOLN	MO 47	2P3393	Pavement resurfacing from Rte. 79 to 0.7 mile east of Rte. 61 near Troy.	12.75	25.49	0	3,018
LINCOLN	MO 47	NE0023	Bridge preventive maintenance over Cuivre River 1.3 miles east of Rte. 61 near Troy. Project involves bridge A5595.	0.21	0.43	1	187
LINCOLN	RT F	NE0007	Pavement resurfacing from Rte. 61 to Rte. W near Whiteside.	7.21	14.41	0	593
LINCOLN	RT JJ	2S3387	Pavement resurfacing from Rte. W to Rte. 79 near Elsberry.	8.04	16.07	0	771
LINCOLN	RT W	2S3377	Pavement preservation treatment from Rte. KK to Rte. 47 near Troy.	4.02	8.04	0	287
MACON	MO 156	2S3266	Pavement resurfacing from Rte. 149 to Rte. 6 in Lewis County at Ewing (two disconnected sections).	53.05	106.10	0	5,095
MARION	MO 79	2P3357	Bridge replacement over Lyon Street, Warren Barrett Drive, BNSF Railway and Bear Creek 0.4 mile north of Rte. T in Hannibal. Project involves bridge A1044.	0.29	0.58	1	9,457
MONROE	RT D	253244	Bridge rehabilitation over South Fork Salt River 0.9 mile west of Rte. E near Santa Fe. Project involves bridge R0494.	0.09	0.19	1	934
MONROE	RT J	2\$3257	Bridge rehabilitation over Middle Fork Salt River 0.5 mile east of Rte. OO near Duncans Bridge. Project involves bridge X0624.	0.07	0.15	1	680

Northeast District

<u>County</u>	<u>Route</u>	<u>Job</u> <u>Number</u>	Description	<u>Length</u>	<u>Lane</u> <u>Miles</u>	<u>Number of</u> <u>Bridges</u>	<u>Est Total</u> <u>Cost</u> (\$1000)
ASSET MA	NAGEN	MENT					
MONROE	RT M	2S3147	Bridge replacement over Milligan Creek 0.9 mile west of Rte. Y near Middle Grove. Project involves bridge T0382.	0.06	0.13	1	1,176
MONROE	RT Z	352164	Bridge rehabilitation over Brush Creek 1.9 miles north of Rte. D near Strother. Project involves bridge R0056.	0.02	0.05	1	530
MONTGOMERY	MO 161	2S3356	Upgrade pedestrian facilities to comply with the ADA Transition Plan in Montgomery City and in Middletown and Rte. CC and Rte. ZZ in Wellsville. \$220,000 Statewide Transportation Alternatives funds.	0.54	0.53	0	598
MONTGOMERY	MO 19	2P3090	Bridge replacement over I-70 and construct roundabouts near New Florence. Project involves bridge A0986. \$808,000 Open Container and \$443,195 private developer funds.	0.62	1.34	1	15,122
MONTGOMERY	MO 19	2\$3452	Pavement resurfacing from 0.4 mile to 0.2 mile north of I-70 and on I-70 North Outer Road from Rte. 161 to 0.1 mile east of Rte. 19 in New Florence.	4.67	9.34	0	1,006
MONTGOMERY	MO 19	NE0022	Bridge deck sealing over the Missouri River and the Loutre River near Hermann. Project involves bridges A6288 and A5624.	0.83	1.68	2	676
MONTGOMERY	IS 70	2 3372	Job Order Contracting for pavement repair from the Callaway County line to the St. Charles County line.	38.60	162.19	0	539
MONTGOMERY	IS 70	NE0143	Job Order Contracting for concrete pavement repair in Montgomery and Warren Counties and on Rte. 61 in Lincoln County.	48.65	204.86	0	1,289
MONTGOMERY	ER	NE0163	Pavement resurfacing from Rte. 161 to Rte. O in Lincoln County, Rte. MM in Montgomery County and Rtes. N and CC in Warren County.	21.68	43.37	0	3,440
MONTGOMERY	RT Y	253392	Pavement preservation treatment from Rte. 19 to Rte. E in Jonesburg.	14.93	29.86	0	458

Northeast District

County	Route	Job Number	Description	<u>Length</u>	<u>Lane</u> <u>Miles</u>	<u>Number of</u> <u>Bridges</u>	<u>Est Total</u> <u>Cost</u> (\$1000)
PIKE	MO 161	2S3215	Pavement resurfacing from Bus. 61 to Rte. M near Middletown.	17.36	34.73	0	2,370
PIKE	MO 161	253388	Pavement resurfacing from Rte. M to Rte. I-70 near Danville in Montgomery County.	23.25	46.50	0	2,998
PIKE	US 54	NE0001	Add intersection and turn lanes at Industrial Park 0.8 mile east of Bus. 54 in Bowling Green. \$880,650 Cost Share funds.	0.50	1.00	0	1,043
PIKE	BU 61	2\$3390	Pavement resurfacing from 0.3 mile south of Rte. UU to roundabout in Bowling Green.	3.57	7.15	0	946
PIKE	US 61	2P3243	Pavement resurfacing from 0.5 mile south of Rte. 19 in Ralls County to 0.5 mile south of Rte. UU near Bowling Green (3 disconnected sections).	5.75	11.98	0	4,761
PIKE	RT NN	253378	Pavement resurfacing from Rte. 54 to Rte. 61 near Bowling Green.	11.16	22.31	0	1,143
PIKE	RT UU	253389	Pavement preservation treatment from Rte. 61 to Rte. 54 near Louisiana.	8.48	16.96	0	271
RALLS	MO 19	2P3278	Pavement resurfacing from 0.2 mile east of Rte. 61 to Rte. J in Audrain County. Project involves bridges J0429 and B0216.	27.01	54.30	2	8,798
RALLS	MO 19	2P3446	Add intersection turn lanes between Bus Barn Road and Mark Twain Road near Center.	0.44	0.88	0	819
RANDOLPH	MO 3	253448	Slide repair and rebuild road from 0.2 mile south of County Road 2130 to Sweet Springs Creek.	0.66	1.32	0	3,228

Northeast District

<u>County</u>	<u>Route</u>	<u>Job</u> <u>Number</u>	Description	<u>Length</u>	<u>Lane</u> <u>Miles</u>	<u>Number of</u> <u>Bridges</u>	<u>Est Total</u> <u>Cost</u> (\$1000)
ASSET MA	NAGE	MENT					
RANDOLPH	/ETR	NE0164	Pavement resurfacing from Rte. NN to Rte. 63 and on Rte. NN from Rte. 63 to Rte. Y in Monroe County.	13.02	26.04	0	2,157
SCHUYLER	US 136	2P0791	Bridge replacement over abandoned railroad 1.2 miles west of Rte. 63 near Lancaster. Project involves bridge A0116.	0.07	0.14	1	695
SCHUYLER	US 136	2P3197	Bridge replacement over North Fork Middle Fabius River 1.1 miles east of Rte. C near Lancaster. Project involves bridge J0690.	0.06	0.11	1	1,421
SCHUYLER	/ER	NE0166	Pavement resurfacing from Rte. A to Rte. 15 in Scotland County, Rte. N and E in Scotland County, Rte. A in Schuyler and Adair Counties, Rte. J and K in Adair County, Rte. JJ, HH, and EE in Macon County, Rte. J in Macon and Linn Counties.	108.42	216.84	0	17,016
SCOTLAND	MO 15	2P3249	Bridge replacement over North Fork Wyaconda River 0.4 mile south of Rte. EE near Memphis. Project involves bridge H0898.	0.05	0.10	1	1,134
SCOTLAND	RT H	2\$3320	Bridge replacement over North Branch Wyaconda River 3.2 miles east of Rte. 15 near Brock. Project involves bridge X0173.	0.06	0.12	1	1,189
SCOTLAND	RT T	253322	Bridge replacement over South Fork Middle Fabius River 4 miles east of Rte. A near Bible Grove. Project involves bridge P0401.	0.06	0.13	1	1,316
VARIOUS	Various	2P3404	Job Order Contracting for guardrail repair at various locations in the Northeast District.	0.00	0.00	0	1,608
WARREN	MO 47	2P3216	Pavement resurfacing from 0.1 mile south of Rtes. M and MM in Warrenton to Missouri River Bridge in Washington.	21.70	43.51	0	5,708
WARREN	MO 47	2P3355	Upgrade pedestrian facilities to comply with the ADA Transition Plan in Warrenton and on Rte. J, Rte. F and I-70 North Outer Road in Wright City. \$571,000 Statewide Transportation Alternatives funds.	0.83	2.34	0	1,049

Northeast District

		<u>Jop</u>			<u>Lane</u>	<u>Number of</u>	Est Total
<u>County</u>	<u>Route</u>	<u>Number</u>	Description	<u>Length</u>	<u>Miles</u>	<u>Bridges</u>	<u>Cost</u> (\$1000)
ASSET M	ANAGE	MENT					
WARREN	RT AA	253384	Pavement preservation treatment from I-70 north outer road in Warrenton to end of state maintenance.	3.65	7.38	0	146
WARREN	RT B	2S3379	Pavement resurfacing from I-70 near Pendleton to Rte. 94.	11.92	23.85	0	1,086
WARREN	RT H	253383	Pavement preservation treatment from Rte. F to Rte. M near Innsbrook.	3.62	7.25	0	161
WARREN	RT O	2S3380	Pavement resurfacing from Rte. M to Rte. 47 near Marthasville.	10.16	20.33	0	882
WARREN	RT OO	253381	Pavement resurfacing from Rte. M to Rte. T near Innsbrook.	1.51	3.03	0	167
WARREN	RT U	2\$3382	Pavement preservation treatment from West Booneslick Road in Warrenton to Rte. 94.	11.59	23.18	0	337
ASSET MAN	AGEMENT	Projects	56		1,375.35	48	135,426

Northeast District

<u>County</u>	<u>Route</u>	<u>Job</u> <u>Number</u>	Description	<u>Length</u>	<u>Lane</u> <u>Miles</u>	<u>Number of</u> <u>Bridges</u>	<u>Est Total</u> <u>Cost</u> (\$1000)
ASSET M	ANAGEN	JENT					
ADAIR	MO 11	2S3256	Bridge improvement over Mussel Fork 2.6 miles north of Rte. 129 near Winigan. Project involves bridge K0304.	0.08	0.15	1	1,502
ADAIR	MO 3	2S3410	Pavement improvement from Rte. 11 to Rte. 24 in Clifton Hill in Randolph County (three disconnected sections).	52.18	104.35	0	4,793
ADAIR	MO 6	NE0045	Pavement improvement from 1 mile east of Rte. 149 at the Chariton River to Bus. 63 in Kirksville.	6.06	12.12	0	230
ADAIR	MO 6	NE0046	Pavement improvement from 0.2 mile east of Rte. 63 to Rte. 15 south junction in Knox County near Edina.	20.87	41.73	0	788
ADAIR	MO 6	NE0142	Bridge improvement over abandoned railroad 0.3 mile east of Rte. B in Kirksville. Project involves bridge A2901.	0.20	0.40	1	580
ADAIR	MO 6	NE0044	Pavement improvement from the Chariton River near Novinger to Rte. 129 in Sullivan County.	15.00	30.00	0	373
ADAIR	BU 63	NE0100	Pavement improvement from 0.4 mile south of Rte. 63 to Rte. 11 in Kirksville.	3.18	9.62	0	2,383
ADAIR	RT A	NE0140	Bridge improvement over North Fork South Fabius River 1.2 miles east of Rte. J near Willmathsville. Project involves bridge T0885.	0.03	0.07	1	1,508
ADAIR	RT E	NE0141	Bridge improvement over Bear Creek 1.6 miles west of Rte. V near Gibbs. Project involves bridge X0160.	0.02	0.04	1	1,127
ADAIR	RT P	NE0025	Pavement improvement from Bus. 63 to Rte. 63 in Kirksville.	1.56	3.12	0	163

Northeast District

<u>County</u>	<u>Route</u>	<u>Job</u> <u>Number</u>	Description	<u>Length</u>	<u>Lane</u> <u>Miles</u>	<u>Number of</u> <u>Bridges</u>	<u>Est Total</u> <u>Cost</u> (\$1000)
ASSET M	ANAGE	MENT					
ADAIR	RT V	NE0049	Bridge improvement over North Timber Creek 0.9 mile south of Rte. 6 near Brashear. Project involves bridge S0393.	0.02	0.03	1	1,169
AUDRAIN	MO 22	2P3396	Upgrade pedestrian facilities to comply with the ADA Transition Plan at various locations in Mexico and Farber. \$541,000 Statewide Transportation Alternatives funds.	0.44	0.88	0	1,007
AUDRAIN	MO 22	NE0151	Bridge improvement over Kansas City Southern Railroad 0.2 mile west of Rte. 151 west junction, near Sturgeon. Project involves bridge K0672.	0.08	0.16	1	3,055
AUDRAIN	MO 22	2P3095	Pavement improvement and add rumblestripes from 0.1 mile west of Rte. E near Mexico to Rte. F in Boone County.	17.66	35.42	0	3,158
AUDRAIN	RT C	NE0125	Bridge improvement over Goodwater Creek 1.8 miles north of Rte. T near Centrailia. Project involves bridge R0428.	0.02	0.04	1	997
AUDRAIN	RT D	2S3415	Pavement improvement from Rte. Z to 0.1 mile south of Rte. 15 in Mexico.	16.25	32.50	0	1,525
AUDRAIN	RT FF	2\$3417	Pavement improvement from Rte. Z to 1 mile east of Rte. 15 in Mexico.	13.57	27.14	0	1,228
AUDRAIN	RT K	2S3314	Bridge improvement over Hickory Creek 1.7 miles west of Rte. W near Farber. Project involves bridge X0614.	0.06	0.12	1	1,084
AUDRAIN	RT M	2S3418	Pavement improvement from Rte. FF to Rte. D near Mexico.	2.22	4.44	0	233
CLARK	US 136	NE0155	Bridge improvement over drainage ditch 3 miles west of Rte. 61 near Alexandria. Project involves bridge F0955.	0.02	0.03	1	1,334

Northeast District

<u>County</u>	<u>Route</u>	<u>Job</u> <u>Number</u>	Description	<u>Length</u>	<u>Lane</u> <u>Miles</u>	<u>Number of</u> <u>Bridges</u>	<u>Est Total</u> <u>Cost</u> (\$1000)
ASSET M	ANAGEN	MENT					
CLARK	US 61	2P3062	Roadway improvement from the Iowa State line to east of Rte. 136 near Alexandria.	1.65	3.30	0	5,220
CLARK	US 61	2P3353	Pavement improvements from the Iowa State line to 0.5 mile north of Rte. B in Lewis County near LaGrange (nine disconnected sections). Project includes southbound and northbound lanes on Rte. 27 from the Iowa State line to the Rte. 61 interchange.	13.16	91.43	0	4,956
KNOX	MO 11	NE0024	Pavement improvement from Rte. 15 near Baring to Rte. 129 in Linn County (three disconnected sections).	42.61	85.22	0	4,408
KNOX	MO 15	NE0101	Pavement improvement from Rte. 6 north junction at Edina to Rte. 168 in Shelbyville in Shelby County.	32.04	64.09	0	1,271
KNOX	MO 151	NE0030	Pavement improvement from Rte. 15 to 0.3 mile north of Rte. 36 near Clarence in Shelby County.	22.70	45.40	0	2,335
KNOX	RT BB	NE0148	Bridge improvement over North River 1.1 miles south of Rte. 15. Project involves bridge P0989.	0.02	0.05	1	1,346
KNOX	RT F	NE0149	Bridge improvement over Little Fabius Creek 3.3 miles west of Rte. 15 near Hurdland. Project involves bridge P0400.	0.02	0.03	1	937
LEWIS	RT C	NE0027	Pavement improvement from Rte. 6 in Ewing to Rte. B in LaGrange.	14.38	28.76	0	1,485
LEWIS	RT H	NE0150	Bridge improvement over Middle Fabius River 2.3 miles south of Rte. Y. Project involves bridge R0153.	0.06	0.12	1	2,444
LEWIS	RT V	NE0146	Upgrade pedestrian facilities to comply with the ADA Transition Plan from Olive Avenue to 292nd Avenue in Maywood. \$108,000 Statewide Transportation Alternatives funds.	0.48	0.96	0	189

Northeast District

<u>County</u>	<u>Route</u>	Job Number	Description	<u>Length</u>	<u>Lane</u> <u>Miles</u>	<u>Number of</u> <u>Bridges</u>	<u>Est Total</u> <u>Cost</u> (\$1000)
ASSET M	ANAGE	VIENI					
LINCOLN	MO 147	NE0124	Bridge improvement over Little Sugar Creek 1.8 miles north of Rte. 47 near Troy. Project involves bridge L0844.	0.02	0.03	1	857
LINCOLN	MO 47	2P3043	Modify interchange configuration at Rte. 61 in Troy. Project involves bridge A2604.	0.52	1.57	1	20,422
LINCOLN	MO 47	NE0003	Pavement, safety and shoulder improvements from 0.3 mile west of Rtes. H and J in Troy to Rtes. A and D in Hawk Point.	6.69	13.38	0	20,594
LINCOLN	MO 79	2P3395	Upgrade pedestrian facilities to comply with the ADA Transition Plan at various locations in Louisville, Olney, Elsberry, Eolia and Paynesville. \$138,000 Statewide Transportation Alternatives funds.	1.76	3.51	0	257
LINCOLN	MO 79	NE0086	Pavement improvement from Pike County line to Rte. 47 in Winfield.	17.06	34.13	0	2,875
LINCOLN	RT E	2S3407	Pavement improvement from Rte. UU in Silex to Rte. 61.	5.25	10.51	0	223
LINCOLN	RT J	NE0051	Bridge improvement over Big Creek 0.2 mile south of Rte. U South junction. Project involves bridge P0746.	0.08	0.17	1	2,201
MACON	MO 129	NE0018	Pavement improvement from Rte. 36 to the Chariton County line.	6.23	12.46	0	493
MACON	MO 149	NE0138	Urgent culvert and roadway repairs due to flooding over Walnut Creek 1.2 miles south of Rte. 156 near Gifford and over Little Walnut Creek. Project involves culverts X0935 and X0936.	0.01	0.02	2	1,915
MACON	MO 156	NE0147	Upgrade pedestrian facilities to comply with the ADA Transition Plan at various locations in LaPlata, Gifford, Elmer, Ethel, Callao and College Mound. \$318,000 Statewide Transportation Alternatives funds.	2.12	4.24	0	559

Northeast District

<u>County</u>	<u>Route</u>	<u>Job</u> <u>Number</u>	Description	<u>Length</u>	<u>Lane</u> <u>Miles</u>	<u>Number of</u> <u>Bridges</u>	<u>Est Total</u> <u>Cost</u> (\$1000)
ASSET M	ANAGEN	VENT					
MACON	US 63	2P3245	Pavement improvement on southbound and northbound lanes from 0.6 mile south of Rte. YY to 1.8 miles north of Rte. 24 in Randolph County near Moberly (five disconnected sections).	10.10	18.88	0	8,684
MACON	US 63	NE0137	Interchange improvement at Rte. 36 in Macon. Project involves bridge A2043.	0.26	1.29	1	2,002
MACON	RT C	2S3414	Pavement improvement from Rte. 36 to Rte. JJ in Huntsville in Randolph County.	24.11	48.22	0	2,980
MACON	RT J	2S2160	Bridge improvement over Mussel Fork 0.8 mile east of Rte. 129 near New Boston. Project involves bridge N0251.	0.07	0.14	1	1,365
MACON	RT VV	NE0139	Bridge improvement over BNSF Railway 0.4 mile south of Arctic Road near Hart. Project involves bridge W0404.	0.04	0.08	1	1,654
MACON	RT YY	NE0058	Pavement improvement from Rte. 63 near Macon to end of state maintenance.	6.29	12.57	0	678
MARION	MO 168	NE0065	Pavement improvement from 0.2 mile east of Rte. JJ to Rte. 61 at Hannibal.	6.68	13.36	0	2,433
MARION	US 24	NE0108	Payment to IDOT for bridge replacement study on the Quincy Memorial Bridge over the Mississippi River. Project involves bridge L0099.	0.43	0.86	1	3,060
MARION	US 24	2P3284	Payment to IDOT for cable inspection on the Quincy Bayview bridge over the Mississippi River. Project involves bridge A4274.	0.00	0.46	1	750
MARION	US 24	2P3365	Payment to IDOT for deck sealing on the Quincy Bayview bridge over the Mississippi River. Project involves bridge A4274.	0.00	0.46	1	283

Northeast District

<u>County</u>	Route	Job Number	Description	<u>Length</u>	<u>Lane</u> <u>Miles</u>	<u>Number of</u> <u>Bridges</u>	<u>Est Total</u> <u>Cost</u> (\$1000)
MARION	US 36	2P3354	Pavement improvement on eastbound lanes from 0.9 mile east of Rte. H to 1.8 miles east of Rte. 24 east junction and on westbound lanes from 0.7 mile west of Rte. 61 to 0.5 mile west of Rte. Z near Monroe City.	2.74	42.26	0	1,912
MARION	IS 72	213367	Bridge washing on Mark Twain Memorial Bridge over Mississippi River at Hannibal. Project involves bridge A5054. \$24,000 IDOT funds.	0.39	1.60	1	57
MARION	MO 79	2P3412	Pavement improvement from 0.3 mile south of I-72 interchange to 0.5 mile north of Rte. T in Hannibal.	0.94	3.73	0	338
MARION	RT T	NE0012	Pavement improvement from 0.8 mile south of Rte. 79 in Hannibal to Rte. V.	7.68	15.37	0	818
MONROE	MO 154	NE0037	Pavement improvement from Rte. 24 at Paris to 0.4 mile west of Rte. 19 (two disconnected sections).	22.25	44.53	0	838
MONROE	US 24	NE0047	Culvert improvement from the Randolph County line to Rte. W at Monroe City.	36.54	73.08	0	753
MONROE	RT AA	2S3317	Bridge improvement over Bee Creek 2.9 miles west of Rte. 15 near Paris. Project involves bridge P0826.	0.07	0.14	1	1,254
MONROE	RT AA	NE0153	Bridge improvement over Elk Fork Salt River 3.3 miles south of Rte. 24 near Madison. Project involves bridge R0548.	0.09	0.17	1	1,248
MONTGOMERY	MO 161	NE0126	Bridge improvement over Elkhorn Creek 1.6 miles south of Rte. CC near Buell. Project involves bridge \$0368.	0.06	0.12	1	1,136
MONTGOMERY	MO 19	NE0006	Pavement improvement from 0.2 mile north of Montgomery City to 1.7 miles south of I-70.	8.73	18.28	0	1,089

Northeast District

<u>County</u>	<u>Route</u>	<u>Job</u> <u>Number</u>	Description	<u>Length</u>	<u>Lane</u> <u>Miles</u>	<u>Number of</u> <u>Bridges</u>	<u>Est Total</u> <u>Cost</u> (\$1000)
ASSET MA	NAGE	MENT					
MONTGOMERY	MO 19	NE0016	Pavement improvement and rumblestripes from 1.7 miles south of I-70 to 1.2 miles south of Rte. 94 near McKittrick.	13.41	26.93	0	4,119
MONTGOMERY	IS 70	213226Z	Payback for MTFC loan to add eastbound and westbound climbing lanes, replace westbound bridge over Loutre River Overflow from 1.1 miles east of Rte. N to 0.3 mile west of Rte. 161 near Mineola. Total cost of \$3,878,000 with payments from 2024 to 2030.	4.10	19.90	0	2,216
MONTGOMERY	IS 70	213309	Pavement improvement from 1.4 miles east of Rte. F to the St. Charles County line near Foristell.	21.59	90.85	0	22,021
MONTGOMERY	IS 70	NE0128	Job Order Contracting for pavement repair from the Callaway County line to the St. Charles County line.	38.60	162.21	0	570
MONTGOMERY	IS 70	NE0130	Job Order Contracting for guard cable repair on I-70 in Montgomery and Warren Counties, Rte. 61 in Lincoln County, Rte. T in Ralls County and Rte. 36 in Macon County.	42.20	174.36	0	2,040
MONTGOMERY	IS 70	NE0131	Job Order Contracting for guard cable repair on I-70 in Montgomery and Warren Counties, Rte. 61 in Lincoln County, Rte. T in Ralls County and Rte. 36 in Macon County.	42.20	174.36	0	2,373
MONTGOMERY	RT E	2S3408	Pavement improvement from I-70 to Rte. UU in Silex.	35.40	70.81	0	3,367
MONTGOMERY	RT E	2S3439	Bridge improvement over I-70 in Jonesburg. Project involves bridge A0866.	0.03	0.05	1	4,128
MONTGOMERY	RT F	253440	Bridge improvement over I-70 in High Hill. Project involves bridge A0865.	0.04	0.07	1	3,929
MONTGOMERY	RT K	NE0053	Bridge improvement over Dry Fork Creek 1.8 miles west of Rte. 19 near Big Spring. Project involves bridge L0564.	0.06	0.13	1	2,033

Northeast District

<u>County</u>	<u>Route</u>	<u>Job</u> <u>Number</u>	Description	<u>Length</u>	<u>Lane</u> <u>Miles</u>	<u>Number of</u> <u>Bridges</u>	<u>Est Total</u> <u>Cost</u> (\$1000)
ASSET MA	NAGE	MENT					
MONTGOMERY	RT K	NE0154	Bridge improvement over Loutre River 0.4 mile west of Rte. 19 near Big Spring. Project involves bridge A0737.	0.06	0.11	1	2,295
MONTGOMERY	RT ZZ	2S3195	Bridge improvement over Little Loutre Creek 0.5 mile south of Rte. RA near Wellsville. Project involves bridge R0638.	0.06	0.12	1	1,055
РІКЕ	MO 79	NE0014	Pavement improvement from 0.9 mile south of Rte. 54 east junction in Louisiana to Lincoln County line.	21.11	42.22	0	767
PIKE	RT B	NE0015	Pavement improvement from Rte. 61 near Frankford to Rte. 79.	6.34	12.68	0	211
PIKE	RT B	NE0052	Bridge improvement over Peno Creek 0.4 mile west of Rte. 61 near Frankford. Project involves bridge L0242.	0.04	0.07	1	1,775
ΡΙΚΕ	RT D	NE0075	Pavement improvement from Rte. 79 to Rte. 61 in Eolia.	15.09	30.18	0	1,595
PIKE	RT W	NE0136	Bridge preventative maintenance at various locations in the Northeast District. Project includes bridges B0172, B0173, B0174, B0176, B0193, B0198, B0201, B0203, B0204, B0205, B0206, B0208, B0212 and B0213.	0.37	0.74	14	1,251
ΡΙΚΕ	RT W	NE0152	Bridge improvement over Little Ramsey Creek 0.5 mile north of Rte. H in Paynesville. Project involves bridge P0366.	0.02	0.04	1	1,148
RALLS	MO 154	NE0107	Pavement improvement from Rte. 19 south junction to Rte. 54 near Vandalia in Pike County.	12.35	24.70	0	1,341
RALLS	RT A	NE0011	Pavement improvement from Rte. J to Bus. Rte. 61 near New London.	16.02	32.04	0	482

Northeast District

<u>County</u>	<u>Route</u>	<u>Job</u> <u>Number</u>	Description	<u>Length</u>	<u>Lane</u> <u>Miles</u>	<u>Number of</u> <u>Bridges</u>	<u>Est Total</u> <u>Cost</u> (\$1000)
ASSET MA	NAGE	MENT					
RALLS	RT B	2S3413	Pavement improvements from Rte. 154 to Rte. 54 in Audrain County 5.2 miles east of Mexico.	19.27	38.54	0	1,783
RALLS	RT F	2S3416	Pavement improvement from Rte. 19 to just north of Daniels Avenue near Vandalia.	16.81	33.61	0	1,628
RALLS	RT J	NE0072	Pavement improvement from Rte. 36 to Rte. 154 in Perry (two disconnected sections).	19.16	38.33	0	2,053
RALLS	RT V	2S3420	Pavement improvement from Bus. 61 in New London to Rte. T.	4.49	8.99	0	462
RANDOLPH	US 24	NE0121	Pavement improvement from the Chariton County line to 1.5 miles west of Rte. C near Huntsville.	7.64	15.27	0	1,703
RANDOLPH	MO 3	2P3411	Pavement improvement from Rte. 24 east junction to Rte. 129 in Roanoke.	9.08	18.15	0	312
RANDOLPH	BU 63	NE0002	Payment to Moberly for ADA Transition Plan improvements and add center turn lane from Burkhart Street to Carpenter Street. \$1,056,161 Cost Share funds.	0.30	0.60	0	1,066
RANDOLPH	US 63	2P3351	Pavement improvement from 0.3 mile south of Rte. 24 at Moberly to the Boone County line (two disconnected sections).	14.54	30.40	0	2,963
RANDOLPH	RT B	NE0077	Pavement improvement from Rte. 63 near Clark to Rte. 3 near Roanoke in Howard County (two disconnected sections).	18.29	36.59	0	1,979
RANDOLPH	RT BB	NE0079	Pavement improvement from Rte. 3 to Rte. A near Moberly.	10.28	20.57	0	1,090

Northeast District

<u>County</u>	<u>Route</u>	<u>Job</u> <u>Number</u>	Description	<u>Length</u>	<u>Lane</u> <u>Miles</u>	<u>Number of</u> <u>Bridges</u>	<u>Est Total</u> <u>Cost</u> (\$1000)
ASSET MA	ANAGE	MENT					
RANDOLPH	RT DD	NE0040	Pavement improvement from County Road 1650 to Rte. 24 in Moberly.	10.34	20.67	0	1,069
SCHUYLER	US 136	NE0019	Pavement improvement from Rte. 63 to 0.3 mile west of Rte. N near Livonia in Putnam County.	8.18	16.35	0	843
SCHUYLER	MO 202	253333	Pavement improvement from Iowa State line to Rte. 63 near Lancaster.	8.55	17.09	0	1,536
SCHUYLER	MO 202	NE0145	Upgrade pedestrian facilities to comply with the ADA Transition Plan at various locations in Greentop, Glenwood, Queen City, Coatesville, Brashear and Gibbs. \$204,000 Statewide Transportation Alternatives funds.	1.47	2.93	0	346
SCHUYLER	US 63	2P2212	Pavement improvement from the Iowa State line to 0.6 mile north of Bus. 63 near Kirksville in Adair County.	24.68	49.70	0	8,946
SCHUYLER	RT N	NE0097	Pavement improvement from Iowa State line to Rte. 136 in Downing.	7.98	15.96	0	870
SCOTLAND	MO 15	NE0056	Pavement improvement from the Iowa State line to Rte. 136 east junction in Memphis.	10.82	21.64	0	1,668
SCOTLAND	MO 15	NE0057	Pavement improvement from Rte. 136 west junction at Memphis to Rte. 6 north junction at Edina in Knox County.	22.46	44.93	0	2,716
SCOTLAND	RT A	2\$3324	Bridge improvement over BNSF Railway 0.3 mile east of Rte. M near Rutledge. Project involves bridge A2740.	0.07	0.14	1	596
SCOTLAND	RT MM	NE0098	Pavement improvement from Rte. 136 in Memphis to Rte. M.	5.24	10.48	0	571

Northeast District

<u>County</u>	<u>Route</u>	<u>Job</u> Number	Description	<u>Length</u>	<u>Lane</u> <u>Miles</u>	<u>Number of</u> <u>Bridges</u>	<u>Est Total</u> <u>Cost</u> (\$1000)
ASSET M	ANAGEI	MENT					
SCOTLAND	RT T	2\$3326	Bridge improvement over North Fork Middle Fabius River 1.9 miles west of Rte. 15 near Bible Grove. Project involves bridge A2885.	0.08	0.16	1	763
SHELBY	MO 15	2P3386	Pavement improvements from Rte. 168 at Shelbyville to just north of Rte. 36 at Shelbina.	7.19	14.38	0	316
SHELBY	MO 15	NE0017	Pavement improvement from 0.2 mile south of Rte. 36 to Rte. 154 north junction in Monroe County at Paris.	18.10	36.19	0	580
SHELBY	MO 168	NE0063	Pavement improvement from Rte. 15 to Bus. 61 in Palmyra in Marion County.	31.27	62.54	0	11,520
SHELBY	RT C	NE0067	Pavement improvement from Rte. Z to Rte. 168 near Palmyra in Marion County.	19.01	38.01	0	2,020
SHELBY	RT J	NE0050	Bridge improvement over Tiger Fork 0.6 mile west of Rte. W. Project involves bridge N0015.	0.02	0.05	1	1,349
SHELBY	RT K	NE0029	Pavement improvement from Rte. 15 to Rte. 151 in Shelbyville.	10.66	21.31	0	1,095
SHELBY	RT K	NE0127	Bridge improvement over Black Creek 1.1 miles west of Rte. 15 near Shelbyville. Project involves bridge P0238.	0.06	0.12	1	1,099
VARIOUS	Various	NE0132	Job Order Contracting for guardrail repair at various locations in the Northeast District.	0.00	0.00	0	1,362
VARIOUS	Various	NE0134	Job Order Contracting for guardrail repair at various locations in the Northeast District.	0.00	0.00	0	1,583

Northeast District

		Jop			<u>Lane</u>	<u>Number of</u>	Est Total
<u>County</u>	<u>Route</u>	<u>Number</u>	Description	<u>Length</u>	Miles	<u>Bridges</u>	<u>Cost</u> (\$1000)
ASSET M	ANAGEI	MENT					
WARREN	MO 47	NE0117	Pavement improvement from 0.1 mile south of Rtes. M and MM in Warrenton to Missouri River Bridge near Washington.	21.70	43.51	0	2,581
WARREN	RT A	2S3438	Bridge improvement over I-70 near Pendleton. Project involves bridge R0069.	0.04	0.07	1	3,798
ASSET MAN	AGEMENT	Projects	112		2,517.25	53	257,538

Northeast District

<u>County</u>	<u>Route</u>	<u>Job</u> <u>Number</u>	Description	<u>Length</u>	<u>Lane</u> <u>Miles</u>	<u>Number of</u> <u>Bridges</u>	<u>Est Total</u> <u>Cost</u> (\$1000)
CAPITAL	IMPRO	VEMEN	Г				
LINCOLN	US 61	NE0004	Corridor and safety improvement from 0.2 mile north of Rtes. V and K to 0.2 mile south of Creech Lane.	2.90	8.78	0	22,575
LINCOLN	US 61	NE0144	Safety and intersection improvements at Rte. B and Rte. E near Troy.	0.70	2.80	0	18,437
CAPITAL IMI	PROVEME	NT Project	ts 2		11.58	0	41,012

Fiscal Years 2023 - 2027

Totals Northeast District

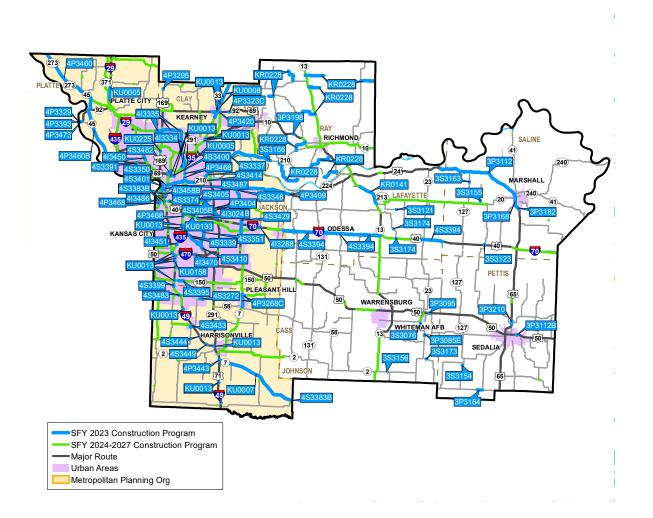
District	<u>Number of</u> <u>Projects</u>	<u>Length</u>	<u>Lane</u> <u>Miles</u>	<u>Number of</u> <u>Bridges</u>	<u>Est Total</u> <u>Cost(\$1000)</u>
NORTHEAST	170	1,634.80	3,904.18	101	433,976
Other Projects*	3				35
Garvee Payments**	1				83,810
Totals	174				517,821

*Other projects are not considered Asset Management or Capital Improvement projects therefore included as total only. Other projects include such things as emergency response operations, Intelligent Transportation System (ITS) operations, and on-call work zone enforcement.

**GARVEE Payments are debt repayments for Safe and Sound, I-64 and Mississippi River Bridge. Includes programmed totals prior to fiscal year 2023.

KANSAS CITY DISTRICT

Contact Information





MoDOT Kansas City District Office

600 NE Colbern Rd. Lee's Summit, MO 64086

(816) 622-6500

District Engineer: Chris Redline

Kansas City District

<u>County</u>	<u>Route</u>	<u>Job</u> <u>Number</u>	Description	<u>Length</u>	<u>Lane</u> <u>Miles</u>	<u>Number of</u> <u>Bridges</u>	<u>Est Total</u> <u>Cost</u> (\$1000)
ASSET M	IANAGEN	VENT					
CASS	E OR 49	4S3449	Bridge rehabilitation over East Fork Creek, 0.6 mile east of Overpass Road and 0.6 mile east of Indian Springs Road. Project involves bridge A2293.	0.10	0.20	1	730
CASS	W OR 49	4S3444	Bridge replacement over Grand River, 1.2 miles north of Miller Road and 0.1 mile south of 237th Street. Project involves bridge G0484.	0.03	0.05	1	1,438
CASS	MO 58	4\$3272	Add roundabout at Prairie Road. \$1,763,000 Open Container funds.	0.70	1.39	0	2,858
CASS	MO 7	4P3268C	Upgrade pedestrian facilities to comply with the ADA Transition Plan from 163rd Street to Richland Parkway and Rte. VV from Rte. 7 to Lexington Road. \$886,000 Statewide Transportation Alternatives funds.	3.14	8.40	0	2,700
CASS	MO 7	4P3443	Bridge replacement and auxiliary lane extension at I-49 1.4 miles south of Rte. 2 and 0.9 mile north of 283rd Street. Project involves bridge A1496.	0.52	2.20	1	13,077
CASS	MO 7	KU0007	Pavement resurfacing from 0.2 mile west of I-49 to 0.3 mile east of Rte. B in Creighton.	18.05	72.74	0	15,078
CASS	RT C	4\$3433	Upgrade intersection and add turn lanes from Legend Lane to the south intersection of Peculiar Drive in Peculiar. \$300,000 STBG-Urban and \$597,000 Peculiar funds.	0.44	0.87	0	2,555
CLAY	US 169	4P3295	Improve sight distance and drainage and add turn lanes at 188th Street.	0.15	0.31	0	2,370
CLAY	MO 210	4S3414	Pavement resurfacing from I-435 to 0.3 mile west of Rte. 291.	5.89	24.64	0	4,262
CLAY	MO 210	4\$3337	Pavement resurfacing and add guardrail from west of Rte. 291 to Ray County line.	12.04	29.01	0	5,482

Kansas City District

County	Route	Job Number	Description	<u>Length</u>	<u>Lane</u> <u>Miles</u>	<u>Number of</u> <u>Bridges</u>	<u>Est Total</u> <u>Cost</u> (\$1000)
CLAY	MO 210	4S3350	Pavement resurfacing from I-29 to west of I-435.	3.69	19.15	0	3,967
CLAY	MO 269	453487	Bridge rehabilitation over the Missouri River from Riverboat Drive to West Access Road. Project involves bridge A5817.	0.84	3.36	1	2,747
CLAY	IS 29	4I3458B	Bridge rehabilitation over Guinotte Avenue, 0.4 mile south of Missouri River and 0.7 mile north of Rte. 24, and over Bedford Avenue, 1.0 mile south of Rte. 210 and 0.5 mile north of Missouri River. Project involves bridges L0788 and L0789.	0.60	3.88	2	2,336
CLAY	IS 35	KU0013	Bridge deck sealing at various locations in the urban Kansas City District.	0.44	1.91	1	555
CLAY	IS 35	KU0008	Concrete pavement repair from Clinton County line to Fishing Creek.	8.21	34.86	0	6,428
CLAY	IS 435	413334	Pavement resurfacing from northeast 108th Street to Rte. 69.	6.16	34.01	0	7,387
CLAY	IS 435	413335	Pavement resurfacing from Cookingham Drive to 108th Street.	6.58	29.61	0	8,197
CLAY	IS 435	KU0005	Repair Slides on southbound at 53rd Street, southbound I-29 north of Rte. U, southbound I-29 north of truck parking area and northbound I-29 north of Rte. 273.	4.44	10.34	0	2,373
CLAY	MO 92	4P3323C	Replace box culvert 0.1 mile west of Cordell Road between Excelsior Springs and Kearney.	0.04	0.08	0	327
CLAY	MO 92	4P3420	Pavement resurfacing, asphalt entrances and loop detector replacement from Nation Road to east side of Rte. 33. Upgrade pedestrian facilities to comply with the ADA Transition Plan on ramps at Rte. 33.	1.50	5.75	0	1,590

Kansas City District

<u>County</u>	<u>Route</u>	<u>Job</u> <u>Number</u>	Description	<u>Length</u>	<u>Lane</u> <u>Miles</u>	<u>Number of</u> <u>Bridges</u>	<u>Est Total</u> <u>Cost</u> (\$1000)
ASSET M	ANAGEN	JENT					
CLAY	CST NW BARRY RD	KU0225	Urgent bridge rehabilitation on the westbound bridge over Rte.169. Project includes bridge L0873.	0.04	0.27	1	498
JACKSON	US 24	4P3409	Pavement resurfacing, guardrail upgrades and adding rumblestripes from Rte. 7 to Lafayette County line near Napoleon.	11.92	44.30	0	5,023
JACKSON	US 24	4S3405	Add turn lanes, improve signage, upgrade pedestrian facilities to comply with the ADA Transition Plan, upgrade drainage, replace signals and access management from Sterling Avenue to River Boulevard. \$2,793,000 Open Container funds.	0.96	4.05	0	6,829
JACKSON	US 24	4S3405B	Add intersection turn lane and bicycle/pedestrian facilities from River Boulevard to Rte. 291. \$4,491,000 Cost Share, \$3,435,332 STBG-Urban and \$1,680,833 Independence funds.	2.92	12.61	0	10,370
JACKSON	MO 291	4P3404	Pavement resurfacing from Rte. 78 to 39th Street.	2.25	11.53	0	3,494
JACKSON	MO 350	4\$3339	Add turn lanes, pedestrian crosswalks and signals from Laurel Avenue to Westridge Road.	2.58	10.55	0	1,290
JACKSON	MO 350	4S3410	Pavement resurfacing from 63rd Street to 0.7 mile west of Colbern Road.	5.67	23.20	0	8,800
JACKSON	IS 435	413451	Bridge replacement over 87th Street, 1.1 miles north of Rte. W and 2.2 miles south of Gregory Boulevard. Project involves bridge A1642.	0.20	1.20	2	6,899
JACKSON	IS 435	4P3468	Bridge rehabilitation at various locations within the urban Kansas City District. Project involves bridges A1667, A1674, A1268 and L0232.	0.25	1.66	6	2,691
JACKSON	IS 49	KU0158	Replace sign truss 0.3 mile south of Longview Road and 0.3 mile north of Blue Ridge Boulevard.	0.00	0.01	0	310

Kansas City District

<u>County</u>	<u>Route</u>	<u>Job</u> <u>Number</u> IENT	Description	<u>Length</u>	<u>Lane</u> <u>Miles</u>	<u>Number of</u> <u>Bridges</u>	<u>Est Total</u> <u>Cost</u> (\$1000)
JACKSON	MO 7	453348	Pavement resurfacing from Rte. 24 to Pink Hill Road.	6.19	15.29	0	2,572
JACKSON	MO 7	4\$3429	Pavement resurfacing from Pink Hill Road to Victor Road.	3.32	17.59	0	3,421
JACKSON	IS 70	413288	Bridge replacement at Rte. AA and Rte. BB, 4 miles east of Rte. 7 and 3.8 miles west of Rte. F. Project involves twin bridges L0984.	0.30	1.41	2	7,556
JACKSON	CST BLUE RIDGE BLVD	413024	Bridge replacement over I-70 in Independence. Project involves bridge L0997.	0.15	0.31	1	2,710
JACKSON	CST BLUE RIDGE BLVD	4I3024B	Modify interchange configuration over I-70 in Independence.	0.08	0.16	0	12,584
JACKSON	RP IS670E TO IS70W	4S3383B	Bridge rehabilitation at various locations in the urban Kansas City District. Project involves bridges A0805, A1111, A1112, A1124, A4151, A5164 and A7646.	0.04	0.10	7	2,868
JACKSON	CST PITTMAN RD	KU0133	Drainage upgrade from 41st Street to 42nd Street.	0.14	0.27	0	341
JACKSON	CST PROSPECT AVE	453374	Bridge replacement over I-70, 0.1 mile south of 13th Street and 0.1 mile north of Truman Road. Project involves bridge A0291.	0.08	0.17	1	11,137
JACKSON	RT V	4\$3351	Pavement resurfacing from Rte. 40 to Rte. 350.	5.16	11.22	0	2,294
JACKSON	RP WYOMING ST TO IS670E	413486	Bridge rehabilitation on ramp from Wyoming Street to I-670 eastbound. Project involves bridge A3139.	0.31	0.31	1	1,656

Kansas City District

<u>County</u>	<u>Route</u>	<u>Job</u> <u>Number</u>	Description	<u>Length</u>	<u>Lane</u> <u>Miles</u>	<u>Number of</u> <u>Bridges</u>	<u>Est Total</u> <u>Cost</u> (\$1000)
ASSET MA	ASSET MANAGEMENT						
JOHNSON	MO 2	3S3156	Bridge replacement, guardrail and grading over Mineral Creek 2.3 miles east of Rte. 13 and 0.5 mile west of Lee Street in Leeton. Project involves bridge G0095.	0.12	0.24	1	903
JOHNSON	MO 23	3P3085E	Add lighting and replace signage at Rte. D.	0.18	0.35	0	188
JOHNSON	MO 23	3S3076	Add turn lane at Whiteman Air Force Base entrance at Spirit Boulevard.	0.18	0.18	0	541
JOHNSON	US 50	3P3095	Bridge rehabilitation over Union Pacific Railroad 1.2 miles east of Rte. 23 and 0.5 mile west of Rte. D. Project involves bridge L0801.	0.16	0.16	1	3,160
JOHNSON	RT WW	3S3173	Bridge replacement over Muddy Creek 0.7 mile east of Rte. 23 and 0.5 mile west of 1101 Road. Project involves bridge N0944.	0.06	0.12	1	1,340
LAFAYETTE	MO 13	3P3118E	Signal improvements from Fairground Avenue to Rte. FF. \$210,000 Open Container funds.	0.64	1.35	0	243
LAFAYETTE	MO 13	KR0141	Pavement resurfacing, guardrail upgrades and replace existing rumblestripes from Burns School Road to Rte. 20.	5.27	10.54	0	2,369
LAFAYETTE	N OR 70	4S3394	Pavement resurfacing on disconnected sections of westbound and eastbound I-70 outer roads from 0.7 mile east of Salem Street to Rte. Y.	30.11	60.17	0	5,467
LAFAYETTE	RT AA	3S3121	Bridge replacement over Branch to City Lake between Airport Road and Country Club Road. Project involves bridge Z0997.	0.08	0.16	1	1,048
LAFAYETTE	RT T	3\$3174	Bridge replacement over I-70, 3.5 miles east of Higginsville. Project involves bridge A0099.	0.06	0.12	1	3,469

Kansas City District

<u>County</u>	<u>Route</u>	<u>Job</u> <u>Number</u>	Description	<u>Length</u>	<u>Lane</u> <u>Miles</u>	<u>Number of</u> <u>Bridges</u>	<u>Est Total</u> <u>Cost</u> (\$1000)
ASSET MA	ANAGEN	/ENT					
PETTIS	MO 127	3S3154	Bridge replacement over Basin Fork Creek 0.6 mile south of Dove Road and 0.7 mile north of Chaney Road. Project involves bridge X0439.	0.40	0.80	1	1,034
PETTIS	MO 52	3P3164	Bridge replacement over South Flat Creek 0.1 mile east of Bennet Road and 1 mile west of Rte. E. Project involves bridge H0881.	1.12	1.24	1	1,299
PLATTE	IS 29	413450	Bridge replacement over NW 72nd Street. Project involves bridge A1595.	0.72	4.62	2	10,465
PLATTE	MO 45	4P3460	Pavement resurfacing from Buchanan County line to Rte. 273.	13.67	27.50	0	5,580
PLATTE	MO 45	4P3460B	Pavement resurfacing and replacement from Rte. 273 to Moore's Ferry Road.	12.18	24.43	0	14,218
PLATTE	MO 92	4P3329	Payment to KDOT for bridge rehabilitation at Leavenworth (Missouri River bridge on Rte. 92). Project involves twin bridges K0941.	0.20	0.40	1	4,005
RAY	MO 10	3P3198	Bridge replacement over Crooked River, 0.8 mile east of Quarry Road and 0.2 mile west of West 118th Street. Project involves bridge G0949.	0.04	0.08	1	1,837
RAY	MO 210	3S3166	Pavement resurfacing from Clay County line to 0.3 mile west of Pendleton Road.	2.88	5.77	0	1,308
GRAY	/rter	KR0228	Pavement resurfacing on Rte. EE, Rte. HH, Rte. H, Rte. FF, Rte. V, Rte. BB, Rte. CC, Rte. Z and Rte. OO; Potential pavement resurfacing on Rte. W.	34.84	69.68	0	5,353
SALINE	MO 127	353163	Bridge replacement over Robertson Creek 0.3 mile south of 257th and 1 mile north of 245th Road. Project involves bridge T0068.	0.10	0.12	1	1,296

Kansas City District

<u>County</u>	<u>Route</u>	<u>Job</u> <u>Number</u>	Description	<u>Length</u>	<u>Lane</u> <u>Miles</u>	<u>Number of</u> <u>Bridges</u>	<u>Est Total</u> <u>Cost</u> (\$1000)
ASSET MA	ANAGEN	VENT					
SALINE	US 65	3P3112	Pavement resurfacing, upgrade pedestrian facilities to comply with the ADA Transition Plan, upgrade guardrails and pavement repair from east of Rte. 24 to Rte. 240 in Marshall.	17.19	34.75	0	6,646
SALINE	US 65	3P3168	Add intersection turn lane at Morrow Street in Marshall. \$549,000 Open Container funds.	0.33	0.66	0	715
SALINE	US 65	3P3112B	Upgrading pedestrian facilities to comply with the ADA Transition Plan at two locations from Pine Street to Rose Street in Malta Bend and from 0.1 mile east of Crescent Drive to 0.1 mile west of Murray Avenue. \$299,000 Statewide Transportation Alternatives funds.	0.48	1.05	0	556
SALINE	US 65	3P3182	Pavement resurfacing, upgrade pedestrian facilities to comply with the ADA Transition Plan, upgrade guardrails, upgrade signals and pavement repair from Rte. 240 to 0.3 mile north of Bus. 65 in Marshall.	3.66	7.99	0	2,322
SALINE	RT EE	3\$3155	Bridge replacement over Salt Branch Creek, 1.4 miles south of 230th Road and 0.7 mile north of Rte. 20. Project involves bridge N0100.	0.09	0.18	1	1,065
SALINE	RT K	353123	Bridge replacement and ramp redesign over I-70, 0.1 mile south of 126th Road off of Rte EE. Project involves bridge A0128.	0.20	0.20	1	3,597
VARIOUS	Various	313103	Job Order Contracting for guard cable and guardrail repair at various locations in the rural Kansas City District.	0.00	0.00	0	2,039
VARIOUS	Various	3P3202	Upgrade pedestrian facilities to comply with the ADA Transition Plan at various locations in the rural Kansas City District. \$523,000 Statewide Transportation Alternatives funds.	0.00	0.00	0	903
VARIOUS	Various	4P3402	Replace signage at various locations in the urban Kansas City District.	0.00	0.00	0	1,205
VARIOUS	Various	KR0119	Job Order Contracting for asphalt pavement repair in the rural Kansas City District.	0.00	0.00	0	1,100

Kansas City District

		Job			<u>Lane</u>	<u>Number of</u>	Est Total
<u>County</u>	<u>Route</u>	<u>Number</u>	Description	<u>Length</u>	<u>Miles</u>	<u>Bridges</u>	<u>Cost</u> (\$1000)
ASSET M	ANAGEI	MENT					
VARIOUS	Various	KU0048	Upgrade lighting, high-mast luminaires, street lighting and underpass luminaires with LED lighting.	0.00	0.00	0	5,500
VARIOUS	Various	KU0051	Striping replacement at various locations in Jackson and Clay Counties.	0.00	0.00	0	325
ASSET MAN	AGEMENT	Projects	72		691.77	42	270,896

Kansas City District

<u>County</u>	Route	Job Number	Description	<u>Length</u>	<u>Lane</u> <u>Miles</u>	<u>Number of</u> <u>Bridges</u>	<u>Est Total</u> <u>Cost</u> (\$1000)
ASSET M	ANAGEN	VIENI					
CASS	MO 2	KU0049	Pavement resurfacing from Independence Street to Rte. ZZ.	14.30	28.61	0	3,210
CASS	MO 291	4P3488	Add roundabout at Rte. 58 south junction. \$2,106,000 Open Container funds.	0.15	0.38	0	3,130
CASS	MO 58	4P3268D	Upgrade pedestrian facilities to comply with the ADA Transition Plan at various locations in Cass County. \$731,000 Statewide Transportation Alternatives funds.	4.19	11.26	0	3,143
CASS	MO 7	KU0098	Bridge replacement over Big Creek 0.3 mile north of Raffurty Road and 0.9 mile south of First Street near Pleasant Hill. Project involves bridge L0023.	0.14	0.29	1	7,497
CASS	RT D	4\$3453	Bridge replacement over Coldwater Road, 0.1 mile south of East 319th Street and 0.3 mile north of 323rd Street. Project involves bridge A2568.	0.11	0.22	1	1,274
CASS	RT D	KU0045	Pavement resurfacing from Rte. 58 to Rte. Y.	9.60	19.21	0	1,173
CASS	RT D	KU0109	Bridge rehabilitation over Massey Creek, 0.9 mile south of 231st Street and 1.1 mile north of Rte. Y. Project involves bridge A2251.	0.05	0.10	1	1,345
CASS	RT VV	KU0044	Pavement resurfacing from Rte. 7 to Rte. E.	4.88	9.77	0	471
CASS	RT YY	KU0067	Pavement resurfacing from Rte. Y to Rte. C in Peculiar.	4.20	8.41	0	1,034
CLAY	MO 1	4\$3412	Pavement reconstruction, upgrade pedestrian facilities and upgrade signals from north of 72nd Street to north of NE 42nd Street.	3.77	18.52	0	21,084

Kansas City District

County	Route	<u>Job</u> <u>Number</u> ₩ENT	Description	<u>Length</u>	<u>Lane</u> <u>Miles</u>	<u>Number of</u> <u>Bridges</u>	<u>Est Total</u> <u>Cost</u> (\$1000)
CLAY	MO 1	KU0046	Pavement resurfacing from Rte. 152 to 72nd Street.	2.73	12.89	0	2,012
CLAY	MO 1	KU0096	Upgrade pedestrian facilities to comply with the ADA Transition Plan under I-35 from NE 43rd Street to NE 44th Street.	0.13	0.61	0	1,032
CLAY	MO 152	KU0052	Pavement resurfacing from Rte. 169 to Rte. 1.	2.29	9.84	0	1,780
CLAY	MO 152	KU0054	Pavement resurfacing from Rte. 1 to I-35.	4.46	21.75	0	3,337
CLAY	MO 152	KU0142	Payback to Kansas City for added bicycle/pedestrian overpass at Rte. 169. \$1,059,392 Cost Share funds.	0.34	1.66	0	1,074
CLAY	US 169	KU0039	Bridge rehabilitation over I-435 and NW Cookingham Drive, 1.3 miles north of NW Shoal Creek Parkway and 0.6 mile south of NW 124th Street. Project involves bridges A3333 and A3345.	5.90	13.17	2	2,901
CLAY	US 169	KU0099	Bridge replacement over BNSF Railway 2.7 miles north of Harlem Road and 0.6 mile south of Rte. 9. Project involves bridge A4642.	0.38	0.75	1	15,239
CLAY	US 169	KU0064	Pavement resurfacing from I-29 to the Buck O'Neil Bridge.	4.51	19.46	0	3,903
CLAY	MO 210	KU0111	Bridge rehabilitation over Rte. 269, 0.8 mile east of Walker Road and 0.8 mile west of N Brighton Avenue. Project involves bridges A2175 and A2176.	0.33	1.35	2	9,053
CLAY	IS 29	413458	Bridge replacement over Guinotte Avenue 0.4 mile south of Missouri River and 0.7 mile north of Rte. 24 and over Bedford Avenue 1 mile south of Rte. 210 and 0.5 mile north of Missouri River. Project involves bridges L0788 and L0789.	0.59	3.94	2	39,233

Kansas City District

<u>County</u>	<u>Route</u>	<u>Job</u> <u>Number</u>	Description	<u>Length</u>	<u>Lane</u> <u>Miles</u>	<u>Number of</u> <u>Bridges</u>	<u>Est Total</u> <u>Cost</u> (\$1000)
ASSET N	IANAGE	VIENT					
CLAY	IS 29	KU0059	Pavement resurfacing from 0.2 mile north of Parvin Road to Rte. 210.	1.33	8.09	0	2,407
CLAY	IS 29	KU0061	Bridge rehabilitation over Parvin Road 0.7 mile north of Rte. 1 and 1.5 miles south of Rte. 210. Project involves bridges L0659 and L0660.	0.32	1.78	2	9,636
CLAY	MO 291	KU0125	Bridge rehabilitation over Union Pacific Railroad 1.2 miles north of Ruth Ewing Road and 0.2 mile south of Leonard Street. Project involves bridge A2503.	0.07	0.14	1	1,977
CLAY	MO 291	KU0117	Upgrade signals at Flintlock Road.	0.03	0.13	0	236
CLAY	MO 291	KU0121	Add signal and westbound turn lane at North Sherman Road.	0.02	0.07	0	425
CLAY	MO 33	KU0035	Pavement resurfacing from Rte. PP to Rte. 69.	13.11	27.70	0	2,711
CLAY	IS 35	KU0073	Pavement and shoulder resurfacing from bridge over Pleasant Valley Road to the I-29/I-35 split. Includes ramps at Antioch Road, Chouteau Trafficway, Winn Road and Rte. 69.	5.80	25.12	0	5,725
CLAY	IS 35	KU0060	Pavement resurfacing from 1.6 miles north of 128th Street to Pleasant Valley Road.	9.56	39.78	0	7,229
CLAY	IS 435	KU0030	Pavement resurfacing from Rte. 69 to the Missouri River.	2.94	18.01	0	6,603
CLAY	US 69	KU0055	Add roundabout at Rte. D in Lawson.	0.08	0.16	0	2,244

Kansas City District

<u>County</u>	<u>Route</u>	<u>Job</u> <u>Number</u>	Description	<u>Length</u>	<u>Lane</u> <u>Miles</u>	<u>Number of</u> <u>Bridges</u>	<u>Est Total</u> <u>Cost</u> (\$1000)
ASSET M	IANAGEN	IENT					
CLAY	US 69	KU0097	Upgrade sidewalks from Agnes Avenue to North Cleveland Avenue.	0.51	2.54	0	898
CLAY	US 69	4P3465	Remove the pedestrian bridge and upgrade pedestrian facilities to comply with the ADA Transition Plan from Park Avenue to Randolph Road.	0.80	3.72	0	873
CLAY	US 69	4S3413	Pavement resurfacing from Rte. 92 to McCleary Road.	3.18	8.63	0	2,010
CLAY	MO 9	KU0031	Pavement resurfacing on the southbound lane from North Oak Trafficway to Brookfield Sub.	1.95	5.84	0	683
CLAY	RT A	KU0070	Pavement resurfacing from Rte. 92 to Liberty city limits.	5.56	11.12	0	963
CLAY	CST BRYANT ST	KU0123	Bridge rehabilitation over I-35, 0.3 mile east of Poe Street and 0.5 mile west of I-435. Project involves bridge L0756.	0.03	0.06	1	2,543
CLAY	RT DD	KU0071	Pavement resurfacing from Litton Way to Rte. 92.	1.73	3.47	0	429
CLAY	RP IS29S TO IS35N	KU0025	Bridge rehabilitation over I-35, 0.2 mile south of Davidson Road and 0.5 mile west of Rte. 1. Project involves bridge A1763.	0.00	0.16	1	11,245
CLAY	RT N	4S3367	Pavement resurfacing from Seybold Road to Rte. 210.	5.60	11.20	0	925
JACKSON	MO 12	4P3268G	Upgrade pedestrian facilities to comply with the ADA Transition Plan from Arlington to Spring Street. \$299,000 Statewide Transportation Alternatives funds.	2.40	9.82	0	2,197

Kansas City District

<u>County</u>	<u>Route</u>	<u>Job</u> <u>Number</u>	Description	<u>Length</u>	<u>Lane</u> <u>Miles</u>	<u>Number of</u> <u>Bridges</u>	<u>Est Total</u> <u>Cost</u> (\$1000)
ASSET M	ANAGE	VENT					
JACKSON	MO 150	KU0043	Pavement resurfacing from Rte. 291 to Rte. E.	11.80	25.03	0	2,592
JACKSON	MO 150	KU0140	Bridge rehabilitation over Blue River 0.1 mile south of Wyandotte Street in Martin City. Project involves bridges A5495 and A5496.	0.08	0.42	2	7,305
JACKSON	MO 210	KU0132	Upgrade signals at Rte. 291.	0.15	0.66	0	599
JACKSON	US 24	KU0040	Bridge rehabilitation over Fire Prairie Creek and Drainage Ditch from 0.3 mile west of Schuster Road to 0.4 mile east of Burnley Road. Project involves bridges A2721, A2722, A2723 and A2724.	3.70	8.09	5	1,292
JACKSON	US 24	KU0038	Bridge rehabilitation over Union Pacific Railroad 0.2 mile north of Lake City Buckner Road and 0.3 mile south of Old Lexington Road. Project involves bridge A2725.	0.10	0.19	1	1,376
JACKSON	MO 269	4\$3452	Pavement resurfacing from the Missouri River to Front Street.	0.80	3.24	0	558
JACKSON	MO 291	4P3196	Bridge replacement, rebuild pavement, add sidewalks and realign north ramp of interchange from SE 7th Terrace to SE Oldham Parkway. Project involves bridge A1748. \$10,705,407 Cost Share and \$4,595,665 Lee's Summit funds.	0.16	0.67	1	19,420
JACKSON	MO 291	4P3485	Bridge washing at various locations over the Missouri River in the urban Kansas City District. Project involves bridges L0568, A4757 and A7650.	1.42	5.63	1	168
JACKSON	MO 291	KU0065	Pavement resurfacing from 0.7 mile south of Rte. 150 to Rte. 58.	2.75	5.66	0	2,211
JACKSON	MO 291	KU0130	Upgrade signal and turn lane extension from Rte. 78 to Hidden Valley Road.	0.08	0.57	0	514

Kansas City District

County	Route	Job Number	Description	<u>Length</u>	<u>Lane</u> <u>Miles</u>	<u>Number of</u> <u>Bridges</u>	<u>Est Total</u> <u>Cost</u> (\$1000)
ASSET IVIA	ANAGEI	VIEINI					
JACKSON	IS 35	KU0018	Pavement resurfacing from I-70 to Kansas State line.	2.82	17.45	0	3,561
JACKSON	US 40	4S3347	Pavement and shoulder replacement at the north side of Moore Street.	0.12	0.36	0	281
JACKSON	US 40	KU0066	Corridor improvements and signal upgrades from Cliff Avenue to Little Blue Parkway.	0.67	3.79	0	4,781
JACKSON	US 40	KU0074	Pavement resurfacing from Sterling Avenue to I-70 in Grain Valley.	14.04	55.37	0	11,008
JACKSON	IS 435	KU0036	Pavement resurfacing from Missouri River to Rte. 24.	3.38	21.14	0	4,003
JACKSON	IS 435	KU0062	Pavement resurfacing from Rte. 24 to Rte. 78.	1.74	11.80	0	3,452
JACKSON	IS 470	KU0020	Pavement resurfacing from Hickman Mills Drive to Raytown Road.	4.08	28.03	0	3,322
JACKSON	IS 470	KU0115	Drainage and pavement repair at Rte. 291.	0.17	0.46	0	451
JACKSON	IS 49	413494	Bridge rehabilitation over Little Blue River 0.6 mile north of 155th Street and 0.6 mile south of Rte. 150. Project involves bridges L0530 and A0478.	0.14	0.12	2	4,582
JACKSON	IS 49	4P3268H	Upgrade pedestrian facilities to comply with the ADA Transition Plan at various locations in Kansas City and Grandview.	28.67	220.97	0	1,925

Kansas City District

County	Route	<u>Job</u> <u>Number</u> VENT	Description	<u>Length</u>	<u>Lane</u> <u>Miles</u>	<u>Number of</u> <u>Bridges</u>	<u>Est Total</u> <u>Cost</u> (\$1000)
JACKSON	IS 670	KU0029	Pavement resurfacing from the Belleview Overpass to Troost Avenue.	1.37	7.86	0	2,142
JACKSON	MO 7	4S3298B	Upgrade pedestrian facilities to comply with the ADA Transition Plan from Roanoke Drive to Pink Hill Road.	0.49	2.50	0	242
JACKSON	MO 7	4P3268I	Upgrade pedestrian facilities to comply with the ADA Transition Plan at various locations in Jackson County. \$1,373,000 Statewide Transportation Alternatives funds.	4.54	22.19	0	3,463
JACKSON	MO 7	4\$3408	Pavement resurfacing from 0.2 mile south of Colbern Road to Bird Street in Harrisonville.	21.51	45.98	0	7,468
JACKSON	IS 70	4I1486D	Bridge replacement, removal and rebuild pavement from Paseo to I-435. Potential Design-Build. Project includes various bridges in Jackson County. \$576,000 Open Container funds.	4.49	5.18	28	169,501
JACKSON	IS 70	4P3323B	Replace median barrier from Manchester Trafficway to Chrysler Street.	3.70	13.36	0	3,857
JACKSON	IS 70	KU0016	Bridge rehabilitation at 11th Street, 0.1 mile south of 10th Street and 0.1 mile north of 12th Street. Project involves bridge A0243.	0.09	0.46	2	8,185
JACKSON	IS 70	KU0114	Bridge rehabilitation over Rte. 40, 0.1 mile west of Blue Ridge Boulevard and bridge rehabilitation over Sterling Avenue, 0.7 mile east of Pittman Road. Project involves twin bridges L0973 and L0972. Potential Design-Build.	0.51	3.36	4	20,506
JACKSON	N OR 70	4\$3411	Pavement resurfacing from I-470 to Lafayette County line.	4.97	9.94	0	1,235
JACKSON	US 71	4S3490	Bridge rehabilitation over Rte. W (Bannister Road) 0.6 mile north of I-435 and 0.7 mile south of Blue River Road. Project involves bridges H0033, A2395 and twin bridges L0842.	0.71	3.57	4	12,680

Kansas City District

<u>County</u>	<u>Route</u>	<u>Job</u> <u>Number</u>	Description	<u>Length</u>	<u>Lane</u> <u>Miles</u>	<u>Number of</u> <u>Bridges</u>	<u>Est Total</u> <u>Cost</u> (\$1000)
ASSET M	ANAGEN	1ENT					
JACKSON	MO 78	4P3268F	Upgrade pedestrian facilities to comply with the ADA Transition Plan from Maywood Street to Redwood Avenue. \$927,000 Statewide Transportation Alternatives funds.	4.56	22.83	0	1,676
JACKSON	MO 78	KU0042	Pavement resurfacing from I-435 to Rte. 291.	6.02	29.29	0	5,235
JACKSON	RT E	KU0069	Pavement resurfacing from Rte. 50 to Rte. KK.	2.05	4.10	0	303
JACKSON	RT F	KU0110	Bridge replacement over Phillips Creek, 0.5 mile north of Zumait Road and 0.5 mile south of Cline Road. Project involves culvert Y0024.	0.06	0.12	1	1,446
JACKSON	RT FF	4\$3361	Pavement resurfacing from Rte. 7 to Webb Road, excluding Rte. BB.	9.30	18.60	0	1,492
JACKSON	CST HOLMES ST	KU0024	Bridge replacement over I-670, 0.1 mile north of Truman Road and 0.1 mile south of 13th Street. Project involves bridge A0825.	0.61	0.12	1	7,599
JACKSON	CRD LEFHOLZ RD	KU0127	Bridge rehabilitation over I-70 south of McQuerry Road and north of Old US Highway 40. Project involves bridge R0135.	0.10	0.21	1	2,754
JACKSON	CST LITTLE BLUE PKWY	KU0033	Bridge rehabilitation, widen interchange ramps and upgrade signals at I-70 in Independence. Project involves bridge A5726.	0.18	0.95	1	1,504
JACKSON	RP STADIUM DR TO IS435S	413501	Bridge rehabilitation over Raytown Road 1 mile north of Sni A Bar Road and 0.4 mile south of Stadium Boulevard. Project involves bridges A2852 and A2853.	0.13	0.33	2	1,735
JACKSON	Various	4P3268	Upgrade pedestrian facilities to comply with the ADA Transition Plan at various locations in the urban Kansas City district. \$20,000 Statewide Transportation Alternatives funds.	0.00	0.00	0	2,325

Kansas City District

County	Route	Job Number	Description	<u>Length</u>	<u>Lane</u> <u>Miles</u>	<u>Number of</u> <u>Bridges</u>	<u>Est Total</u> <u>Cost</u> (\$1000)
ASSET IVI	ANAGEN						
JACKSON	Various	KU0116	Lighting improvements at various locations in Jackson County.	0.00	0.00	0	1,158
JACKSON	CST W 14TH ST	KU0129	Bridge replacement over I-35, 0.1 mile west of Pennsylvania Avenue and 0.1 mile east of W 13th Street. Project involves bridge A1122.	0.08	0.16	1	4,450
JOHNSON	MO 13	KR0084	Pavement resurfacing from Rte. 13 to Henry County line.	10.28	20.72	0	2,887
JOHNSON	MO 13	3P3109	Add turn lanes, grading and drainage at the intersection of Rte. E.	0.23	0.46	0	529
JOHNSON	MO 13	KR0126	Intersection improvements at Rte. 2.	0.16	0.43	0	1,920
JOHNSON	MO 23	KR0090	Pavement resurfacing, upgrade signal and add turn lanes from Rte. 50 to Rte. DD.	1.90	4.09	0	1,040
JOHNSON	US 50	KR0101	Bridge rehabilitation over Blackwater Creek and bridge replacement over Butchers Branch, 0.4 mile east of County Road 671 and 1.4 mile west of County Road NW 601. Project involves bridges A1175 and A1176.	0.74	2.97	2	5,530
JOHNSON	US 50	KR0104	Bridge rehabilitation over South Fork Blackwater River 1 mile west of County Road NW 1601 and 0.1 mile east of Rte. Z. Project involves bridge A1223.	0.07	0.28	1	2,833
JOHNSON	US 50	KR0107	Bridge rehabilitation over Devils Branch and Post Oak Creek, 0.6 mile west of County Road 105 and 0.7 mile east of County Road NW 191. Project involves bridges A1042 and A1043.	0.74	2.95	2	3,180
JOHNSON	US 50	KR0134	Intersection improvements at 1601st Street. \$527,000 Open Container funds.	1.05	4.37	0	2,701

Kansas City District

<u>County</u>	<u>Route</u>	<u>Job</u> <u>Number</u>	Description	<u>Length</u>	<u>Lane</u> <u>Miles</u>	<u>Number of</u> <u>Bridges</u>	<u>Est Total</u> <u>Cost</u> (\$1000)
ASSET MA	ANAGE	VENT					
JOHNSON	US 50	KR0136	Add J-turns from 0.7 mile east of Rte. 58 and 0.2 mile east of NW 121st Road.	3.24	12.96	0	9,101
JOHNSON	US 50	KR0137	Intersection improvements at Bus. 50.	0.64	2.56	0	1,685
JOHNSON	US 50	KR0102	Bridge rehabilitation over Clear Creek, 1.3 miles west of Rte. 23 and 0.9 mile east of 175th Street. Project involves bridge L0901.	0.20	0.40	1	967
LAFAYETTE	MO 13	3P3085H	Add signals to interchange ramps at I-70. \$780,000 Open Container funds.	0.08	0.23	0	968
LAFAYETTE	MO 13	4P2333	Pavement resurfacing and add turn lanes from north of NW 435 Road to 0.5 mile south of I-70.	12.03	24.08	0	22,749
LAFAYETTE	MO 13	KR0124	Upgrade signal interconnect in Lafayette and Ray Counties including Rte. 224.	12.71	15.18	0	443
LAFAYETTE	MO 131	313075	Bridge replacement, rebuild pavement and add roundabout from I-70 to 0.5 mile west of Rte. 131 on the south outer road of I-70 in Odessa. Potential Design-Build project. Project involves bridge A0057. \$1,111,000 Open Container funds.	0.56	0.68	1	25,149
LAFAYETTE	MO 20	KR0079	Pavement resurfacing from Rte. W to Rte. EE in Saline County.	12.07	24.14	0	2,193
LAFAYETTE	MO 20	KR0153	Pavement resurfacing from Rte. 213 to Rte. W.	9.96	19.92	0	1,399
LAFAYETTE	US 24	KR0105	Bridge rehabilitation over Tabo Creek, 1.1 miles east of Northrup Road and 0.4 mile west of Garr Road. Project involves bridge A2850.	0.68	1.37	1	2,131

Kansas City District

<u>County</u>	<u>Route</u>	<u>Job</u> <u>Number</u>	Description	<u>Length</u>	<u>Lane</u> <u>Miles</u>	<u>Number of</u> <u>Bridges</u>	<u>Est Total</u> <u>Cost</u> (\$1000)
ASSET MA	ANAGE	MENT					
LAFAYETTE	IS 70	KR0092	Pavement resurfacing, upgrade guardrail, repair slides and permanent aggregate edge treatment from Rte. 13 to Rte. Y.	13.24	27.08	0	4,915
LAFAYETTE	IS 70	4I3365B	Pavement resurfacing, upgrade guardrail and shoulders westbound from Rte. Y to Rte. 13.	13.24	27.02	0	5,286
LAFAYETTE	IS 70	KR0100	Bridge rehabilitation over Horseshoe Creek, 1.3 miles east of Rte. H and 1.9 mile west of Rte. D. Project involves bridges A0163 and A0164.	0.22	0.44	2	2,226
LAFAYETTE	RT Y	3S3162	Bridge replacement over I-70 0.5 mile east of Alexander Road and 1 mile west of Amber Road. Project involves bridge A0120.	0.12	0.26	1	4,040
PETTIS	US 50	3P3205	Bridge rehabilitation, pavement resurfacing and upgrade guardrails over Muddy Creek 0.5 mile east of Rte. MM and 1.7 miles west of Main Street. Project involves bridge A2663.	0.66	2.90	2	4,552
PETTIS	US 65	3P3203	Bridge rehabilitation, joint repair, guardrail, and pavement resurfacing over Muddy Creek, 0.2 mile north of John Road and 0.3 mile north of Smelser Road. Project involves bridges A3039 and A3040.	2.28	2.28	2	2,709
PETTIS	US 65	3P3206	Bridge rehabilitation over Turkey Creek, 0.1 mile south of John Road and 1.2 miles north of Smelser Road. Project involves bridges A0808 and A3039.	0.20	0.82	2	1,948
PETTIS	RT M	3S3204	Bridge replacement over Lake Creek, 0.1 mile south of Rte. V and 0.6 mile north of Echo Road. Project involves bridge X0340.	0.20	0.40	1	1,350
PLATTE	MO 152	KU0050	Pavement resurfacing from I-29 to Rte. 169.	4.15	18.74	0	4,544
PLATTE	MO 273	KU0009	Signalize intersection and add intersection turn lanes at Rte. 371.	0.11	0.26	0	691

Kansas City District

<u>County</u>	<u>Route</u>	Job <u>Number</u> VENT	Description	<u>Length</u>	<u>Lane</u> <u>Miles</u>	<u>Number of</u> <u>Bridges</u>	<u>Est Total</u> <u>Cost</u> (\$1000)
PLATTE	MO 273	KU0041	Pavement resurfacing and guardrail replacement Rte. 45 to Rte. 371.	4.48	9.09	0	1,483
PLATTE	IS 29	KU0017	Pavement resurfacing from 0.8 mile south of Mexico Avenue to Rte. 69.	12.23	77.99	0	15,586
PLATTE	IS 29	KU0072	Pavement resurfacing from Rte. 273 to 0.8 mile south of Mexico Avenue.	6.78	34.17	0	8,043
PLATTE	MO 371	4S3349	Pavement resurfacing from Rte. 273 to the Buchanan County line.	10.82	24.64	0	2,962
PLATTE	IS 435	413474	Payment to KDOT for column repair on I-435 from 0.16 mile south of Northwest River Road and 1.17 miles north of Wolcott Drive. Project involves twin bridges A3289.	0.53	3.15	2	101
PLATTE	MO 45	KU0120	Add southbound left turn lane at Jones-Meyer Road.	0.34	0.12	0	739
PLATTE	IS 635	4P3268E	Upgrade pedestrian facilities to comply with the ADA Transition Plan at various locations in Clay and Platte County. \$1,353,000 Statewide Transportation Alternatives funds.	17.35	71.47	0	2,348
PLATTE	IS 635	KU0095	Scour mitigation and bridge repair over the Missouri River. Project involves bridge A1800.	0.19	0.58	1	2,669
PLATTE	MO 9	4S3496	Bridge rehabilitation over NW Briarcliff Parkway 0.3 mile north of Rte. 169 and 0.6 mile south of Riverway Boulevard. Project involves twin bridges A2020.	0.52	2.22	2	2,490
PLATTE	MO 9	4S3497	Bridge rehabilitation over Riverway Boulevard 0.8 mile north of NW Briarcliff Parkway and 0.7 mile south of I-635. Project involves twin bridges A2019.	0.07	0.28	2	2,181

Kansas City District

<u>County</u>	<u>Route</u>	<u>Job</u> <u>Number</u>	Description	<u>Length</u>	<u>Lane</u> <u>Miles</u>	<u>Number of</u> <u>Bridges</u>	<u>Est Total</u> <u>Cost</u> (\$1000)
ASSET N	IANAGEN	1ENT					
PLATTE	MO 9	4S3498	Bridge rehabilitation over Line Creek 0.2 mile north of Riverway Boulevard and 0.4 mile south of I-635. Project involves twin bridges A2029.	0.24	1.01	2	4,428
PLATTE	MO 92	KU0056	Pavement resurfacing from Rte. 273 to Rte. DD.	14.50	35.50	0	5,861
PLATTE	MO 92	KU0057	Rebuild pavement from Marshall Street to Kentucky Avenue.	1.00	4.89	0	7,670
PLATTE	RT B	4S3492	Bridge replacement over Grove Creek 0.1 mile north of Perrin Street and 0.1 mile south of Main Street. Project involves bridge R0247.	0.03	0.07	1	1,418
PLATTE	RT FF	KU0068	Pavement resurfacing from River Road to Rte. 9.	2.24	4.49	0	566
PLATTE	RT H	KU0135	Replace culverts north of Taulbee Road, 0.3 mile south of Taulbee Road and Rte. E 0.3 mile east of Skinner Lake Road.	0.01	0.01	0	1,069
PLATTE	RT HH	KU0128	Modify interchange configuration at I-29. Project involves bridge A7784.	0.12	0.25	1	11,579
PLATTE	CST NW COOKINGHAI DR	M 4S348	9 Bridge rehabilitation over I-435 1 mile west of Rte. 169 and 1 mile east of NW Robinhood Lane. Project involves bridge A3287.	0.20	0.94	1	12,197
PLATTE	CRD OLD PIKE RD	KU0053	Bridge replacement over I-29, 1.8 miles south of New Market Road and 1.4 miles north of Rte. U. Project involves bridge A0105.	0.21	0.42	1	2,648
PLATTE	RT Z	4S3454	Bridge replacement, guardrail and striping over Platte River, 1.4 mile east of Rte. F and 0.7 mile west of Sherwood Forest. Project involves bridge S0025.	0.27	0.54	1	6,818

Kansas City District

County	<u>Route</u>	Job Number	Description	<u>Length</u>	<u>Lane</u> <u>Miles</u>	<u>Number of</u> <u>Bridges</u>	<u>Est Total</u> <u>Cost</u> (\$1000)
PLATTE	RT Z	KU0047	Pavement resurfacing from I-29 to Clinton County line.	11.15	22.40	0	1,855
RAY	MO 10	KR0077	Pavement resurfacing and replace guardrail from Rte. C to Merrifield Lane.	8.42	18.37	0	3,633
RAY	MO 10	KR0078	Pavement resurfacing and replace guardrail from Merrifield Lane to Carroll County line.	8.30	16.60	0	2,783
RAY	MO 13	3P3108	Pavement resurfacing, guardrail and pavement repair from Caldwell County line to Black Diamond Street.	17.50	35.09	0	8,403
RAY	MO 13	3P3108B	Pavement resurfacing, pavement repair, sidewalks and ADA ramps from Black Diamond Street to Walmart Avenue.	1.31	5.80	0	730
RAY	RT T	3S3178	Bridge replacement over Panther Creek, 30 feet west of Triple Springs Road. Project involves bridge S0700.	0.08	0.17	1	1,195
RAY	RT Z	KR0103	Bridge replacement over Kinny Creek 0.6 mile south of Agnes Street and 0.3 mile north of Centennial Road. Project involves bridge A1773.	0.10	0.20	1	1,119
SALINE	US 65	KR0122	Upgrade signals from Rte. 20 (Arrow Street) to Fairground Road in Marshall.	1.78	4.11	0	412
SALINE	IS 70	4I3366B	Pavement resurfacing on the eastbound lanes from the bridge over Blackwater River to Cooper County line.	9.55	19.56	0	5,822
SALINE	IS 70	413366	Pavement resurfacing on the westbound from the bridge over Blackwater River to Cooper County line.	9.56	19.59	0	6,045

Kansas City District

County	Route	Job Number	Description	<u>Length</u>	<u>Lane</u> <u>Miles</u>	<u>Number of</u> <u>Bridges</u>	<u>Est Total</u> <u>Cost</u> (\$1000)
SALINE	RT E	KR0106	Bridge rehabilitation over Salt Fork Creek, 1.2 miles north of 170th Trail and 0.3 mile south of Mallard Trail. Project involves bridge R0545.	0.07	0.14	1	1,321
VARIOUS	Various	413174	Job Order Contracting for lighting repair at various locations in the urban Kansas City District.	0.00	0.00	0	2,581
VARIOUS	Various	413176	Job Order Contracting for bridge repairs at various locations in the urban Kansas City District.	0.00	0.00	1	1,665
VARIOUS	Various	4P3117	Job Order Contracting for fence repair at various locations in the urban Kansas City District.	0.00	0.00	0	231
VARIOUS	Various	4P3188	Job Order Contracting for concrete pavement repair at various major route locations in the urban Kansas City District.	0.00	0.00	0	2,096
VARIOUS	Various	4P3523	Job Order Contracting for asphalt pavement repair at various locations on major and interstate routes in the urban Kansas City District.	0.00	0.00	0	4,135
VARIOUS	Various	KR0138	Upgrade pedestrian facilities to comply with the ADA Transition Plan at various locations in the rural Kansas City District.	0.00	0.00	0	1,167
VARIOUS	Various	KR0139	Bridge painting at various locations in rural Kansas City District.	0.00	0.00	1	1,793
VARIOUS	Various	KR0163	Job Order Contracting for guard cable and guardrail repair at various locations in the rural Kansas City District.	0.00	0.00	0	2,157
VARIOUS	Various	KR0227	Job Order Contracting for concrete pavement repair at various major route and interstate locations in the rural Kansas City District.	0.00	0.00	0	2,242

Kansas City District

		Job			<u>Lane</u>	<u>Number of</u>	Est Total
<u>County</u>	<u>Route</u>	<u>Number</u>	Description	<u>Length</u>	<u>Miles</u>	<u>Bridges</u>	<u>Cost</u> (\$1000)
ASSET M	ANAGE	MENT					
VARIOUS	Various	KU0012	Bridge painting at various locations in urban Kansas City District.	0.00	0.00	1	2,384
VARIOUS	Various	KU0014	Signing improvements at various locations in the urban Kansas City District.	0.00	0.00	0	1,878
VARIOUS	Various	KU0034	Signing improvements at various locations in the urban Kansas City District.	0.00	0.00	0	1,942
VARIOUS	Various	KU0037	Signing improvements at various locations in the urban Kansas City District.	0.00	0.00	0	2,016
VARIOUS	Various	KU0063	Upgrade to flashing yellow arrow signal improvements at various locations in the urban Kansas City District.	0.00	0.00	0	1,182
VARIOUS	Various	KU0113	Upgrade attenuators at various locations in the urban Kansas City District.	0.00	0.00	0	1,167
VARIOUS	Various	KU0161	Job Order Contracting for guard cable and guardrail repair at various locations in the urban Kansas City District.	0.00	0.00	0	6,503
ASSET MAN	AGEMENT	Projects	157		1,592.33	110	800,220

Kansas City District

<u>County</u>	<u>Route</u>	<u>Job</u> <u>Number</u>	Description	Length	<u>Lane</u> <u>Miles</u>	<u>Number of</u> <u>Bridges</u>	<u>Est Total</u> <u>Cost</u> (\$1000)
CAPITAL	IMPRO	VEMENT					
CASS	IS 49	KU0028 Add lan	nes from 155th Street to North Cass Parkway in Belton.	4.65	20.72	0	71,142
CAPITAL IM	PROVEME	NT Projects	1		20.72	0	71,142

Fiscal Years 2023 - 2027

Totals Kansas City District

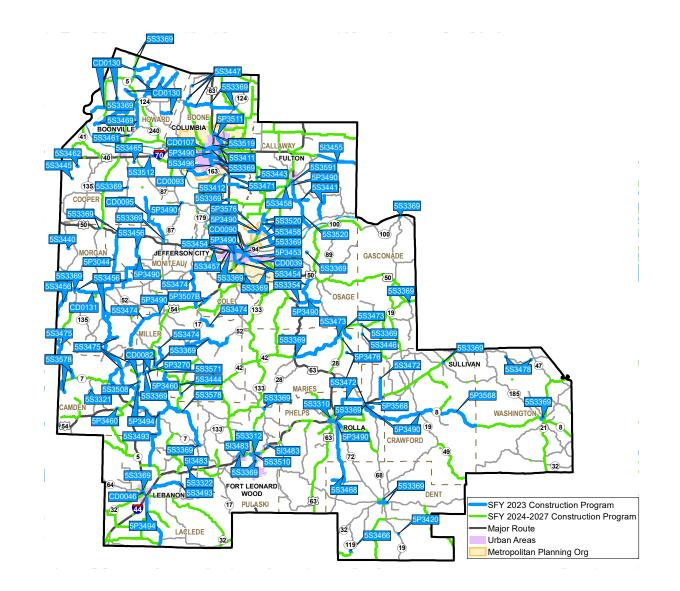
District	<u>Number of</u> <u>Projects</u>	Length	<u>Lane</u> <u>Miles</u>	<u>Number of</u> <u>Bridges</u>	<u>Est Total</u> <u>Cost(\$1000)</u>
KANSAS CITY	230	747.86	2,304.83	152	1,142,258
Other Projects*	16				28,322
Garvee Payments**	2				160,641
Totals	248				1,331,221

*Other projects are not considered Asset Management or Capital Improvement projects therefore included as total only. Other projects include such things as emergency response operations, Intelligent Transportation System (ITS) operations, and on-call work zone enforcement.

**GARVEE Payments are debt repayments for Safe and Sound, I-64 and Mississippi River Bridge. Includes programmed totals prior to fiscal year 2023.

CENTRAL DISTRICT

Contact Information





MoDOT Central District Office

1511 Missouri Blvd. Jefferson City, MO 65102

(573) 751-7687

District Engineer: Machelle Watkins

Central District

<u>County</u>	<u>Route</u>	<u>Job</u> <u>Number</u>	Description	<u>Length</u>	<u>Lane</u> <u>Miles</u>	<u>Number of</u> <u>Bridges</u>	<u>Est Total</u> <u>Cost</u> (\$1000)
ASSET M	ANAGE	MENT					
BOONE	MO 124	5\$3369	Upgrade pedestrian facilities to comply with the ADA Transition Plan and address nonstandard ADA facilities in various counties in the Central District. \$9,578,000 Statewide Transportation Alternatives funds.	72.88	225.03	0	21,310
BOONE	MO 163	5S3412	Bridge replacement over Bonne Femme Creek. Project involves bridge W0559.	0.16	0.32	1	1,156
BOONE	MO 163	5S3496	Pavement resurfacing from I-70 to Rte. K and add turn lanes at Southampton Drive and Corporate Lake Drive.	5.52	25.82	0	4,135
BOONE	US 63	5P3511	Pavement resurfacing from Rte. 763 to Rte. B.	3.60	12.72	0	5,401
BOONE	S OR 70	CD0107	Pavement resurfacing from Rte. 740 to Loop 70.	1.17	2.48	0	346
BOONE	MO 763	5\$3519	Pavement resurfacing from Big Bear Boulevard to Bus. 70, from Rte. 63 to Rte. VV and includes Bus. 70 from Sexton Road to Eastland Circle.	3.79	15.13	0	2,174
BOONE	RT AB	553471	Pavement resurfacing from Rte. 63 to end of state maintenance, Rte. H from Log Providence Road to end of state maintenance and Log Providence Road from end of state maintenance to Rte. H.	8.11	16.39	0	612
BOONE	RT F	5S3447	Bridge replacement over Coon Creek and rehabilitation over Perche Creek and Blaze Creek. Includes bridge rehabilitation on Rte. 124 over Grindstone Creek. Project involves bridges P0384, P0383, P0385 and A8673.	0.09	0.19	4	2,127
BOONE	RT K	CD0093	Pavement resurfacing from Rte. 163 to end of state maintenance.	7.22	14.44	0	862
CALLAWAY	BU 54	5\$3591	Payment to Fulton to construct turn lanes and pedestrian facilities from Collier Lane to Westminster Avenue. \$300,233 Cost Share funds.	0.20	0.40	0	310

Central District

<u>County</u>	<u>Route</u>	<u>Job</u> <u>Number</u>	Description	<u>Length</u>	<u>Lane</u> <u>Miles</u>	<u>Number of</u> <u>Bridges</u>	<u>Est Total</u> <u>Cost</u> (\$1000)
ASSET M	ANAGE	VIENI					
CALLAWAY	US 54	5P3576	Modify interchange configuration with addition of roundabout, turn lanes and pavement resurfacing at Simon Boulevard and Rte. OO.	0.79	3.11	0	3,410
CALLAWAY	US 63	5\$3458	Bridge rehabilitation over Rte. 54 includes Rte. 94, Rte. H and Rte. W. Project involves bridges A3508, A4635 and twin bridges A3539.	0.15	0.50	4	3,203
CALLAWAY	IS 70	513455	Pavement resurfacing and repair from 0.7 mile west of Rte. Z to Montgomery County line.	10.18	20.90	0	2,783
CALLAWAY	RT C	5\$3520	Pavement resurfacing from Bus. 54 to Rte. 94, Rte. AE from Rte. J to Rte. TT, Rte. TT from Rte. AE to end of state maintenance, Rte. OO from Rte. AA to end of state maintenance and Rte. AA from Rte. OO to Rte. 94.	35.51	71.50	0	3,042
CALLAWAY	RT CC	5S3441	Pavement resurfacing from Rte. O to Rte. 94 and Rte. AD from Rte. C to the end of state maintenance.	9.62	19.25	0	648
CALLAWAY	RT J	5S3443	Bridge rehabilitation over Millers Creek. Project involves bridge N0743.	0.08	0.15	1	800
CAMDEN	US 54	5P3270	Bridge rehabilitation over the Lake of the Ozarks. Project involves bridge J0832.	0.37	1.11	1	896
CAMDEN	US 54	5P3460	Bridge rehabilitation over Grand Glaize arm and over Niangua River. Project involves bridges A5310 and A5753.	0.57	1.20	2	1,551
CAMDEN	RT A	5\$3578	Pavement resurfacing from Rte. 54 to Rte. 7. Includes Rte. Z from Cable Ridge Road to Rte. 7 and Rte. NN from Rte. 7 to Green Ridge Road.	34.73	70.68	0	2,700
CAMDEN	RT BB	5S3493	Pavement resurfacing from Rte. 7 to Rte. F and Rte. MM from Pennington Drive to Rte. N.	23.10	46.19	0	1,597
		-					

Central District

<u>County</u>	<u>Route</u>	<u>Job</u> Number	Description	<u>Length</u>	<u>Lane</u> <u>Miles</u>	<u>Number of</u> <u>Bridges</u>	<u>Est Total</u> <u>Cost</u> (\$1000)
ASSET M	ANAGEN	IENT					
CAMDEN	RT F	5\$3475	Pavement preservation treatment from Rte. TT to end of state maintenance, Rte. FF from Rte. DD to end of state maintenance, Rte. P from Rte. 5 to end of state maintenance and Rte. TT from Rte. MM to end of state maintenance.	15.66	31.31	0	471
CAMDEN	RT J	553321	Bridge removal over the Niangua River. Project involves bridge S0391.	0.12	0.25	1	333
CAMDEN	RT KK	CD0082	Bridge deck sealing over Rte. 54. Includes Nichols Road, Case Road, Jeffries Road, Passover Road, East Osage Beach Parkway, Rte. 242, Rte. 42 East and Rte. 42 West. Project involves bridges A7697, A7696, A5742, A5743, A7321, A7360, A7409, A7359 and A7622.	0.34	1.17	9	794
COLE	MO 179	5\$3454	Pavement resurfacing from north of Truman Boulevard to Rte. B, Bus. 50 from Rte. 50 to Rte. 179, Rte. 50 from south of Truman Boulevard to west of Dix Road and east of Vetter Lane to 0.5 mile east of Moreau River.	13.59	57.34	0	6,440
COLE	BU 50	5P3490	Upgrade pedestrian facilities at various locations in Jefferson City, Columbia, Fulton, Holts Summit, Steelville, Eldon, Latham, Jamestown, Stover, Rich Fountain, Rolla and St. James.	5.91	11.26	0	2,008
COLE	US 50	5P3453	Pavement resurfacing and high friction surface treatment from 0.2 mile east of Vetter Lane to 0.3 mile west of Dix Road.	3.77	17.39	0	5,754
COLE	US 50	CD0039	Bridge rehabilitation over Moreau River. Project involves bridge A4351.	0.11	0.22	1	824
COLE	US 54	5P3507B	Add intersection turn lanes and J-turns at Clark Fork Road and Penny Hollow Lane.	2.32	10.62	0	3,827
COLE	US 54	CD0090	Pavement resurfacing from west of Stadium Drive to Missouri River bridge.	1.82	8.93	0	1,238
COLE	RP US50E TO US54E	5P3459	Bridge rehabilitation over Rte. 50. Project involves bridge A1419.	0.06	0.08	1	373

Central District

<u>County</u>	<u>Route</u>	<u>Job</u> <u>Number</u>	Description	<u>Length</u>	<u>Lane</u> <u>Miles</u>	<u>Number of</u> <u>Bridges</u>	<u>Est Total</u> <u>Cost</u> (\$1000)
ASSET N	IANAGEN	IENT					
COLE	CST W TRUMAN BLVD	5S3457	Bridge rehabilitation over Rte. 50 and Rte. D over Rte. 50. Project involves bridges A3978 and A4154.	0.18	0.43	2	1,257
COOPER	IS 70	CD0038	Signing replacements from Saline County line to Montgomery County line and I-44 from Webster County line to Franklin County line.	190.25	784.77	0	416
COOPER	IS 70	CD0080	Upgrade dynamic message signs in Cooper, Boone and Callaway Counties.	78.02	319.56	0	1,267
COOPER	IS 70	CD0083	Striping upgrades in Cooper, Boone and Callaway Counties.	78.03	319.61	0	757
COOPER	RT HH	553462	Bridge replacement over Brushy Creek. Project involves bridge N0401.	0.25	0.51	1	1,549
COOPER	RT N	5S3445	Bridge rehabilitation over Clear Creek. Project involves bridge R0560.	0.03	0.06	1	842
COOPER	RT O	CD0095	Pavement preservation treatment from Rte. J to Rte. 87.	13.16	26.32	0	405
COOPER	RT U	5\$3465	Bridge rehabilitation over Petitte Saline Creek. Project involves bridge N0983.	0.09	0.18	1	781
COOPER	CRD WOODLAND SCHOOL DR	553512	Bridge rehabilitation over I-70 on Woodland School Road. Project involves bridge A0007.	0.03	0.06	1	974
DENT	MO 119	5\$3466	Bridge rehabilitation over Pigeon Creek. Project involves bridge A5335.	0.05	0.10	1	202

Central District

<u>County</u>	<u>Route</u>	<u>Job</u> <u>Number</u>	Description	<u>Length</u>	<u>Lane</u> <u>Miles</u>	<u>Number of</u> <u>Bridges</u>	<u>Est Total</u> <u>Cost</u> (\$1000)
ASSET M	ANAGEN	VENT					
DENT	MO 19	5P3420	Bridge replacement over Gladden Creek. Project involves bridge G0537.	0.05	0.11	1	1,826
GASCONADE	RT B	5S3446	Bridge rehabilitation over Dry Fork Creek. Project involves bridge R0500.	0.05	0.10	1	1,007
HOWARD	/ER	CD0130	Pavement resurfacing from Rte. 124 to Rte. B, Rte. O from Rte. H to Rte. A, Rte. U from Rte. 3 to Rte. H, and all of Rte. K, Rte. HH, Rte. FF, Rte. BB, Rte. JJ and Rte. CC.	50.69	101.38	0	5,399
HOWARD	RT J	5S3469	Pavement resurfacing from Rte. Z to Rte. 5 and Rte. DD from Rte. 5 to Rte. P.	16.71	33.42	0	1,297
HOWARD	RT P	5S3461	Bridge rehabilitation over Bonne Femme Creek. Project involves bridge A0724.	0.06	0.12	1	779
LACLEDE	IS 44	CD0079	Striping upgrades in Laclede, Pulaski, Phelps and Crawford Counties.	112.16	464.94	0	986
LACLEDE	IS 44	CD0081	Upgrade dynamic message signs in Laclede, Pulaski, Phelps and Crawford Counties.	112.20	465.07	0	1,267
LACLEDE	MO 5	5P3494	Pavement resurfacing from Lawson Avenue to Rte. J. Includes Camden County Rte. V from Lake Street to Rte. 7, Rte. E from Rte. 7 to Rte. A, Rte. Y from Rte. 54 to end of state maintenance and east and west Rte. 54 outer roads at Rte. Y intersection.	28.33	56.73	0	872
LACLEDE	MO 5	CD0046	Rebuild pavement at BNSF Railway crossing.	0.23	1.11	0	1,159
LACLEDE	PVT RT 66	553322	Bridge removal over Gasconade River. Project involves bridge G0245.	0.14	0.00	1	317

Central District

<u>County</u>	<u>Route</u>	<u>Job</u> <u>Number</u>	Description	<u>Length</u>	<u>Lane</u> <u>Miles</u>	<u>Number of</u> <u>Bridges</u>	<u>Est Total</u> <u>Cost</u> (\$1000)
ASSET M	ANAGE	MENT					
MARIES	MO 28	5P3476	Bridge replacement over Dry Fork Creek. Includes bridge rehabilitation on Rte. C over Peavine Creek and Rte. P over Lanes Fork Creek. Project involves bridges H0980, R0561 and A1882.	0.16	0.33	3	2,249
MARIES	MO 42	5\$3473	Pavement resurfacing from Rte. 63 to Rte. 28. Includes Rte. EE from Rte. 28 to end of state maintenance.	19.60	19.60	0	1,516
MILLER	MO 134	5\$3571	Pavement resurfacing from Rte. 42 to end of state maintenance.	5.07	10.14	0	191
MILLER	RT C	5\$3444	Bridge rehabilitation over Mill Creek and over Brumley Creek. Project involves bridges A1951 and A1952.	0.21	0.41	2	950
MILLER	RT Y	5S3474	Pavement resurfacing from Rte. 52 to end of state maintenance, Rte. AA from Rte. C to Rte. 54, Rte. D from East Osage Beach Parkway to end of state maintenance and Rte. H from Rte. 17 to end of state maintenance.	32.53	65.06	0	929
MONITEAU	MO 5	5P3044	Pavement resurfacing from Rte. 50 to 1.3 miles south of Rte. 7 and add turn lane at Rte. O.	46.60	96.06	0	12,609
MORGAN	RT DD	5S3440	Bridge rehabilitation over Haw Creek. Project involves bridge R0592.	0.23	0.46	1	1,332
MORGAN	RT TT	5\$3456	Pavement resurfacing from Rte. 5 north junction to Rte. 5 south junction, Rte. K from Rte. E to end of state maintenance, Rte. FF from Rte. 52 to end of state maintenance, Rte. 52 from Benton County line to Rte. 5 and Rte. E from Rte. 50 to Rte. C.	44.02	88.22	0	4,854
OSAGE	RT U	5\$3354	Pavement resurfacing, add rumblestripes from Rte. 50 to Rte. E. Includes Rte. E from Rte. 63 to Rte. 89. \$1,390,000 Open Container funds.	14.70	29.41	0	3,507
PHELPS	MO 8	5P3568	Pavement resurfacing from I-44 to east of Courtois Creek and Rte. 68 from south of Matlock Drive to I-44.	35.36	72.02	0	5,328

Central District

ASSET MANA	GEMENT	Projects	68		3,712.66	48	156,310
WASHINGTON	RT A	5\$3478	Bridge replacement over Cyclone Hollow and over Richwoods Creek. Project involves bridges R0313 and Y0412.	0.12	0.24	2	1,445
VARIOUS	Various	5P3486	Job Order Contracting for guard cable and guardrail repair on various routes in the southern portion of the Central District.	0.00	0.00	0	2,570
VARIOUS	Various	5P3485	Job Order Contracting for guard cable and guardrail repair on various routes in the northern portion of the Central District.	0.00	0.00	0	2,356
PULASKI	RT Y	5\$3510	Bridge rehabilitation over I-44. Project involves twin bridges A0802.	0.06	0.23	1	1,086
PULASKI	RT Y	553312	Payment to St. Robert to add sidewalks and upgrade signalized intersection at St. Robert Boulevard in St. Robert.	0.08	0.20	0	684
PULASKI	IS 44	513483	Bridge rehabilitation over Big Piney River, Roubidoux River and Gasconade River. Project involves bridges L0093, L0697 and twin bridges A3061.	0.28	1.20	3	6,089
PHELPS	RT V	5\$3472	Pavement preservation treatment from Hypoint Boulevard to Rte. 68, Rte. DD from Rte. 68 to end of state maintenance and Rte. U from I-44 outer road to end of state maintenance.	15.34	30.69	0	474
PHELPS	RT O	5S3468	Pavement resurfacing and add rumblestripes from Rte. 72 to end of state maintenance. \$380,000 Open Container funds.	18.88	37.76	0	3,657
SSET MA	NAGE	MENT					
<u>County</u>	<u>Route</u>	<u>Number</u>	Description	<u>Length</u>	<u>Miles</u>	<u>Bridges</u>	<u>Cost</u> (\$1000)
		<u>Job</u>			Lane	Number of	Est Total

Central District

		<u>Jop</u>			<u>Lane</u>	<u>Number of</u>	Est Total
<u>County</u>	<u>Route</u>	<u>Number</u>	Description	<u>Length</u>	<u>Miles</u>	<u>Bridges</u>	<u>Cost</u> (\$1000)
CAPITAL	IMPRO	VEMEN ⁻	Г				
BOONE	US 63C	5\$3411	Modify interchange configuration at I-70 in Columbia. Potential Design-Build.	0.60	4.11	0	140,000
PHELPS	RT E	5\$3310	Payment to Rolla for pedestrian bridge construction over I-44 at Rolla.	0.00	0.10	0	502
CAPITAL IM	PROVEME	NT Project	ts 2		4.21	0	140,502

Central District

County	Route	Job Number	Description	<u>Length</u>	<u>Lane</u> <u>Miles</u>	<u>Number of</u> <u>Bridges</u>	<u>Est Total</u> <u>Cost</u> (\$1000)
BENTON	MO 7	5P3325	Pavement improvement from Rte. 5 to Rte. AA.	15.83	31.66	0	1,844
BOONE	MO 22	CD0030	Intersection improvement at Rte. 22, Rte. 124 and Rte. 151.	0.12	0.24	0	1,377
BOONE	US 63	CD0020	Bridge improvements over I-70. Project involves bridges A4091 and A4092.	0.18	0.76	2	2,536
BOONE	US 63	CD0021	Bridge preventive maintenance over Rte. B and Wagon Trail Road over Rte. 63. Project involves bridges A4033, A4086 and A4087.	0.10	0.49	3	1,763
BOONE	US 63	CD0109	Signing improvements from Randolph County line to Rte. 54 and from Rte. 50 at Cole County line to Texas County line.	126.35	393.48	0	873
BOONE	US 63C	CD0015	Pavement resurfacing from 0.5 mile south of Vandiver Drive to 0.9 mile north of Broadway.	0.92	4.78	0	1,467
BOONE	IS 70	513534	Pavement improvement east of Rte. BB to Stadium Boulevard and east of Rte. 63 Connector to Callaway County line.	15.89	65.31	0	10,818
BOONE	IS 70	513577	Pavement improvement from Stadium Boulevard to Rte. 63.	4.99	21.61	0	48,963
BOONE	N OR 70	CD0013	Pavement resurfacing from east of Rte. 63 to Rte. 63 Connector.	0.09	0.29	0	139
BOONE	S OR 70	CD0054	Pavement improvement from 0.2 mile west of Rte. ZZ to Rte. 740.	2.24	4.48	0	97

Central District

County	Route	<u>Job</u> <u>Number</u> VIENT	Description	<u>Length</u>	<u>Lane</u> <u>Miles</u>	<u>Number of</u> <u>Bridges</u>	<u>Est Total</u> <u>Cost</u> (\$1000)
BOONE	RT AC	5P3433	Interchange improvement at Rte. 63 in Columbia.	0.07	0.29	0	14,045
BOONE	RT B	5\$3531	Bridge improvement over I-70. Project involves bridge L0286.	0.04	0.09	1	1,903
BOONE	RT E	CD0055	Pavement improvement from Rte. 124 to I-70.	13.30	27.22	0	1,354
BOONE	RT PP	CD0014	Pavement resurfacing from Rte. 63 Connector to east of Golden Bear Drive.	0.44	1.45	0	481
BOONE	RT V	CD0064	Pavement improvement from Rte. 22 to Rte. U. Includes Rte. U from Rte. V to Rte. 124.	10.36	20.73	0	909
BOONE	RT VV	CD0066	Pavement improvement from Rte. 763 to end of state maintenance. Includes Rte. PP from Kircher Road to 0.1 mile west of Black Hills Drive and Outer Road 63 from Rte. VV to 0.5 mile north of East Circle Drive.	10.96	21.92	0	1,169
BOONE	RT WW	CD0050	Pavement improvement from Rte. 63 to Rte. J and Rte. N from Rte. 163 to end of state maintenance.	15.61	31.70	0	1,684
BOONE	RT Y	CD0068	Pavement improvements from Rte. 63 to Rte. J.	9.13	18.23	0	374
BOONE	RT Z	CD0049	Pavement improvement from Gano Chance Road to I-70, Rte. HH from Rte. B to Rte. Z and Rte. OO from Rte. B to Rte. Z.	29.35	58.66	0	2,571
CALLAWAY	US 54	5P3417	Interchange improvements at I-70 in Kingdom City.	0.78	4.27	0	11,682

Central District

<u>County</u>	<u>Route</u>	<u>Job</u> <u>Number</u>	Description	<u>Length</u>	<u>Lane</u> <u>Miles</u>	<u>Number of</u> <u>Bridges</u>	<u>Est Total</u> <u>Cost</u> (\$1000)
ASSET MA	ANAGEI	MENT					
CALLAWAY	US 54	CD0058	Bridge improvement over Kansas City Southern Railroad and Richland Creek. Includes I-70 westbound over Auxvasse Creek and Rte. F over Rte. 54. Project involves bridges A2111, H0284, A0096 and A2296.	0.15	0.46	4	1,369
CALLAWAY	US 54	CD0059	Bridge improvement over I-70. Project involves twin bridges L0964.	0.10	0.30	2	139
CALLAWAY	US 54	CD0100	Pavement improvement from County Road 147 north of Kingdom City to Missouri River bridge.	31.50	130.68	0	22,724
CALLAWAY	US 54	CD0114	Add auxiliary lanes at Old Jefferson City Road near Fulton.	0.33	1.32	0	1,356
CALLAWAY	IS 70	513529	Pavement improvement from Rte. 54 to 0.7 mile west of Rte. Z and westbound I-70 from Montgomery County line to Rte. 54.	6.60	47.23	0	5,623
CALLAWAY	RT B	CD0026	Pavement improvement from Rte. 54 to Rte. 19.	14.77	29.54	0	676
CALLAWAY	RT BB	5S3463	Bridge improvement over Hillers Creek. Project involves bridge A2361.	0.10	0.20	1	710
CALLAWAY	RT BB	CD0041	Pavement improvement from Rte. 54 to Rte. AA. Includes Rte. MM from County Road 397 to Rte. J and Rte. FF from County Road 225 to Rte. 54.	21.60	43.20	0	704
CALLAWAY	RT E	CD0025	Pavement improvement from Rte. DD to Rte. 54.	11.65	23.29	0	429
CALLAWAY	RT H	CD0073	Bridge improvement over Middle River. Project involves bridge R0417.	0.02	0.05	1	595

Central District

<u>County</u>	<u>Route</u>	<u>Job</u> <u>Number</u>	Description	<u>Length</u>	<u>Lane</u> <u>Miles</u>	<u>Number of</u> <u>Bridges</u>	<u>Est Total</u> <u>Cost</u> (\$1000)
ASSET M	ANAGEN	1ENT					
CALLAWAY	RT J	CD0029	Pavement improvement from I-70 to Rte. 54. Includes Rte. RA from Rte. J to end of state maintenance, Rte. F from Rte. J to Jefferson Street in Fulton, Rte. H from Rte. J to Rte. 54 and Rte. M from I-70 to 0.5 mile north of Rte. D.	48.67	97.70	0	4,279
CALLAWAY	CRD S SUMMIT DR	CD0072	Bridge improvement over Rte. 54. Project involves bridge A3521.	0.05	0.10	1	760
CAMDEN	US 54	5P3270B	Bridge preventative maintenance over Lake of the Ozarks. Project involves bridge J0832.	0.37	1.11	1	506
CAMDEN	US 54	5P3460B	Bridge preventative maintenance over the Grand Glaize Arm and over Niangua River. Project involves bridges A5310 and A5753.	0.57	1.20	2	228
CAMDEN	US 54	5P3554	Pavement improvement from west of the Niangua River to city limits of Camdenton, Rte. 54 East from Court Circle in Camdenton to the Osage River, Rte. 54 West from Osage River to Bus. 5 in Camdenton and Rte. KK from West Osage Beach Parkway to end of state maintenance.	21.60	86.88	0	12,820
CAMDEN	US 54	5P3573	Roadway improvement from Bus. 5 South to city limits of Camdenton.	1.38	4.32	0	7,107
CAMDEN	MO 7	5P3538	Bridge improvement over Wet Glaize Creek south of Rte. T. Project involves bridges A1236 and A1237.	0.25	0.50	2	1,313
CAMDEN	RT D	5\$3336	Pavement improvement and add rumblestripes from Rte. 54 to Rte. E. Includes pavement improvement on Rte. E from Rte. D to end of state maintenance.	28.27	56.54	0	3,942
CAMDEN	RT N	CD0099	Pavement improvement from Rte. 54 to end of state maintenance. Includes Rte. W from Rte. 54 to end of state maintenance.	11.45	22.90	0	1,062
CAMDEN	RT T	5S3535	Pavement and safety improvement from Rte 7 to I-44, Rte J from I-44 to Rte 5, Rte A from Rte 32 to I-44, Rte F from Rte BB to I-44, Rte YY from Hemlock Road to Rte 5, Rte BB from Rte F to Rte 5 and outer road 44 from I-44 to Rte 66. \$493,000 Open Container funds.	45.57	91.63	0	5,038

Central District

<u>County</u>	Route	<u>Job</u> <u>Number</u> VIENT	Description	<u>Length</u>	<u>Lane</u> <u>Miles</u>	<u>Number of</u> <u>Bridges</u>	<u>Est Total</u> <u>Cost</u> (\$1000)
COLE	MO 179	CD0074	Bridge improvement over Rock Creek. Project involves bridge X0035.	0.02	0.04	1	469
COLE	S OR 50	553418	Intersection improvements at South Ten Mile Drive in Jefferson City.	0.27	0.54	0	1,658
COLE	US 50	5P3523	Bridge improvement over Vetter Lane. Includes Bolivar Street over Rte. 50. Project involves bridge A1420 and twin bridges A0722.	0.08	0.14	3	1,608
COLE	US 50	CD0106	Pavement improvement from west of Shamrock Road to east of Stoney Gap Road. Includes westbound Rte. 50 from west of Maries River to east of Mari Osa Delta Lane and from west of Osage River to Moreau River.	4.99	23.57	0	3,328
COLE	US 54	5P3451	Bridge improvement over Missouri River. Project involves bridges A4497 and L0550.	0.35	2.09	2	84
COLE	US 54	5P3497	Roadway improvement from West McCarty Street to Rte. 63 north of Missouri River bridge in Jefferson City.	1.54	7.81	0	4,354
COLE	US 54	5P3525	Bridge improvement over Bus. 50, Linden Drive, Moreau Overflow and Stadium Boulevard. Includes Madison Street Ramp over Rte. 54. Project involves bridges A1415, A1309 and twin bridges A1305, A1307 and A1672.	0.19	0.94	8	2,373
COLE	US 54	5P3560	Bridge improvement over Neighorn Branch. Project involves bridges K0760 and G0302.	0.36	1.72	2	3,569
COLE	US 54	5P3467	Bridge improvement over McCarty Street and Rte. 50. Project involves bridges A1416 and A1417.	0.29	1.23	2	2,922
COLE	RT AA	5\$3551	Bridge improvement over Moreau River. Project involves bridge R0445.	0.12	0.24	1	540

Central District

<u>County</u>	<u>Route</u>	<u>Job</u> <u>Number</u>	Description	<u>Length</u>	<u>Lane</u> <u>Miles</u>	<u>Number of</u> <u>Bridges</u>	<u>Est Total</u> <u>Cost</u> (\$1000)
ASSET M	ANAGEN	IENT					
COLE	RT B	5S3464	Bridge improvement over Moreau River. Project involves bridge A3618.	0.25	0.50	1	842
COLE	RT D	5\$3526	Bridge improvement over North Moreau Creek. Project involves bridge A1470.	0.09	0.18	1	1,387
COLE	RT E	CD0040	Pavement improvement from Rte. 54 to Rte. B.	5.77	11.61	0	190
COLE	RT H	CD0043	Pavement improvement from Rte. E to end of state maintenance. Includes Rte. BB from Rte. 17 to Rte. H and Rte. CC from Rte. C to Rte. 54.	13.12	26.24	0	1,054
COLE	PVT OVERPASS	CD0075	Bridge removal on tri-level over Rte. 50. Project involves bridge A1418.	0.04	0.04	1	210
COOPER	MO 179	CD0051	Pavement improvement from Rte. 98 to Moniteau County line.	8.04	16.09	0	283
COOPER	MO 41	5P3530	Pavement improvement from Cooper County line to I-70.	11.72	23.45	0	1,178
COOPER	MO 41	CD0062	Bridge improvement over Lamine River. Project involves bridge A8112.	0.09	0.17	1	357
COOPER	MO 5	5P3513	Bridge improvement over Petitte Saline Creek. Project involves bridge A4366.	0.10	0.20	1	415
COOPER	MO 5	CD0017	Pavement preservation treatment from I-70 to Rte. 50.	19.57	39.13	0	769

Central District

<u>Route</u>	<u>Job</u> <u>Number</u>	Description	<u>Length</u>	<u>Lane</u> <u>Miles</u>	<u>Number of</u> <u>Bridges</u>	<u>Est Total</u> <u>Cost</u> (\$1000)
ANAGEI	MENT					
IS 70	513358Z	Payback for MTFC loan to construct new Missouri River bridge at Rocheport. Total cost of \$60,739,000 with payments from SFY 2024 to SFY 2030.	4.80	19.49	1	34,708
IS 70	513585	Job Order Contracting for asphalt pavement repair in Cooper, Boone and Callaway Counties.	78.02	319.60	0	557
IS 70	513587	Job Order Contracting for concrete pavement repair in Cooper, Boone and Callaway Counties.	78.02	319.60	0	557
IS 70	CD0008	Job Order Contracting for asphalt pavement repair in Cooper, Boone and Callaway Counties.	78.02	319.60	0	585
IS 70	CD0011	Job Order Contracting for concrete pavement repair in Cooper, Boone and Callaway Counties.	78.02	319.60	0	585
IS 70	CD0091	Signing improvements from Saline County line to Montgomery County line and I-44 from Webster County line to Franklin County line.	190.25	784.77	0	776
IS 70	CD0096	Striping upgrades in Cooper, Boone and Callaway Counties.	78.03	319.61	0	799
IS 70	CD0097	Striping upgrades in Cooper, Boone and Callaway Counties.	78.03	319.61	0	844
MO 87	CD0023	Bridge improvement over Petitte Saline Creek. Project involves bridge A4607.	0.06	0.11	1	365
MO 87	CD0024	Bridge improvement over Clarks Fork Creek. Project involves bridge A4608.	0.04	0.07	1	334
	ANAGEI IS 70 IS 70 IS 70 IS 70 IS 70 IS 70 IS 70 IS 70 IS 70 MO 87	Route Number ANAGE ENT IS 70 5I3358Z IS 70 SI3585 IS 70 SI3587 IS 70 SI3587 IS 70 CD0008 IS 70 CD0091 IS 70 CD0096 IS 70 CD0097 MO 87 CD0023	RouteNumberDescriptionANAGEMENT1S 705133582Payback for MTFC loan to construct new Missouri River bridge at Rocheport. Total cost of \$60,739,000 with payments from SFY 2024 to SFY 2030.1S 70513585Job Order Contracting for asphalt pavement repair in Cooper, Boone and Callaway Counties.1S 70513587Job Order Contracting for concrete pavement repair in Cooper, Boone and Callaway Counties.1S 70CD0008Job Order Contracting for concrete pavement repair in Cooper, Boone and Callaway Counties.1S 70CD0011Job Order Contracting for concrete pavement repair in Cooper, Boone and Callaway Counties.1S 70CD0011Job Order Contracting for concrete pavement repair in Cooper, Boone and Callaway Counties.1S 70CD0011Job Order Contracting for concrete pavement repair in Cooper, Boone and Callaway Counties.1S 70CD0091Signing improvements from Saline County line to Montgomery County line and I-44 from Webster County line to Franklin County line.1S 70CD0095Striping upgrades in Cooper, Boone and Callaway Counties.1S 70CD0097Striping upgrades in Cooper, Boone and Callaway Counties.1S 70CD0023Bridge improvement over Petitte Saline Creek. Project involves bridge A4607.	RouteNumberDescriptionLengthANAGEFind </td <td>RouteNumberLengthMilesANAGE</td> <td>RouteNumberDescriptionLengthMilesBridgesANAGEWENT15705133582Payback for MTFC loan to construct new Missourd River bridge at Rocheport. Total cost of \$60,739,000 with payments from SF 2024 to SF 20304.8019.4911570513583Job Order Contracting for asphalt payement repair in Cooper, Boone and Callaway Counties.78.02319.6001570513583Job Order Contracting for concrete payement repair in Cooper, Boone and Callaway Counties.78.02319.6001570CD000Job Order Contracting for concrete payement repair in Cooper, Boone and Callaway Counties.78.02319.6001570CD000Job Order Contracting for concrete payement repair in Cooper, Boone and Callaway Counties.78.02319.6001570CD001Job Order Contracting for concrete payement repair in Cooper, Boone and Callaway Counties.78.02319.6001570CD003Signing improvements from Saline County line to Montgomery County line and I-44 from Webster County line to Franklin County line.190.25784.7701570CD009Striping upgrades in Cooper, Boone and Callaway Counties.78.03319.6101570CD0097Striping upgrades in Cooper, Boone and Callaway Counties.78.03319.6101570CD0097Striping upgrades in Cooper, Boone and Callaway Counties.78.03319.6101570CD0097Striping upgrades in Cooper, Boone and Callaway Counties.78.03319.610<t< td=""></t<></td>	RouteNumberLengthMilesANAGE	RouteNumberDescriptionLengthMilesBridgesANAGEWENT15705133582Payback for MTFC loan to construct new Missourd River bridge at Rocheport. Total cost of \$60,739,000 with payments from SF 2024 to SF 20304.8019.4911570513583Job Order Contracting for asphalt payement repair in Cooper, Boone and Callaway Counties.78.02319.6001570513583Job Order Contracting for concrete payement repair in Cooper, Boone and Callaway Counties.78.02319.6001570CD000Job Order Contracting for concrete payement repair in Cooper, Boone and Callaway Counties.78.02319.6001570CD000Job Order Contracting for concrete payement repair in Cooper, Boone and Callaway Counties.78.02319.6001570CD001Job Order Contracting for concrete payement repair in Cooper, Boone and Callaway Counties.78.02319.6001570CD003Signing improvements from Saline County line to Montgomery County line and I-44 from Webster County line to Franklin County line.190.25784.7701570CD009Striping upgrades in Cooper, Boone and Callaway Counties.78.03319.6101570CD0097Striping upgrades in Cooper, Boone and Callaway Counties.78.03319.6101570CD0097Striping upgrades in Cooper, Boone and Callaway Counties.78.03319.6101570CD0097Striping upgrades in Cooper, Boone and Callaway Counties.78.03319.610 <t< td=""></t<>

Central District

<u>County</u>	<u>Route</u>	<u>Job</u> <u>Number</u>	Description	<u>Length</u>	<u>Lane</u> <u>Miles</u>	<u>Number of</u> <u>Bridges</u>	<u>Est Total</u> <u>Cost</u> (\$1000)
ASSET M	ANAGEN	/ENT					
COOPER	CRD DUNKLES DR	CD0022	Bridge improvement over I-70. Project involves bridge L0945.	0.04	0.08	1	1,359
COOPER	RT K	CD0012	Bridge preventative maintenance over Blackwater River, Dunkles Drive over I-70, I-70 over Lamine River, Rte. B over Petitte Saline Creek and Rte. U over Clarks Creek. Project involves bridges A1382, L0945, A0201, A1691, N0696 and N0697.	0.38	1.06	6	3,627
COOPER	RT K	CD0016	Pavement resurfacing from Rte. 41 to I-70.	5.79	11.57	0	602
COOPER	RT O	5\$3450	Bridge improvement over Moniteau Creek. Project involves bridge A1861.	0.05	0.09	1	1,236
CRAWFORD	MO 19	5P3515	Bridge improvement over I-44. Includes Rte. F and Rte. H. over I-44. Project involves bridges A1191, A1383 and A1192.	0.27	0.90	3	2,607
CRAWFORD	IS 44	513477	Pavement improvement from Phelps County line to Franklin County line.	19.33	85.92	0	7,570
CRAWFORD	S OR 44	5\$3533	Bridge improvement over Little Bourbeuse River. Project involves bridge A1385.	0.03	0.06	1	600
CRAWFORD	MO 49	CD0084	Pavement improvement from Rte. 19 to Rte. 32 in Iron County.	20.08	40.16	0	776
CRAWFORD	MO 8	CD0102	Pavement improvement from west of the Washington County line to Big River in St. Francois County.	28.21	57.10	0	5,716
CRAWFORD	CRD BEAMER LN	5\$3545	Bridge improvement over I-44. Project involves bridge A2055.	0.13	0.26	1	181

Central District

<u>County</u>	<u>Route</u>	<u>Job</u> <u>Number</u>	Description	<u>Length</u>	<u>Lane</u> <u>Miles</u>	<u>Number of</u> <u>Bridges</u>	<u>Est Total</u> <u>Cost</u> (\$1000)
ASSET MA	NAGEI	MENT					
CRAWFORD	RT C	5S3550	Bridge improvement over I-44. Project involves bridge A1753.	0.04	0.08	1	755
CRAWFORD	RT FF	5\$3579	Bridge improvement over I-44. Project involves bridge A1853.	0.05	0.10	1	617
CRAWFORD	RT HH	5S3479	Bridge improvement over Dry Creek. Project involves bridge N0898.	0.02	0.02	1	658
CRAWFORD	RT J	5\$3552	Bridge improvement over Boone Creek. Project involves bridge P0020.	0.02	0.04	1	989
CRAWFORD	RT N	CD0037	Bridge improvement over Meramec River. Project involves bridge A3354.	0.07	0.14	1	288
DENT	MO 19	CD0035	Bridge improvement over Spring Creek. Project involves bridge A4433.	0.01	0.02	1	143
DENT	RT B	5\$3559	Bridge improvement over Dry Creek. Project involves bridge T0582.	0.02	0.04	1	747
DENT	RT K	5\$3564	Pavement improvement from Rte. 19 to Rte. KK. Includes Rte. J from Rte. 72 to Rte. 32.	19.14	38.27	0	1,603
GASCONADE	MO 19	5P3542	Bridge improvement over Frene Creek. Project involves bridge J0009.	0.06	0.13	1	707
GASCONADE	MO 19	CD0045	Pavement improvement from Rte. 50 to Rte. CC in Crawford County.	19.56	40.35	0	3,249

Central District

<u>County</u>	<u>Route</u>	<u>Job</u> <u>Number</u>	Description	<u>Length</u>	<u>Lane</u> <u>Miles</u>	<u>Number of</u> <u>Bridges</u>	<u>Est Total</u> <u>Cost</u> (\$1000)
ASSET MA	NAGEI	MENT					
GASCONADE	RT EE	CD0027	Pavement improvement from Jackson Avenue to Rte. F.	13.29	26.59	0	1,094
HOWARD	US 40	5P3518	Pavement improvement from Rte. 87 to I-70 and Rte. 3 from the Randolph County line to Rte. 5.	26.98	54.46	0	1,130
HOWARD	MO 5	5P3498	Bridge improvement over Bear Creek. Project involves bridge J0007.	0.09	0.18	1	3,178
HOWARD	MO 5	5P3517	Pavement improvement and safety improvement from Rte. 87 to Rte. 40 and Rte. 240 from Rte. 5 to Rte. 40. \$1,771,000 Open Container funds.	37.78	75.62	0	9,529
HOWARD	MO 5	5P3532	Bridge improvement over Sulphur Creek. Project involves bridge H0266.	0.03	0.05	1	502
HOWARD	MO 5	5S3546	Upgrade pedestrian facilities at various locations in Glasgow, Fayette, New Franklin, Stoutland, Sleeper, Conway and Columbia.	77.85	155.76	0	584
HOWARD	MO 5	CD0110	Intersection improvements at Rte. 5 and Rte. 40 south of New Franklin.	0.15	0.29	0	1,122
HOWARD	MO 87	CD0018	Pavement preservation treatment from Rte. 5 to Rte. 40 and Rte. 240 from Missouri River bridge to Rte. 5.	20.04	40.09	0	810
LACLEDE	MO 32	5P3527	Pavement improvement from Rte. 5 to Rte. 17 in Texas County.	52.17	105.40	0	1,402
LACLEDE	IS 44	513584	Job Order Contracting for asphalt pavement repair in Laclede, Pulaski, Phelps and Crawford Counties.	112.21	465.15	0	777

Central District

<u>County</u>	Route	Job Number	Description	<u>Length</u>	<u>Lane</u> <u>Miles</u>	<u>Number of</u> <u>Bridges</u>	<u>Est Total</u> <u>Cost</u> (\$1000)
ASSET M	ANAGEN	VIENI					
LACLEDE	IS 44	513586	Job Order Contracting for concrete pavement repair in Laclede, Pulaski, Phelps and Crawford Counties.	112.21	465.15	0	557
LACLEDE	IS 44	CD0009	Job Order Contracting for asphalt pavement repair in Laclede, Pulaski, Phelps and Crawford Counties.	112.21	465.15	0	818
LACLEDE	IS 44	CD0010	Job Order Contracting for concrete pavement repair in Laclede, Pulaski, Phelps and Crawford Counties.	112.21	465.15	0	585
LACLEDE	IS 44	CD0103	Striping upgrades in Laclede, Pulaski, Phelps and Crawford Counties.	112.16	464.94	0	1,040
LACLEDE	IS 44	CD0104	Striping upgrades in Laclede, Pulaski, Phelps and Crawford Counties.	112.16	464.94	0	1,104
LACLEDE	S OR 44	CD0101	Bridge improvement over Bear Creek. Project involves bridge G0248.	0.12	0.24	1	120
LACLEDE	MO 64	5P3244	Bridge improvement over Goodwin Creek. Project involves bridge J0560.	0.42	0.83	1	2,548
LACLEDE	RT B	553484	Bridge improvement over Osage Fork of Gasconade River. Project involves bridge R0482.	0.16	0.31	1	1,504
LACLEDE	RT C	CD0048	Pavement improvement from I-44 to Rte. 5. Includes Rte. HH from Rte. 5 to end of state maintenance and Rte. PP from Rte. C to Rte. J.	21.12	42.23	0	1,844
LACLEDE	CRD DOVE RD	5\$3562	Bridge improvement over I-44. Project involves bridge A2892.	0.10	0.19	1	434

Central District

<u>County</u>	<u>Route</u>	<u>Job</u> <u>Number</u>	Description	<u>Length</u>	<u>Lane</u> <u>Miles</u>	<u>Number of</u> <u>Bridges</u>	<u>Est Total</u> <u>Cost</u> (\$1000)
ASSET MA	ANAGE	MENT					
LACLEDE	RT J	CD0056	Bridge improvement over I-44. Project includes bridge A1196.	0.09	0.19	1	1,054
MARIES	MO 28	CD0061	Pavement improvement from Rte. 63 to Rte. 50.	31.83	65.15	0	2,839
MARIES	MO 42	5P3565	Bridge improvement over Fly Creek and Maries River. Project involves bridges L0187 and A1177.	0.07	0.14	2	1,660
MARIES	RT AA	5S3543	Bridge improvement over Maries River and over Little Maries River. Project involves bridges A1857 and A1858.	0.08	0.16	2	1,593
MILLER	MO 17	CD0047	Pavement preservation treatment from Rte. 42 to Rte. 66.	22.13	44.26	0	674
MILLER	MO 42	5P3569	Pavement improvement from east of Osage Beach Parkway in Osage Beach to Rte. 28.	58.50	117.00	0	1,870
MILLER	US 54	5P3500	Pavement improvement and add guard cable from 0.4 mile east of Rte. AA to 0.4 mile east of Rte. 242. \$703,000 Open Container funds.	22.08	91.80	0	14,194
MILLER	RT C	CD0098	Pavement improvement from Rte. 17 to Rte. A.	17.15	34.30	0	1,413
MONITEAU	MO 179	CD0115	Bridge improvement over Moniteau Creek. Project involves bridge A1984.	0.12	0.24	1	1,070
MONITEAU	MO 87	CD0113	Intersection improvement at Rte. C.	0.26	0.51	0	1,471

Central District

<u>County</u>	<u>Route</u>	<u>Job</u> <u>Number</u>	Description	<u>Length</u>	<u>Lane</u> <u>Miles</u>	<u>Number of</u> <u>Bridges</u>	<u>Est Total</u> <u>Cost</u> (\$1000)
ASSET M	ANAGE	MENT					
MONITEAU	RT CC	5\$3555	Bridge improvement over South Moreau Creek. Project involves bridge A1835.	0.16	0.32	1	850
MONITEAU	RT U	CD0057	Bridge improvement over Howard Creek. Project involves bridge A2358.	0.06	0.12	1	303
MORGAN	MO 5	CD0070	Bridge improvement over Gravois Creek. Project involves bridge A0146.	0.50	1.00	1	6,333
MORGAN	MO 52	5P3575	Roadway improvement from Fairgrounds Road to Rte. 5 and Rte. 5 from Rte. 52 to Business Park entrance.	0.48	1.10	0	2,881
MORGAN	RT DD	5S3440B	Bridge preventative maintenance over Haw Creek. Project involves bridge R0592.	0.23	0.46	1	256
MORGAN	RT T	5S3398	Pavement improvement and safety improvement from Rte. 52 to the end of state maintenance.	14.70	29.41	0	2,880
MORGAN	RT W	5\$3536	Bridge improvement over Indian Creek south of Rte. AA. Project involves bridge R0605.	0.13	0.26	1	824
OSAGE	MO 100	CD0078	Pavement improvement from Rte. 50 to Rte. N.	27.60	55.20	0	2,132
OSAGE	MO 133	CD0076	Upgrade pedestrian facilities at various locations in Meta, Linn, Newburg, Columbia, Sturgeon, Fulton, New Bloomfield, Woolridge, Blackwater and Phillipsburg.	183.81	371.79	0	2,137
OSAGE	MO 133	CD0077	Pavement improvement from Rte. 63 to Rte. 17. Includes Rte. EE from County Road 505 to Rte. 133.	51.02	102.08	0	4,026

Central District

<u>County</u>	<u>Route</u>	<u>Job</u> <u>Number</u>	Description	<u>Length</u>	<u>Lane</u> <u>Miles</u>	<u>Number of</u> <u>Bridges</u>	<u>Est Total</u> <u>Cost</u> (\$1000)
ASSET M	ANAGEI	VIENI					
OSAGE	US 50	5P3574	Intersection improvement at Rte. CC in Linn.	0.68	1.67	0	3,881
OSAGE	US 50	CD0044	Pavement improvement from 0.3 mile east of Loose Creek Highway to Franklin County line.	35.76	73.89	0	9,864
OSAGE	MO 89	CD0105	Bridge improvement over Indian Creek. Project involves bridge K0214.	0.01	0.01	1	796
OSAGE	RT A	CD0028	Pavement improvement from Main Street to Rte. 50.	8.06	16.23	0	1,003
OSAGE	RT E	CD0060	Bridge improvement over Town Creek. Project involves bridge Y0198.	0.01	0.01	1	68
OSAGE	RT T	CD0042	Pavement improvement from Rte. 63 to Rte. 42.	18.39	36.78	0	599
OSAGE	RT T	CD0071	Bridge improvement over Osage Creek. Project involves bridge A1839.	0.02	0.04	1	525
PHELPS	IS 44	513561	Bridge improvement over Little Piney Creek and BNSF Railway. Project involves bridge G0418.	0.35	0.79	1	904
PHELPS	IS 44	513481	Bridge improvement over Little Piney Creek and BNSF Railway. Project involves bridge A6671.	0.00	0.44	1	577
PHELPS	LP 44	5\$3563	Bridge improvement over I-44. Project involves bridge A1259.	0.06	0.11	1	802

Central District

<u>County</u>	<u>Route</u>	<u>Job</u> <u>Number</u>	Description	<u>Length</u>	<u>Lane</u> <u>Miles</u>	<u>Number of</u> <u>Bridges</u>	<u>Est Total</u> <u>Cost</u> (\$1000)
ASSET M	ANAGEN	/ENT					
PHELPS	N OR 44	CD0085	Pavement improvement from Parker Street to end of state maintenance, south Outer Road 44 from Marion Drive to end of state maintenance, east Outer Road 44 from begin of state maintenance to end of state maintenance and Rte. C from MacArthur Street to east Outer Road 44.	18.03	36.07	0	2,227
PHELPS	US 63	5P3537	Bridge improvement over Little Piney Creek. Project involves bridge J0115.	0.06	0.13	1	2,821
PHELPS	US 63	CD0088	Pavement improvement from north of Rolla to Rte. CC.	30.18	85.17	0	8,921
PHELPS	MO 8	CD0033	Bridge improvement over I-44. Project involves bridges A0602 and A1869.	0.08	0.24	2	916
PHELPS	CRD 8490	5S3547	Bridge improvement over I-44. Project involves bridge A1627.	0.04	0.09	1	438
PHELPS	RT BB	CD0089	Bridge improvement over Oak Street, Olive Street and BNSF Railway. Project involves bridge A3080.	0.08	0.31	1	2,110
PHELPS	RT CC	CD0086	Pavement improvement from Rte. 63 to end of state maintenance. Includes Rte. T from I-44 to Rte. P.	7.62	15.24	0	722
PHELPS	RT D	5\$3549	Bridge improvement over I-44. Project involves bridge A1634.	0.04	0.08	1	705
PHELPS	RT E	5\$3541	Bridge improvement over I-44. Project involves bridge A1261.	0.04	0.08	1	205
PHELPS	RT F	5P3528	Pavement preservation treatment from Rte. 72 to Rte. 68. Includes Rte. E from University Drive to end of state maintenance, Rte. BB from 0.1 mile east of Independence Drive to Rte. 68. Also includes all of Rte. H and Rte. E in Crawford County.	48.66	97.32	0	1,977

Central District

County	<u>Route</u>	<u>Job</u> <u>Number</u> MENT	Description	<u>Length</u>	<u>Lane</u> <u>Miles</u>	<u>Number of</u> <u>Bridges</u>	<u>Est Total</u> <u>Cost</u> (\$1000)
PHELPS	RT HH	CD0036	Bridge improvement over Spring Creek. Project involves bridge N0668.	0.03	0.06	1	1,646
PHELPS	RT J	5\$3548	Bridge improvement over I-44. Project involves bridge A1633.	0.04	0.09	1	646
PHELPS	RT V	5\$3539	Bridge improvement over I-44. Project involves bridge A1296.	0.06	0.11	1	424
PULASKI	IS 44	CD0111	Add auxiliary lanes from 1 mile east of Rte. H to 0.1 mile west of Superior Road and eastbound I-44 from Superior Road to 0.7 mile west of Rte. 66 Trail.	0.76	3.04	0	4,992
PULASKI	IS 44	CD0112	Ramp improvements at westbound on-ramp at Loop 44 in St. Robert.	0.00	0.84	0	726
PULASKI	LP 44	5\$3480	Bridge improvement over I-44. Project involves bridges A0803 and twin bridges A0801.	0.20	0.64	3	2,133
PULASKI	MO 7	5P3544	Bridge improvement over Gasconade River. Project involves bridge A0843.	0.12	0.24	1	216
PULASKI	MO 7	CD0031	Bridge improvement over I-44. Project involves bridge A3051.	0.04	0.08	1	906
PULASKI	RT AB	CD0087	Pavement improvement from I-44 to Rte. 17. Includes Rte. Z from Rte. Y to Rte. J.	7.06	14.16	0	249
PULASKI	RT Y	553352	Pavement improvement and add rumblestripes from I-44 outer road to end of state maintenance. Pavement improvement on Rte. W from Rte. 7 to end of state maintenance and Rte. O from Rte. 28 to end of state maintenance. \$179,000 Open Container funds.	17.14	34.73	0	2,274

Central District

<u>County</u>	<u>Route</u>	<u>Job</u> <u>Number</u>	Description	<u>Length</u>	<u>Lane</u> <u>Miles</u>	<u>Number of</u> <u>Bridges</u>	<u>Est Total</u> <u>Cost</u> (\$1000)
ASSET MA	NAGEN	VENT					
VARIOUS	Various	5P3487	Job Order Contracting for guard cable and guardrail repair on various routes in the northern portion of the Central District.	0.00	0.00	0	2,718
VARIOUS	Various	5P3488	Job Order Contracting for guard cable and guardrail repair on various routes in the southern portion of the Central District.	0.00	0.00	0	2,944
VARIOUS	Various	CD0004	Job Order Contracting for guard cable and guardrail repair on various routes in the northern portion of the Central District.	0.00	0.00	0	3,113
VARIOUS	Various	CD0005	Job Order Contracting for guard cable and guardrail repair on various routes in the southern portion of the Central District.	0.00	0.00	0	3,352
WASHINGTON	MO 185	5\$3557	Bridge improvement over Miller Swan Brook. Project involves bridge A0761.	0.03	0.06	1	591
WASHINGTON	MO 185	CD0034	Bridge improvement over Bates Creek. Project involves bridge A0760.	0.04	0.08	1	851
WASHINGTON	MO 21	CD0092	Pavement improvement from Jefferson County line to Rte. 32 in Iron County.	32.23	65.24	0	7,559
WASHINGTON	MO 47	5P3516	Bridge improvement over Mineral Fork Creek. Project involves bridge A3775.	0.08	0.16	1	1,615
WASHINGTON	MO 47	5S3540	Bridge improvement over Mill Creek. Project involves bridge R0514.	0.03	0.06	1	668
WASHINGTON	MO 8	5P3522	Bridge improvement over Union Pacific Railroad. Project involves bridge A1997.	0.08	0.16	1	1,262

Central District

		<u>Jop</u>			<u>Lane</u>	Number of	Est Total
<u>County</u>	<u>Route</u>	<u>Number</u>	Description	<u>Length</u>	Miles	<u>Bridges</u>	<u>Cost</u> (\$1000)
ASSET MA	NAGE	MENT					
WASHINGTON	MO 8	5P3524	Bridge improvement over Bates Creek. Project involves bridge A4741.	0.03	0.06	1	221
WASHINGTON	MO 8	5P3558	Bridge improvement over Allen Creek, over Mid Fork Fourche a Renault and over North Fork Fourche a Renault. Project involves bridges A1437, A1438 and A1439.	0.07	0.15	3	2,508
WASHINGTON	RT C	5\$3506	Bridge improvement over Big River near Belgrade. Project involves bridge T0114.	0.06	0.11	1	2,361
WASHINGTON	RT T	5\$3556	Bridge improvement over Big Indian Creek. Project involves bridge W0217.	0.05	0.10	1	285
WASHINGTON	RT W	CD0032	Bridge improvement over Ashley Branch. Project involves bridge R0442.	0.02	0.05	1	520
ASSET MANA	GEMENT	Projects	175		9,194.24	118	445,142

Central District

<u>County</u>	<u>Route</u>	<u>Job</u> <u>Number</u>	Description	<u>Length</u>	<u>Lane</u> <u>Miles</u>	<u>Number of</u> <u>Bridges</u>	<u>Est Total</u> <u>Cost</u> (\$1000)
CAPITAL	IMPRO	VEMEN	r				
OSAGE	US 63	CD0108	Corridor improvements from Rte. 50 to County Road 611 south of Westphalia.	5.78	12.70	2	62,910
CAPITAL IM	PROVEME	NT Project	s 1		12.70	2	62,910

Fiscal Years 2023 - 2027

Totals Central District

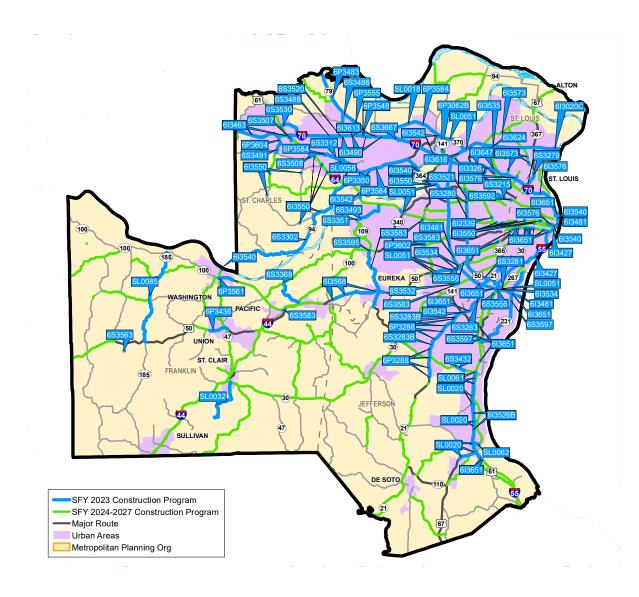
District	<u>Number of</u> <u>Projects</u>	<u>Length</u>	<u>Lane</u> <u>Miles</u>	<u>Number of</u> <u>Bridges</u>	<u>Est Total</u> <u>Cost(\$1000)</u>
CENTRAL	246	4,108.01	12,923.81	168	804,864
Other Projects*	3				192
Garvee Payments**	1				75,692
Totals	250				880,748

*Other projects are not considered Asset Management or Capital Improvement projects therefore included as total only. Other projects include such things as emergency response operations, Intelligent Transportation System (ITS) operations, and on-call work zone enforcement.

**GARVEE Payments are debt repayments for Safe and Sound, I-64 and Mississippi River Bridge. Includes programmed totals prior to fiscal year 2023.

ST. LOUIS DISTRICT

Contact Information





MoDOT St. Louis District Office

1590 Woodlake Drive, Chesterfield, MO 63017

(314) 453-1800

District Engineer: Tom Blair

St. Louis District

<u>County</u>	<u>Route</u>	<u>Job</u> <u>Number</u>	Description	<u>Length</u>	<u>Lane</u> <u>Miles</u>	<u>Number of</u> <u>Bridges</u>	<u>Est Total</u> <u>Cost</u> (\$1000)
ASSET M	ANAGE	MENT					
FRANKLIN	MO 100	6P3561	Pavement resurfacing, upgrade guardrail and upgrade pedestrian facilities to comply with the ADA Transition Plan from Washington Crossing to east of Fifth Street.	1.97	9.59	0	2,029
FRANKLIN	MO 185	SL0085	Pavement preservation treatment from Rte. 100 to Rte. 50.	13.39	26.79	0	564
FRANKLIN	US 50	6P3436	Pavement resurfacing, upgrade guardrail, drainage pipe replacement and upgrade pedestrian facilities to comply with the ADA Transition Plan from 0.5 mile west of Independence Drive to Rte. 47.	2.42	11.32	0	7,065
FRANKLIN	RT CC	6\$3563	Replace box culvert over branch of Big Creek. Project involves culvert R0840.	0.01	0.01	1	358
FRANKLIN	RT MM	653368	Pavement resurfacing, upgrade guardrail, curve realignment, add shoulders and extend box culverts from Rte. T to Rte. 100. Project involves culverts X0926 and X0913.	4.14	8.28	2	6,147
FRANKLIN	RT PP	SL0032	Pavement resurfacing and upgrade guardrail from Rte. 30 to end of state maintenance.	6.72	13.49	0	1,387
JEFFERSON	MO 21	6P3288	Bridge rehabilitation at various locations on and over Rte. 21. Project involves bridges A2941, A2942, A2943, A2944, A2945, A2956, A2957, A2958, A2959, A2977, A3097, A3098, A3099, A3100, A3101, A5529 and A5530.	0.85	2.70	17	13,885
JEFFERSON	IS 55	SL0020	Add lanes and bridge rehabilitations from 1.5 miles north of Rte. Z to 1 mile south of Rte. 67. Operations and safety improvements on Rte. 67 between I-55 and Buck Creek Road. Potential Design-Build. Project potentially involves various bridges.	12.59	53.54	25	130,140
JEFFERSON	IS 55	SL0061	Bridge rehabilitations, pavement resurfacing and upgrade guardrail from Rte. M to Rte. Z. Project involves bridges A7824, A7825, A5590 and A7921.	4.09	24.51	4	7,481
JEFFERSON	RT A	SL0062	Pavement resurfacing and replace signals from Collins Road to Rte. 61.	1.09	3.35	0	1,323

St. Louis District

	<u>Route</u>	Job Number	Description	<u>Length</u>	<u>Lane</u> <u>Miles</u>	<u>Number of</u> <u>Bridges</u>	<u>Est Total</u> <u>Cost</u> (\$1000)
ASSET MA	ANAGEI	VIENI					
JEFFERSON	RT M	653432	Add J-turns at St. Luke's Church Road and Moss Hollow Road.	1.22	4.90	0	1,764
ST. CHARLES	MO 364	SL0056	Pavement repair at Rte. K. \$500,000 District Operation funds.	0.50	2.03	0	893
ST. CHARLES	MO 370	6P3584	Striping and signage upgrade for wrong way countermeasures at various locations between I-70 and I-270 and Rte. 364 from Hawk Ridge Trail to I-270.	34.34	228.24	0	579
ST. CHARLES	IS 64	613550	Bridge rehabilitations at various locations in St. Louis District. Project involves bridges A6752, A6753, A4169, A5962, A5985, A6475, A6657, A7233, A7323, A6014, A6052, A6083, A6190, A7046, A7122, A7080, A7081, A8004, A8016, A8020, A8022, A8028, A8029, A8033 and A8036.	1.85	13.22	25	7,611
ST. CHARLES	IS 70	613490	Bridge rehabilitation on various bridges on I-70 and outer roads between Rte. K and Spencer Road. Project involves bridges L0710, L0711, A0856, G0337, A5256, A5257, G0336 and L0481. \$2,587,000 District Operation funds.	0.17	1.14	8	10,819
ST. CHARLES	IS 70	613542	Bridge washing on I-70, I-64, Rte. 370 and Rte. 21. Project involves bridges A4017, A3292, A4557, L0561 and K0637. \$30,000 District Operations funds.	0.80	7.73	6	600
ST. CHARLES	IS 70	613613	Pavement resurfacing and upgrade guardrail from Rte. K to 0.3 mile east of Mid Rivers Mall Drive.	4.61	39.48	0	4,696
ST. CHARLES	S OR 70	6S3667	Pavement rehabilitation from west of Executive Center Parkway to Cave Springs Road.	1.21	3.85	0	565
ST. CHARLES	MO 79	6P3483	Pavement resurfacing and upgrade guardrail from Dyer Road to divided pavement.	9.04	19.98	0	3,100
ST. CHARLES	MO 79	6P3548	Bridge rehabilitation over I-70 and over Norfolk Southern Railroad and Outer Road 70. Project involves bridges A4294, A3896 and A4293.	0.10	0.44	3	4,093

St. Louis District

<u>County</u>	<u>Route</u>	<u>Job</u> <u>Number</u>	Description	<u>Length</u>	<u>Lane</u> <u>Miles</u>	<u>Number of</u> <u>Bridges</u>	<u>Est Total</u> <u>Cost</u> (\$1000)
ASSET M	ANAGEN	IENT					
ST. CHARLES	MO 79	6P3555	Upgrade signals at TR Hughes Boulevard. \$1,474,000 Congestion Mitigation and Air Quality Improvement Program funds.	0.89	1.06	0	2,422
ST. CHARLES	MO 94	653302	Pavement resurfacing and upgrade guardrail from Warren County line to I-64.	21.40	43.64	0	4,945
ST. CHARLES	CST BRYAN RD	653488	Bridge rehabilitation at Bryan Road. Project involves bridge A5045.	0.05	0.14	1	2,947
ST. CHARLES	CST HUSTER RD	SL0018	Pavement resurfacing from south of Fountain Lakes Boulevard to Hayford Road.	0.57	1.14	0	244
ST. CHARLES	RT M	653486	Pavement resurfacing and repair from Rte. P (Pieper Road) to Rte. 79.	1.00	2.12	0	597
ST. CHARLES	RT N	653312	Pavement resurfacing and upgrade pedestrian facilities to comply with the ADA Transition Plan from Bryan Road to Rte. K.	2.39	5.66	0	418
ST. CHARLES	RT Z	653491	Pavement resurfacing from Perry Cate Boulevard to Rte. N.	1.12	2.38	0	717
ST. LOUIS	MO 100	6P3602	Payment to Manchester to upgrade pedestrian facilities to comply with the ADA Transition Plan from Baxter Road to Rte. 141. \$1,119,125 Cost Share funds	0.62	3.04	0	1,134
ST. LOUIS	MO 100	SL0092	Payment to Wildwood to construct left turn lanes at Booness Lane, Woodland Meadows Drive, Hencken Road and Windy Hollow Lane. \$1,395,000 Cost Share funds.	0.57	1.34	0	1,405
ST. LOUIS	MO 109	653351	Add roundabout at Rte. CC. \$3,222,000 Congestion Mitigation and Air Quality Improvement Program funds.	0.07	0.18	0	5,208

St. Louis District

	Route	Job Number	Description	<u>Length</u>	<u>Lane</u> <u>Miles</u>	<u>Number of</u> <u>Bridges</u>	<u>Est Total</u> <u>Cost</u> (\$1000)
ASSET M	ANAGEI						
ST. LOUIS	MO 109	6S3583	Signal replacements at various locations in St. Louis County and Franklin County.	0.59	2.51	0	1,464
ST. LOUIS	MO 109	6S3595	Pavement resurfacing from Rte. 100 to Rte. FF.	8.33	22.36	0	4,592
ST. LOUIS	MO 141	6P3062B	Bridge replacement over flood control lake in Earth City. Project involves bridges A8123 and A8124.	0.12	0.55	2	1,452
ST. LOUIS	IS 170	612339	Construct access drive for St. Louis City Water north of Clayton Road.	0.05	0.15	0	197
ST. LOUIS	IS 170	613535	Bridge rehabilitations on and off westbound I-270. Project involves bridges A6370 and A6371.	0.47	1.41	2	1,569
ST. LOUIS	MO 21	653283	Pavement resurfacing, upgrade guardrail, signal and pedestrian facilities to comply with the ADA Transition Plan from Rte. 30 (Gravois Road) to Schenk Road in Jefferson County. Project involves bridges A1156 and A1157.	19.47	85.60	2	36,989
ST. LOUIS	MO 231	6S3597	Signal optimizations from Hoffmeister Avenue to Rte. 67, on Rte. 67 from Telegraph Road to Richardson Road and I-55 ramps at Richardson Road. \$957,008 Congestion Mitigation and Air Quality Improvement Program funds.	12.49	52.86	0	1,198
ST. LOUIS	IS 270	613616	Replace bridge approaches and upgrade guardrails at Rte. 180 and slide repair at Rte. 370. Project involves bridge A0180. \$680,000 District Operation funds.	2.10	10.48	1	2,327
ST. LOUIS	MO 30	6\$3532	Bridge rehabilitation over the Meramec River. Project involves bridge A2014.	0.25	1.30	2	4,869
ST. LOUIS	MO 364	SL0051	Pavement repairs on I-64 ORs from Chesterfield Parkway W to Rte 340, on I-64 ORs from Rte 141 to I-270, Rte 370 from Elm St to I-270 including ramps at MO Bottom Rd, Rte 364 from Seven Pines to Bennington, I-44 ORs from Rte 141 to Soccer Park Rd and Rte 50 at Rte 61/67.	17.52	63.63	0	1,130

St. Louis District

<u>County</u>	<u>Route</u>	<u>Job</u> <u>Number</u>	Description	<u>Length</u>	<u>Lane</u> <u>Miles</u>	<u>Number of</u> <u>Bridges</u>	<u>Est Total</u> <u>Cost</u> (\$1000)
ASSET M	ANAGE	MENT					
ST. LOUIS	IS 44	613568	Pavement resurfacing and upgrade signals from the 0.5 mile west of Rte. OO to Williams Road and on 5th Street from Six Flags Road to Central Avenue and on 4th Street from end of state maintenance to Central Avenue.	10.56	55.18	0	8,512
ST. LOUIS	IS 44	613651	Bridge deck sealing on various bridges in St. Louis District. Project involves bridges A6417, A6418, A6423, A6426, A3128, A1093, A1535, A8739, A8738, A8520, A8521, A8524, A8525, A2165, A2164, A2163, A5822, A5823,A2326,A2368,A2318,A1733.\$1.5M District Operation funds.	2.70	11.29	42	1,670
ST. LOUIS	N OR 44	6S3556	Bridge rehabilitation on Mattis Road over I-55, Geyer Road over I-44, Cragwold Road over I-270, pavement preservation treatment on I-270 over I-44 and bridge painting on the ramp from I-270 west to Rte. 67. Project involves bridges A1006, A4909, A5410, A5408 and A5082.	0.36	1.08	5	2,337
ST. LOUIS	US 61	653281	Pavement resurfacing, upgrade signal and pedestrian facilities to comply with the ADA Transition Plan from north of Big Bend Road to Barracksview Road. \$2,232,000 District Operation funds.	6.94	30.40	0	15,618
ST. LOUIS	US 67	613573	Bridge and culvert rehabilitations on Rte. 67, Rte. AC and Rte. N. Project involves bridge A1109. Project involves culverts A1073, A1108 and L0269.	0.49	1.47	4	2,153
ST. LOUIS	US 67	653280	Pavement resurfacing, bridge replacement and upgrade pedestrian facilities to comply with the ADA Transition Plan from Rte. D (Page Avenue) to Swan Drive. Project involves bridge H0989. \$2,257,000 Statewide Transportation Alternatives funds.	7.04	32.14	1	12,124
ST. LOUIS	US 67	6S3521	Payment to Creve Coeur to signalize intersection and add turn lanes at Old Olive Street. \$1,005,000 Cost Share and \$575,100 Governor's Cost Share Program funds.	0.27	1.27	0	1,595
ST. LOUIS	IS 70	613647	Pavement resurfacing from Rte. 180 to Springdale Avenue.	5.09	35.47	0	8,983
ST. LOUIS	RT CC	6S3493	Pavement resurfacing from Rte. 109 to I-64.	3.86	10.05	0	3,787
ST. LOUIS	RT D	653215	Pavement resurfacing and upgrade pedestrian facilities to comply with the ADA Transition Plan from I-170 to west of Pennsylvania Avenue. \$8,366,000 District Operation funds.	2.23	10.10	0	12,416

St. Louis District

<u>County</u>	<u>Route</u>	<u>Job</u> <u>Number</u>	Description	<u>Length</u>	<u>Lane</u> <u>Miles</u>	<u>Number of</u> <u>Bridges</u>	<u>Est Total</u> <u>Cost</u> (\$1000)
ASSET M	ANAGEN	IENT					
ST. LOUIS	RT D	6S3592	Bridge rehabilitations at various locations between Beltway Drive and Ogden Avenue. Project involves bridges A7109, A3885, A5328 and B0388.	0.42	0.42	4	2,349
ST. LOUIS	RP IS170W TO IS270E	613624	Bridge rehabilitations on ramp from westbound I-170 to eastbound I-270. Project involves bridges A6372 and A6373.	0.29	0.58	2	1,013
ST. LOUIS	RP IS55N TO IS270E	613534	Bridge rehabilitation and painting at the I-55/I-270 interchange and at the I-44/I-270 interchange and crack fifling on I-44 over the Meramec River. Project involves bridges A4881, A4882, A5411, A5412, A8231 and A8683.	1.06	3.48	6	12,846
ST. LOUIS	CST JAMES S MCDONNELL BLVD	613326	Bridge rehabilitation at McDonnell Boulevard and Lambert International Boulevard ramp to I-70 eastbound. Project involves bridges A4226 and A4282.	0.14	0.14	2	2,463
ST. LOUIS	Various	6P3496B	Safety improvements on various routes in St. Louis County. Potential Design-Build. \$2,000,000 St. Louis County funds.	0.00	0.00	0	4,000
ST. LOUIS CITY	IS 270	613481	Replace structural signs from the Mississippi River to I-55 and I-255 from I-55 to the Mississippi River.	39.46	337.51	0	5,117
ST. LOUIS CITY	MO 367	6S3279	Pavement resurfacing and upgrade pedestrian facilities to comply with the ADA Transition Plan from Halls Ferry Circle to I-70.	2.16	8.71	0	2,424
ST. LOUIS CITY	IS 55	613427	Pavement rehabilitation, upgrade guardrail and upgrade pedestrian facilities to comply with the ADA Transition Plan from Lindbergh Boulevard to I-44 and disconnected sections of ADA on adjacent MoDOT owned right-of-way.	11.03	91.38	0	22,617
ST. LOUIS CITY	IS 64	613540	Bridge rehabilitation and preventative maintenance at Poplar St. double deck bridge, on Rte. 364 over the MO River and over Creve Coeur Lake, on Rte. 47 over the MO River and on I-44 on the Cole St. Viaduct. Project involves bridges A1501, A5585, A5584, A8141 and L0815.	3.70	22.00	8	7,571
ST. LOUIS CITY	IS 70	613463	Replace structural signs from Warren County line to Mississippi River.	46.82	322.34	0	3,154

St. Louis District

ASSET MANA	GEMENT	Projects	68		1,752.73	176	458,230
VARIOUS	Various	SL0089	Upgrade lighting at various locations in Jefferson and Franklin Counties.	0.00	0.00	0	2,251
VARIOUS	Various	6P3496	Safety improvements on various locations in the St. Louis District. Potential Design- Build. \$12,632,000 Open Container funds.	0.00	0.00	0	32,001
VARIOUS	Various	6P3460	Job Order Contracting for guardrail repair at various locations in Franklin and Jefferson Counties.	0.00	0.00	0	861
VARIOUS	Various	6P3457	Job Order Contracting for guardrail repair at various locations in St. Charles County.	0.00	0.00	0	861
VARIOUS	Various	6P3453	Job Order Contracting for guardrail repair at various locations in St. Louis City and St. Louis County.	0.00	0.00	0	3,753
VARIOUS	Various	6P3428	Job Order Contracting for bridge repairs at various major route locations in the St. Louis District.	0.00	0.00	1	2,361
VARIOUS	Various	613659	Replace pavement markers at various locations in the St. Louis District.	0.00	0.00	0	595
ST. LOUIS CITY	RP IS64E TO 14TH ST	613576	Signal replacements at various locations in St. Louis City and St. Louis County.	0.67	1.54	0	1,875
ASSET MA	ANAGEN	IENT					
<u>County</u>	<u>Route</u>	<u>Number</u>	Description	<u>Length</u>	<u>Miles</u>	<u>Bridges</u>	<u>Cost</u> (\$1000)
		<u>Job</u>			Lane	Number of	Est Total

St. Louis District

		<u>Job</u>			<u>Lane</u>	<u>Number of</u>	Est Total
<u>County</u>	<u>Route</u>	<u>Number</u>	Description	<u>Length</u>	<u>Miles</u>	<u>Bridges</u>	<u>Cost</u> (\$1000)
CAPITAL I	MPRO	VEMENT	r				++
JEFFERSON	IS 55	6I3526B	Add lanes and bridge rehabilitations from 1.5 miles north of Rte. Z to 1 mile south of Rte. 67. Potential Design-Build. Project potentially involves various bridges.	8.80	39.27	0	106,697
ST. CHARLES	N OR 70	6I3337Z	Payback to St. Charles County for corridor improvements from Cave Springs to Fairgrounds, bridge rehabilitations over 170 at Zumbehl and Cave Springs and modify interchange configuration at First Capitol. \$7,500,000 Cost Share funds.	4.15	9.52	0	7,500
ST. CHARLES	RT Z	6P3604	Payment to Wentzville for additional lanes from Interstate Drive to Perry Cate Boulevard. Project involves bridge A2314. \$3,975,000 Cost Share funds.	1.10	2.56	1	5,700
ST. LOUIS	IS 270	6I3020C	Modify interchange configuration at Riverview Boulevard in St. Louis City. Project involves bridges A1024 and A1025.	0.74	0.64	2	27,097
CAPITAL IMP	ROVEME	NT Project	ts 4		51.99	3	146,994

St. Louis District

County	Route	Job Number	Description	<u>Length</u>	<u>Lane</u> <u>Miles</u>	<u>Number of</u> <u>Bridges</u>	<u>Est Total</u> <u>Cost</u> (\$1000)
ASSET IVI	ANAGEN	VIEINI					
FRANKLIN	MO 100	6P3635	Pavement resurfacing from Rte. OO to 0.8 mile east of Rte. 109.	8.68	26.72	0	13,607
FRANKLIN	MO 100	SL0035	Pavement resurfacing, pavement repairs and upgrade guardrails on eastbound lanes from Dubois Creek to Rte. AT.	7.19	15.06	0	2,757
FRANKLIN	MO 100	SL0036	Pavement resurfacing, pavement repairs and upgrade guardrail from Rte. AT to 0.7 mile east of Rte. OO.	8.62	18.61	0	2,532
FRANKLIN	MO 100	SL0060	Bridge rehabilitation from Rte. M to Old Highway 100. Project involves bridges H0353 and A7453.	0.65	2.67	2	1,232
FRANKLIN	MO 30	6S3435	Pavement resurfacing, bridge replacement, upgrade guardrail and upgrade pedestrian facilities to comply with the ADA Transition Plan from I-44 North Outer Road to Rte. PP. Project involves bridges H0995 and H0994.	31.42	95.76	2	29,309
FRANKLIN	IS 44	SL0038	Pavement resurfacing from the Crawford County line to Rte. 30.	14.86	61.90	0	6,031
FRANKLIN	IS 44	SL0048	Pavement resurfacing and upgrade guardrail from Rte. 100 to Viaduct Street.	4.75	29.47	0	5,024
FRANKLIN	IS 44	SL0063	Bridge rehabilitation at Rte. 50, Rte. AH and Outer Road 44. Project involves bridges L0930, A2018 and A2089.	0.13	0.40	3	712
FRANKLIN	N OR 44	653609	Pavement resurfacing, pavement repairs and upgrade guardrail from Crawford County line to Rte. 47 and South Outer Road from Rte. WW to Rte. AF.	17.93	36.10	0	5,265
FRANKLIN	MO 47	SL0033	Pavement resurfacing and upgrade guardrail from 0.1 mile north of Missouri Avenue to Rte. 100.	1.32	6.36	0	1,247

St. Louis District

<u>County</u>	<u>Route</u>	<u>Job</u> <u>Number</u>	Description	<u>Length</u>	<u>Lane</u> <u>Miles</u>	<u>Number of</u> <u>Bridges</u>	<u>Est Total</u> <u>Cost</u> (\$1000)
ASSET M	ANAGE	MENT					
FRANKLIN	US 50	6P2350	Intersection improvements from 0.4 mile west of Rte. AT to I-44. Project involves bridge A6361.	0.58	1.39	0	7,806
FRANKLIN	US 50	SL0047	Pavement resurfacing, pavement repairs and upgrade guardrail from the Gasconade County line to Rte. C and from Rte. BB to Independence Drive.	9.11	18.91	0	10,023
FRANKLIN	US 50	SL0067	Bridge rehabilitation over the Bourbeuse River. Project involves bridges A3961 and A4047.	0.27	1.40	2	4,248
FRANKLIN	RT A	SL0049	Pavement resurfacing and pavement repair from Rte. 100 to Rte. 47.	8.08	17.51	0	1,803
FRANKLIN	RT AB	SL0050	Pavement resurfacing and pavement repairs from end of state maintenance to I-44 North Outer Road.	2.04	4.07	0	303
FRANKLIN	RT AP	SL0031	Pavement resurfacing from Rte. NN to end of state maintenance.	0.75	1.50	0	168
FRANKLIN	RT F	SL0034	Pavement resurfacing and upgrade guardrail from Pacific Street to Rte. O.	2.08	4.16	0	1,307
FRANKLIN	RT K	SL0059	Bridge rehabilitation over the Meramec River and bridge replacements over the Brush Creek in two locations. Project involves bridges A3871, A8533 and A8534.	14.34	28.67	3	3,199
FRANKLIN	RT KK	653619	Pavement resurfacing from Rte. C to Rte. 185 and Rte. 185 to Rte. 100.	10.03	20.08	0	3,410
FRANKLIN	RT N	653630	Pavement resurfacing, pavement repairs and upgrade guardrail from Rte. O to Rte. 30 and Rte. O to end of state maintenance.	10.40	20.79	0	3,088

St. Louis District

County	Route	<u>Job</u> <u>Number</u> ₩ENT	Description	<u>Length</u>	<u>Lane</u> <u>Miles</u>	<u>Number of</u> <u>Bridges</u>	<u>Est Total</u> <u>Cost</u> (\$1000)
FRANKLIN	RT NN	SL0043	Pavement resurfacing and upgrade guardrail from Rte. O to Rte. 30.	10.26	20.53	0	2,265
FRANKLIN	RT O	SL0037	Pavement resurfacing, pavement repairs and upgrade guardrail from Rte. AT to Rte. F.	12.13	26.99	0	4,283
FRANKLIN	RT T	653611	Pavement resurfacing, pavement repairs and upgrade guardrail from Rte. 100 to Rte. 100.	14.98	29.95	0	4,871
FRANKLIN	RT VV	SL0068	Culvert rehabilitations on Rte. VV over Rohlfing Creek, Rte. UU over Buesher Creek, I-44 over Branch of Bourbeuse River, Rte. OO over Little Fox Creek and Rte. PP over Branch of Meramec River. Project involves culverts N0820, A4693, L0355, R0261 and N0351.	0.72	1.59	5	631
FRANKLIN	RT Y	6S2319	Bridge replacement over Cedar Fork Creek. Project involves bridge X0489.	0.22	0.44	1	1,796
FRANKLIN	RT YY	6S3369	Pavement repair and upgrade guardrail from Rte. Y to Rte. 185 and Rte. E from Gasconade County line to Rte. 100.	15.53	31.06	0	4,912
JEFFERSON	MO 110	SL0069	Bridge rehabilitation on Rte. 110 over Union Pacific Railroad and Joachim Creek and on Rte. 61 over Rock Creek. Project involves bridges A3616 and A4588.	0.45	1.51	2	1,888
JEFFERSON	MO 21	SL0044	Pavement resurfacing and upgrade guardrail from Rte. B to the Washington County line.	13.98	28.54	0	5,062
JEFFERSON	MO 231	SL0042	Pavement resurfacing and upgrade guardrail from the Meramec River to Rte. 61.	2.19	4.83	0	1,091
JEFFERSON	MO 30	SL0046	Pavement resurfacing and pavement repairs from Rte. PP to the St. Louis County line.	5.59	27.51	0	3,668

St. Louis District

County	Route	Job Number	Description	<u>Length</u>	<u>Lane</u> Miles	<u>Number of</u> <u>Bridges</u>	<u>Est Total</u> <u>Cost</u> (\$1000)
AJJET IVIA		VIEINI					
JEFFERSON	IS 55	613290	Bridge rehabilitation over the Meramec River. Project involves bridge A0609.	0.28	3.01	2	14,640
JEFFERSON	IS 55	613484	Replace structural signs from St. Genevieve County line to I-44.	43.20	295.49	0	4,921
JEFFERSON	IS 55	SL0005	Bridge deck sealing on various bridges in Jefferson County and Franklin County. Project involves various bridges.	67.51	212.65	39	1,711
JEFFERSON	US 61	653289	Bridge replacement over Joachim Creek between Scenic Drive and Herky-Horine Road. Slide repair north of Herky-Horine Road to Joachim Avenue. Project involves bridge K0294.	0.92	3.68	1	16,634
JEFFERSON	US 61	6\$3391	Add center turn lane and pavement resurfacing from Brandon Wallace Way to 6th Street in Crystal City.	1.08	4.42	0	3,416
JEFFERSON	US 61	653399	Pavement resurfacing, upgrade guardrail and upgrade pedestrian facilities to comply with the ADA Transition Plan from Rte. 67 to Rte. M. Project involves culverts G0511, G0512 and G0641.	10.97	45.08	3	13,389
JEFFERSON	US 61	6S3640	Signalize intersection and add intersection turn lanes at Miller Road and St. John's Church Road.	0.34	1.70	0	2,026
JEFFERSON	RT C	SL0040	Pavement resurfacing, pavement repairs and upgrade guardrail from Rte. B to Rte. Y.	4.66	9.32	0	1,898
JEFFERSON	RT CC	SL0041	Pavement resurfacing and upgrade guardrail from Rte. 67 to Rte. 110.	5.74	11.47	0	1,404
JEFFERSON	RT M	6S3652	Pavement resurfacing from Rte. 21 to Metropolitan Boulevard.	6.73	27.35	0	1,786

St. Louis District

<u>County</u>	<u>Route</u>	<u>Job</u> <u>Number</u>	Description	<u>Length</u>	<u>Lane</u> <u>Miles</u>	<u>Number of</u> <u>Bridges</u>	<u>Est Total</u> <u>Cost</u> (\$1000)
ASSET MA	ANAGE	MENT					
JEFFERSON	RT MM	6\$3575	Pavement resurfacing and upgrade guardrail from Rte. 30 to Buckeye Valley Road.	4.34	10.03	0	2,356
JEFFERSON	RT P	SL0039	Pavement resurfacing, pavement repairs and upgrade guardrail from Rte. A to Rte. 110.	8.62	17.32	0	1,446
JEFFERSON	RT PP	SL0045	Pavement resurfacing, pavement repairs and upgrade guardrail from end of Byrnes Mill Road to Rte. 30.	2.16	4.43	0	719
JEFFERSON	RT T	SL0066	Bridge rehabilitation at Plattin Creek. Project involves bridge A4789.	0.10	0.20	1	313
ST. CHARLES	MO 370	6P3551	Bridge rehabilitations between I-70 and Rte. 94. Project involves bridges A5308, A5309, A5322, A5323, A5326, A5327, A5116, A5123, A4999 and A5109.	0.30	2.23	10	6,554
ST. CHARLES	MO 370	6P3554	Bridge rehabilitation over the Missouri River. Project involves bridge A4557.	0.64	5.20	2	45,390
ST. CHARLES	MO 370	6P3612	Bridge rehabilitation over Premier Parkway and Salt River Road over Rte. 370. Project involves bridges A5321, A5493 and A5494. \$370,000 St. Peters funds.	0.12	0.35	3	1,939
ST. CHARLES	MO 370	6P3649	Pavement resurfacing from east of Elm Point Road to I-270.	7.05	46.10	0	19,509
ST. CHARLES	E OR 61	SL0014	Pavement resurfacing from Pitman Avenue to end of state maintenance.	0.55	1.10	0	126
ST. CHARLES	US 61	6P3331	Bridge rehabilitation at Pitman Avenue, I-70, I-64 and Rte. A in Wentzville. Project involves bridges A2755, A2756, L0428, A2543, L0624, A4236 and A4237.	0.24	0.87	7	6,946

St. Louis District

<u>County</u>	<u>Route</u>	<u>Job</u> <u>Number</u>	Description	<u>Length</u>	<u>Lane</u> <u>Miles</u>	<u>Number of</u> <u>Bridges</u>	<u>Est Total</u> <u>Cost</u> (\$1000)
ASSET MA	ANAGE	MENT					
ST. CHARLES	US 61	SL0019	Intersection safety upgrades at Rte. W, North Point Prairie Road, McHugh Road and Timber Trace Drive.	3.66	15.49	0	1,824
ST. CHARLES	IS 64	613479	Pavement repair, pavement preservation treatment and upgrade guardrail from west of Rte. DD to Rte. 94. Potential-Design Build.	5.18	23.67	0	2,431
ST. CHARLES	IS 64	613650	Replace structural signs from I-70 to the Mississippi River and on I-170 from I-270 to Eager Road.	51.95	345.74	0	5,359
ST. CHARLES	N OR 64	SL0013	Pavement resurfacing, upgrade guardrail and upgrade pedestrian facilities to comply with the ADA Transition Plan on disconnected sections from Warsen Avenue to Wolfrum Road and Rte. N from Spring Borough Drive to La Le Drive.	10.69	24.50	0	7,399
ST. CHARLES	N OR 64	SL0016	Bridge replacement over Peruque Creek. Project involves bridge J0991.	0.04	0.04	1	2,347
ST. CHARLES	US 67	6P3414	Payment to IDOT for inspection of stay cables on the Clark Bridge. Project involves bridge A4278.	0.19	0.74	1	751
ST. CHARLES	US 67	6P3570	Pavement repair, pavement resurfacing and replace signals from Rte. 367 to the Mississippi River bridge and outer road between Riverlands Way and the Mississippi River.	6.12	23.23	0	7,354
ST. CHARLES	US 67	6P3636	Add J-turns between Rte. 94 and the Missouri River.	1.27	5.29	0	2,146
ST. CHARLES	US 67	SL0088	Payback to IDOT for bridge deck sealing on the Clark Bridge over the Mississippi River. Project involves bridge A4278.	0.42	1.68	1	161
ST. CHARLES	US 67	SL0107	Bridge preventative maintenance and upgrade drainage on the Lewis Bridge. Project involves bridge A3047.	0.64	2.54	1	995

St. Louis District

<u>County</u>	<u>Route</u>	<u>Job</u> <u>Number</u>	Description	<u>Length</u>	<u>Lane</u> <u>Miles</u>	<u>Number of</u> <u>Bridges</u>	<u>Est Total</u> <u>Cost</u> (\$1000)
ASSET MA	NAGE	MENT					
ST. CHARLES	IS 70	610624	Road realignment from Wentzville Parkway to west of I-64/Rte. 61. Project involves bridges A4320 and A4323.	1.59	7.68	2	43,293
ST. CHARLES	MO 79	SL0015	Bridge rehabilitations at various locations in St. Charles County. Project involves bridges A4728, A7043, A2348, A8539, A6157, A6755, A7103 and H0141.	0.02	0.40	8	1,119
ST. CHARLES	MO 94	SL0011	Pavement resurfacing and upgrade guardrail from BNSF Railway to Rte. H/J.	6.70	13.41	0	982
ST. CHARLES	RT D	6S3480	Pavement preservation treatment from Rte. Z to Rte. 94 and Rte. H from Rte. 94 to Rte. J.	18.15	36.30	0	2,047
ST. CHARLES	RT D	SL0004	Culvert replacement 0.4 mile east of Rte. T. Project involves culvert T0755.	0.02	0.04	1	689
ST. CHARLES	RT N	6S3668	Payment to O'Fallon to construct dual left turn lanes at Rte. K. \$645,000 Cost Share funds.	1.00	4.24	0	655
ST. CHARLES	RT V	6S3487	Rebuild pavement and upgrade signage from Rte. 94 to end of state maintenance.	4.05	8.10	0	1,334
ST. CHARLES	RT W	6\$3564	Bridge rehabilitation over I-70. Project involves bridge A0795.	0.04	0.04	1	477
ST. CHARLES	RT Y	6S3607	Pavement resurfacing and pavement repairs from Flatwoods Road to Rte. 79.	6.04	12.09	0	1,506
ST. CHARLES	RT Z	SL0012	Pavement resurfacing and upgrade guardrail from Rte. N to Rte. D.	4.77	9.59	0	1,515

St. Louis District

<u>County</u>	<u>Route</u>	<u>Job</u> <u>Number</u>	Description	<u>Length</u>	<u>Lane</u> <u>Miles</u>	<u>Number of</u> <u>Bridges</u>	<u>Est Total</u> <u>Cost</u> (\$1000)
ASSET MA	ANAGE	VENT					
ST. LOUIS	MO 100	6P3274	Pavement resurfacing, upgrade pedestrian facilities to comply with the ADA Transition Plan, bridge rehabilitations and bridge replacements from Rte. 141 to I-270. Project involves bridges A0960, A5016, F0181 and F0182.	3.40	22.09	4	24,791
ST. LOUIS	MO 100	6P3274B	Bridge rehabilitation on westbound lanes over I-270 and Des Peres Road. Project involves bridge A5682.	0.02	1.30	1	1,509
ST. LOUIS	MO 109	SL0077	Pavement resurfacing from Rte. CC to Rte. 100.	4.73	11.48	0	2,388
ST. LOUIS	MO 115	6S3416	Pavement resurfacing and upgrade signals, drainage and pedestrian facilities to comply with the ADA Transition Plan from Rte. U to St. Louis City limits.	1.29	5.53	0	5,606
ST. LOUIS	MO 115	6S3416B	Upgrade pedestrian facilities from Rte. U to the St. Louis City limits. \$1,085,764 STBG- Urban and \$272,000 Pine Lawn funds.	1.29	5.53	0	1,389
ST. LOUIS	MO 115	6S3417	Pavement resurfacing, upgrade signal, drainage and pedestrian facilities to comply with the ADA Transition Plan from I-170 to North Hanley Road and Engler Avenue to Wood Avenue.	1.26	4.95	0	7,279
ST. LOUIS	MO 141	SL0017	Drainage upgrades at Casino Center Drive intersection.	0.30	0.60	0	350
ST. LOUIS	MO 141	SL0025	Bridge rehabilitations and painting over Rte. 370 at Taussig Avenue, West St. Louis Mills Boulevard and Rte. 141. Project involves bridges A4920, A7015 and A4919.	0.23	0.58	3	4,890
ST. LOUIS	MO 141	SL0026	Pavement resurfacing from Rte. 370 to I-70.	2.82	13.84	0	1,614
ST. LOUIS	MO 141	SL0028	Pavement resurfacing from Rider Trail South to South Riverport Drive.	1.40	7.90	0	2,161

St. Louis District

<u>County</u>	<u>Route</u>	<u>Job</u> <u>Number</u>	Description	<u>Length</u>	<u>Lane</u> <u>Miles</u>	<u>Number of</u> <u>Bridges</u>	<u>Est Total</u> <u>Cost</u> (\$1000)
ASSET M	ANAGE	VIENT					
ST. LOUIS	MO 141	SL0078	Pavement resurfacing from 0.1 mile north of St. Luke's Hospital Road to I-64.	0.94	6.26	0	450
ST. LOUIS	MO 141	SL0110	Signal optimization from I-64 to Gravois Bluffs Blvd. \$1,104,240 Congestion Mitigation and Air Quality Improvement Program funds.	11.56	76.06	0	1,382
ST. LOUIS	IS 170	613567	Bridge rehabilitation over I-64 ramps, Ladue Road, Galleria Parkway, Clayton Road and Brentwood Boulevard and bridge replacement at Forest Park Parkway. Project involves bridges A2779, A2780, A2782, A2788, A2790, A8011, A8012 and A8015.	0.26	2.02	11	10,571
ST. LOUIS	IS 170	613572	Bridge and culvert rehab and bridge paint over Page Ave, Woodson Rd and UP Railroad. Upgrade guardrail between Lackland and Midland. Sound abatement repairs near E Sherwood. Project involves bridges A3176, A2807, A2809 and culvert A2808.\$50,000 District Operation funds.	1.01	3.61	4	9,816
ST. LOUIS	IS 170	6I3624B	Bridge replacement on ramp from eastbound I-270 to eastbound I-170. Project involves bridge A3808.	0.16	0.24	1	2,635
ST. LOUIS	MO 180	6\$3311	Bridge replacement, ramp extensions and add sidewalk on St. Charles Rock Road at I-70. Project involves bridge L0887.	0.10	0.60	2	9,684
ST. LOUIS	MO 231	653631	Pavement and pedestrian improvements to comply with the ADA Transition Plan from St. Louis City limits to Franru Lane.	2.86	11.21	0	8,019
ST. LOUIS	MO 231	6S3632	Pavement resurfacing and upgrade pedestrian facilities to comply with the ADA Transition Plan from Franru Lane to Meramec River.	7.08	34.94	0	10,449
ST. LOUIS	IS 255	SL0074	Pavement preservation treatment from I-55 to the Mississippi River.	3.37	26.71	0	5,393
ST. LOUIS	MO 267	6S3397	Pavement resurfacing and upgrade pedestrian facilities to comply with the ADA Transition Plan from north of Lindbergh Boulevard to River City Boulevard. \$1,917,000 Statewide Transportation Alternatives funds.	3.90	17.02	0	10,836

St. Louis District

County	<u>Route</u>	<u>Job</u> <u>Number</u>	Description	<u>Length</u>	<u>Lane</u> <u>Miles</u>	<u>Number of</u> <u>Bridges</u>	<u>Est Total</u> <u>Cost</u> (\$1000)
ASSET M	ANAGEI						
ST. LOUIS	IS 270	613580	Pavement resurfacing from Rte. 367 to Chain of Rocks Bridge.	3.21	17.49	0	2,578
ST. LOUIS	IS 270	613618	Culvert rehabilitation at Rte. AC. Project involves culvert J0888.	0.02	0.14	1	313
ST. LOUIS	IS 270	SL0021	Bridge replacements and rehabilitations, pavement resurfacing, upgrade signals and drainage and add pedestrian facilities from Rte. 367 to Lilac Avenue and Dunn Road from Rte. 367 to Riverview Drive. Project involves bridges J0847, L0749, A0241 and J0493.	6.09	21.84	6	32,721
ST. LOUIS	IS 270	SL0022	Bridge rehabilitations over Norfolk Southern Railway, on Rte. 370 over Norfolk Southern Railway, on ramp from Missouri Bottom to I-270 and on Missouri Bottom over I-270. Project involves bridges A1070, A4898, A4899 and A4277.	0.52	2.45	4	4,105
ST. LOUIS	IS 270	SL0024	Pavement resurfacing and median barrier replacement from I-70 to I-170.	6.24	53.33	0	16,110
ST. LOUIS	IS 270	SL0053	Bridge rehabilitations between I-44 and I-55. Project involves bridges A0967, A1033, A4876, A4877, A1026, A5082, A1235, A1234 and A1233.	0.40	2.32	11	16,499
ST. LOUIS	MO 30	SL0081	Pavement resurfacing from Rte. 141 to the St. Louis City limits.	9.12	45.54	0	5,835
ST. LOUIS	MO 340	SL0076	Pavement resurfacing from I-270 to end of state maintenance.	7.71	40.26	0	6,257
ST. LOUIS	MO 364	SL0030	Bridge rehabilitation at Page Avenue over I-270. Project involves bridge A1243.	0.88	6.90	2	4,441
ST. LOUIS	MO 364	SL0093	Upgrade drainage from the I-270 on ramp to the Bennington Place. \$200,000 District Operation funds.	0.00	5.12	0	455

St. Louis District

<u>County</u>	<u>Route</u>	<u>Job</u> <u>Number</u>	Description Length		<u>Lane</u> <u>Miles</u>	<u>Number of</u> <u>Bridges</u>	<u>Est Total</u> <u>Cost</u> (\$1000)
ASSET M	ANAGE	MENT					
ST. LOUIS	MO 366	6S3582	Pavement resurfacing and upgrade pedestrian facilities to comply with the ADA Transition Plan from Geyer Road to St. Louis City limits and bridge replacement over Gravois Creek. Project involves bridge J0228.	6.67	31.12	1	28,133
ST. LOUIS	MO 370	6P3615	Bridge rehabilitation over Cowmire Creek, Ferguson Lane and Missouri Bottom Road. Project involves bridges A4895, A4896, A4886 and A5006.	1.65	10.20	5	4,475
ST. LOUIS	IS 44	SL0052	Bridge rehabilitations over Lindbergh Boulevard, Berry Road and Elm Avenue. Project involves bridges A1728, A1723 and A1715.	0.11	0.89	6	6,979
ST. LOUIS	IS 44	SL0054	Bridge rehabilitations between Eureka and Fenton. Project involves bridges A3856, A0775, J0255, L0704, A3996, A3638, A1797, L0761, A4285, L0932 and A4288.	0.39	1.24	12	20,979
ST. LOUIS	IS 55	613565	Bridge painting from 1.2 miles east of Lindbergh Boulevard to 0.4 mile south of Arsenal Street. Project involves bridges A0607, A0591, A1057, A1076, A1276 and A1085.	7.79	64.80	9	7,743
ST. LOUIS	US 61	6S3578	Pavement resurfacing and upgrade pedestrian facilities to comply with the ADA Transition Plan from the Meramec River to 0.1 mile north of Lindbergh Boulevard.	4.45	21.07	0	12,828
ST. LOUIS	IS 64	613538	Bridge rehabilitation over the Missouri River. Project involves bridge A4017.	0.48	1.46	1	6,232
ST. LOUIS	US 67	6P3623	Pavement resurfacing, replace signal, upgrade guardrail and upgrade pedestrian facilities to comply with the ADA Transition Plan from Rte. 367 to Rte. AC.	3.94	19.98	0	6,558
ST. LOUIS	US 67	6S3557	Pavement resurfacing and upgrade pedestrian facilities to comply with the ADA Transition Plan from I-70 to Rte. D.	3.44	16.43	0	9,193
ST. LOUIS	US 67	653621	Bridge rehabilitation over Rte. 180. Project involves bridge J0845.	0.06	0.26	1	2,539

St. Louis District

<u>County</u>	<u>Route</u>	<u>Job</u> <u>Number</u>	Description Length		<u>Lane</u> <u>Miles</u>	<u>Number of</u> <u>Bridges</u>	<u>Est Total</u> <u>Cost</u> (\$1000)
ASSET M	ANAGE	MENT					
ST. LOUIS	US 67	6S3625	Pavement resurfacing and upgrade pedestrian facilities to comply with the ADA Transition Plan from Rte. AC to Candle Light Lane.	3.80	19.72	0	7,729
ST. LOUIS	US 67	6S3669	Bridge rehabilitation over two locations of Coldwater Creek and over Lynn Haven Lane. Project involves bridges A1072, A1074 and A4514.	0.16	0.73	3	8,430
ST. LOUIS	US 67	SL0029	Pavement resurfacing and signal upgrades from I-270 to Missouri Bottom Road.	1.73	11.42	0	4,151
ST. LOUIS	IS 70	613571	Bridge painting at I-170 interchange. Project involves bridges A2999, A3000, A3001, A3002, A3003, A3004, A3005, A3007, A3008, A4226, L0810 and A4282.	0.52	1.87	12	11,851
ST. LOUIS	IS 70	613617	Replace lighting at the I-270 interchange.	1.91	13.49	0	2,280
ST. LOUIS	IS 70	613654	Bridge replacement over I-270. Project involves bridge A0093.	0.20	1.20	1	7,465
ST. LOUIS	IS 70	SL0075	Pavement resurfacing, pavement preservation treatment and upgrade guardrail from 0.24 mile west of Goodfellow Boulevard to Kingshighway Boulevard.	2.34	15.79	0	1,325
ST. LOUIS	RT AB	653633	Pavement resurfacing and upgrade pedestrian facilities to comply with the ADA Transition Plan from 0.1 mile west of Rte. 141 to I-270.	3.23	7.55	0	5,851
ST. LOUIS	RT AC	6S3569	Pavement resurfacing and upgrade pedestrian facilities to comply with the ADA Transition Plan from south of Pershall Road to north of St. Cyr Road. \$1,831,000 Statewide Transportation Alternatives funds.	2.42	12.08	0	11,324
ST. LOUIS	RT AC	6S3648	Pavement resurfacing from I-270 to Lindberg Boulevard.	3.30	16.90	0	6,296

St. Louis District

<u>County</u>	<u>Route</u>	<u>Job</u> <u>Number</u>	Description	<u>Length</u>	<u>Lane</u> <u>Miles</u>	<u>Number of</u> <u>Bridges</u>	<u>Est Total</u> <u>Cost</u> (\$1000)
ASSET M	ANAGEN	IENT					
ST. LOUIS	RT BA	SL0080	Pavement resurfacing from Rte. 109 north to Rte. 109 south.	3.38	6.76	0	1,525
ST. LOUIS	RT D	6S3215B	Pavement resurfacing and upgrade pedestrian facilities to comply with the ADA Transition Plan from west of Pennsylvania Avenue to St. Louis City limits. \$104,000 District Operation funds.	1.42	6.83	0	5,907
ST. LOUIS	RT D	6S3438	Pavement resurfacing from St. Louis City limits to Tucker Boulevard.	5.78	32.20	0	5,377
ST. LOUIS	RT D	653626	Bridge replacement over Rte. 67. Project involves bridge A0650.	0.88	4.91	1	8,685
ST. LOUIS	RT D	SL0027	Pavement resurfacing from Rte. 67 to I-170.	3.19	16.66	0	4,260
ST. LOUIS	RP IS270E TO IS70W	SL0086	Bridge replacements from I-270 eastbound to I-70 westbound and I-270 westbound to I-70 eastbound. Project involves bridges A3764 and A3766.	0.06	0.38	2	25,683
ST. LOUIS	RP IS64E TO IS170W	613634	Bridge rehabilitation on ramps between I-170 and I-64. Project involves bridges A8013 and A8014.	0.24	0.51	2	551
ST. LOUIS	RP IS64W TO LONG RD	SL0070	Bridge replacement for Long Road over I-64. Project involves bridge A2170.	0.07	0.07	1	2,557
ST. LOUIS	RT N	6\$3519	Pavement resurfacing and upgrade pedestrian facilities to comply with the ADA Transition Plan from Dunn Road to Thoroughman Avenue.	1.71	7.25	0	5,856
ST. LOUIS	RT N	6S3599	Pavement resurfacing and upgrade pedestrian facilities to comply with the ADA Transition Plan from Hawkesbury Drive to Rte. 115. \$56,882 DEMO ID MO116.	1.95	8.91	0	7,551

St. Louis District

County	Route ANAGEN	<u>Job</u> Number NENT	Description	<u>Length</u>	<u>Lane</u> <u>Miles</u>	<u>Number of</u> <u>Bridges</u>	<u>Est Total</u> <u>Cost</u> (\$1000)
ST. LOUIS	CST NORTH HANLEY RD	SL0023	Bridge rehabilitation over I-70. Project involves bridge A6175.	0.08	0.36	1	1,451
ST. LOUIS	RT U	6S3655	Pavement resurfacing from West Florissant Avenue to Woodrow Avenue.	2.29	10.64	0	4,340
ST. LOUIS CITY	MO 100	SL0073	Pavement resurfacing from the St. Louis City limits to I-44.	6.76	34.49	0	3,364
ST. LOUIS CITY	IS 270	613264	Payment to IDOT for bridge replacement at Chain of Rocks Bridge over the Mississippi River. Project involves bridge A0890.	0.42	1.84	1	112,963
ST. LOUIS CITY	IS 44	653443	Bridge replacements at various locations over I-44 from Holmes Avenue to Shrewsbury Avenue and Macklind Avenue to Nebraska Avenue. Project involves bridges A2322, A3263, A2257, A1736, A1732, A1730, A2092, A1726, A1721, A1720, A1725 and A1729.	7.66	57.03	13	37,237
ST. LOUIS CITY	IS 64	SL0064	Pavement resurfacing, upgrade guardrail and upgrade pedestrian facilities to comply with the ADA Transition Plan from Sarah Street to 21st Street.	2.09	14.04	0	1,198
ST. LOUIS CITY	IS 70	613662	Bridge washing at various locations in the St. Louis District. Project involves bridges A1850, A4936, A5585 and A6500. \$209,100 IDOT funds.	1.47	9.16	5	785
ST. LOUIS CITY	IS 70	SL0084	Bridge rehabilitation on the Stan Musial Veterans Memorial Bridge. Project involves bridge A6500. \$466,000 IDOT funds.	0.53	2.26	1	1,338
ST. LOUIS CITY	MO 799	6\$3531	Payment to IDOT for deck sealing on the Martin Luther King Bridge. Project involves bridge A4856.	0.36	0.36	1	86
ST. LOUIS CITY	RT H	653278	Pavement resurfacing from Adelaide Avenue to west of Riverview Drive and Hall Street intersection.	3.65	18.14	0	6,669

St. Louis District

County	Route	Job Number	Description	<u>Length</u>	<u>Lane</u> <u>Miles</u>	<u>Number of</u> <u>Bridges</u>	<u>Est Total</u> <u>Cost</u> (\$1000)
ST. LOUIS CITY		SL0065	Pavement resurfacing from I-270 to Hall Street.	3.54	9.36	0	3,309
ST. LOUIS CITY	CST WEBER RD	653442	Bridge replacements and ramp realignment on Weber Road, Loughborough Avenue over I-55, northbound I-55 exit and on ramp at Loughborough Avenue. Project involves bridges A0918 and A1077.	0.13	0.56	3	11,326
ST. LOUIS CITY	CST WEST FLORISSANT AVE	6\$3552	Bridge rehabilitations over Terra West Belt Railroad and on Rte. 366 and Rte. 30 over the River Des Peres Drainage Channel. Project involves bridges A0482, A3208, A7167 and A7168.	0.39	0.96	4	2,525
VARIOUS	Various	6P3332	Job Order Contracting for asphalt pavement improvements at various major route locations in the St. Louis District.	0.00	0.00	0	2,565
VARIOUS	Various	6P3447	Job Order Contracting for bridge repairs at various major route locations in the St. Louis District.	0.00	0.00	1	2,495
VARIOUS	Various	6P3448	Job Order Contracting for fence repair at various locations in the St. Louis District.	0.00	0.00	0	502
VARIOUS	Various	6P3450	Job Order Contracting for guard cable repair at various locations in the St. Louis District.	0.00	0.00	0	996
VARIOUS	Various	6P3454	Job Order Contracting for concrete pavement improvements at various major route locations in the St. Louis District.	0.00	0.00	0	2,323
VARIOUS	Various	6P3459	Job Order Contracting for guardrail repair at various locations in St. Charles County.	0.00	0.00	0	911
VARIOUS	Various	6P3462	Job Order Contracting for guardrail repair at various locations in Franklin and Jefferson Counties.	0.00	0.00	0	911

St. Louis District

<u>County</u>	<u>Route</u>	<u>Job</u> <u>Number</u>	Description	<u>Length</u>	<u>Lane</u> <u>Miles</u>	<u>Number of</u> <u>Bridges</u>	<u>Est Total</u> <u>Cost</u> (\$1000)
ASSET M	ANAGEI	VIENI					
VARIOUS	Various	6P3510	Upgrade pedestrian facilities to comply with the ADA Transition Plan throughout the St. Louis District. Potential Design-Build.	0.00	0.00	0	22,728
VARIOUS	Various	6P3510B	Upgrade pedestrian facilities to comply with the ADA Transition Plan throughout the St. Louis District. Potential Design-Build.	0.00	0.00	0	8,261
VARIOUS	Various	6P3639	Job Order Contracting for guardrail repair at various locations in St. Louis City and St. Louis County.	0.00	0.00	0	3,966
VARIOUS	Various	6P3643	Upgrade striping and signage for wrong way countermeasures at various locations in the St. Louis District.	0.00	0.00	0	594
VARIOUS	Various	SL0097	Job Order Contracting for asphalt pavement improvements at various major route locations in the St. Louis District.	0.00	0.00	0	2,795
VARIOUS	Various	SL0098	Job Order Contracting for bridge repairs at various major route locations in the St. Louis District.	0.00	0.00	1	2,635
VARIOUS	Various	SL0099	Job Order Contracting for concrete pavement improvements at various major route locations in the St. Louis District.	0.00	0.00	0	2,446
VARIOUS	Various	SL0100	Job Order Contracting for fence repair at various locations in the St. Louis District.	0.00	0.00	0	528
VARIOUS	Various	SL0101	Job Order Contracting for guard cable repair at various locations in the St. Louis District.	0.00	0.00	0	1,050
VARIOUS	Various	SL0102	Job Order Contracting for guardrail repair at various locations in St. Louis City and St. Louis County.	0.00	0.00	0	4,189

St. Louis District

		Job			<u>Lane</u>	Number of	Est Total
<u>County</u>	<u>Route</u>	<u>Number</u>	Description	<u>Length</u>	Miles	<u>Bridges</u>	<u>Cost</u> (\$1000)
ASSET M	ANAGE	MENT					
VARIOUS	Various	SL0103	Job Order Contracting for guardrail repair at various locations in Franklin and Jefferson Counties.	0.00	0.00	0	961
VARIOUS	Various	SL0104	Job Order Contracting for guardrail repair at various locations in St. Charles County.	0.00	0.00	0	961
ASSET MAN	AGEMENT	Projects	162		2,781.00	242	1,064,292

St. Louis District

<u>County</u>	<u>Route</u>	<u>Job</u> <u>Number</u>	Description	<u>Length</u>	<u>Lane</u> <u>Miles</u>	<u>Number of</u> <u>Bridges</u>	<u>Est Total</u> <u>Cost</u> (\$1000)
CAPITAL I	MPRO	/EMEN1	Г стала с				
FRANKLIN	MO 47	SL0082	Safety and capacity improvements from Washington to St. Clair (Phase I). Potential Design-Build.	12.37	27.75	0	85,742
ST. CHARLES	MO 370	6P3603	Add interchange flyover ramp onto westbound Salt River Road. \$6,274,309 Cost Share and \$7,499,310 St. Peters funds.	0.56	2.24	0	15,376
ST. CHARLES	US 61	SL0083	Safety and operational improvements from Lincoln County to I-64 (Phase I). Potential Design-Build.	6.04	25.12	0	46,131
ST. CHARLES	IS 64	613033	Capacity improvements from I-70 to Rte. K. Potential Design-Build. Project involves bridges A1456 and A6754.	9.99	43.30	2	43,968
ST. CHARLES	IS 64	SL0057	Interchange improvements at I-64 and I-70 interchange (Phase 1). Potential Design-Build.	6.57	33.51	6	92,939
ST. LOUIS	MO 100	SL0091	Payment to Wildwood to add J-turns at Rte. T and Pond Road. \$1,495,000 Cost Share funds.	1.19	5.02	0	1,505
ST. LOUIS	IS 270	613020D	Add lanes and bridge replacement from Lilac Avenue to Rte. H. Project involves bridge A0221.	1.43	5.70	1	13,047
ST. LOUIS	IS 70	SL0058	Corridor improvements from the Missouri River to Rte. 67. Potential Design-Build. Project involves various bridges.	6.97	57.33	25	58,927
ST. LOUIS CITY	IS 64	SL0087	Bridge rehabilitation and reconfigure ramps from Kingshighway to Jefferson (Partial). Project involves bridge A3651.	2.55	18.43	1	18,820
CAPITAL IMP	ROVEME	NT Project	s 9		218.38	35	376,455

Fiscal Years 2023 - 2027

Totals St. Louis District

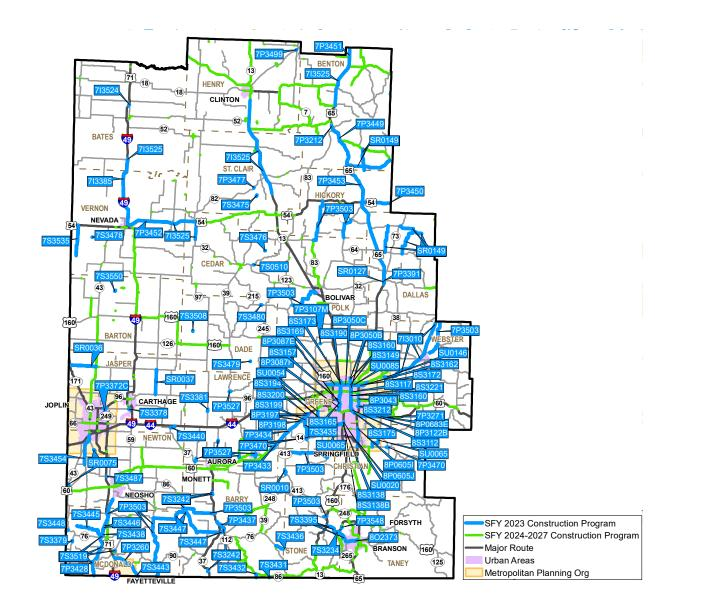
District	<u>Number of</u> <u>Projects</u>	<u>Length</u>	<u>Lane</u> <u>Miles</u>	<u>Number of</u> <u>Bridges</u>	<u>Est Total</u> <u>Cost(\$1000)</u>
ST. LOUIS	243	1,095.09	4,804.10	456	2,045,971
Other Projects*	42				61,505
Garvee Payments**	3				362,669
Totals	288				2,470,145

*Other projects are not considered Asset Management or Capital Improvement projects therefore included as total only. Other projects include such things as emergency response operations, Intelligent Transportation System (ITS) operations, and on-call work zone enforcement.

**GARVEE Payments are debt repayments for Safe and Sound, I-64 and Mississippi River Bridge. Includes programmed totals prior to fiscal year 2023.

SOUTHWEST DISTRICT

Contact Information





MoDOT Southwest District Office

3025 East Kearney St. Springfield, MO 65803

(417) 895-7605

District Engineer: Steve Campbell

Southwest District

<u>County</u>	<u>Route</u>	<u>Job</u> <u>Number</u>	Description	<u>Length</u>	<u>Lane</u> <u>Miles</u>	<u>Number of</u> <u>Bridges</u>	<u>Est Total</u> <u>Cost</u> (\$1000)
ASSET M	ANAGE	VIENT					
BARRY	BU 37	7P3437	Pavement resurfacing from Rte. 37 to 5th Street in Cassville.	3.42	6.83	0	718
BARRY	RT C	753242	Upgrade pedestrian facilities to comply with the ADA Transition Plan in Purdy, on Rte. A and Rte. 86 in Wheaton, on Rte. DD in Seligman and on Bus. 37 in Cassville.	2.66	4.41	0	1,139
BARRY	RT H	7S3431	Pavement resurfacing from Rte. 86 to the Arkansas State line.	0.27	0.55	0	70
BARRY	RT P	7\$3432	Pavement resurfacing from Rte. 86 to the Arkansas State line.	1.00	2.01	0	135
BARRY	RT YY	7S3436	Pavement resurfacing from Rte. 39 to Big Bay Road.	2.75	5.54	0	414
BARTON	RT W	7\$3550	Replace culverts and install guardrail over Buck's Run Creek 0.7 mile south of Rte. V. Project involves bridges T1067 and T1068.	0.01	0.01	2	820
BATES	IS 49	713385	Pavement resurfacing from Rtes. A and B in Rich Hill to Rte. 54 in Nevada.	18.50	75.64	0	9,425
BATES	IS 49	713524	Bridge rehabilitation over Loop 49 and Missouri and Northern Arkansas Railroad north of Butler. Project involves twin bridges A1992.	0.30	1.20	2	3,204
BENTON	US 65	7P3212	Pavement resurfacing from the Osage River in Warsaw to 0.4 mile south of Rte. MM.	4.05	8.10	0	1,271
BENTON	US 65	7P3449	Pavement resurfacing from 0.2 mile south of Rte. MM to Rte. AA.	8.53	17.24	0	1,715

Southwest District

County	<u>Route</u>	Job Number	Description	<u>Length</u>	<u>Lane</u> <u>Miles</u>	<u>Number of</u> <u>Bridges</u>	<u>Est Total</u> <u>Cost</u> (\$1000)
ASSET MA	ANAGEI	VIENI					
BENTON	US 65	7P3451	Pavement resurfacing on southbound lanes from Rte. 52 north junction to 0.8 mile north of Rte. 52 south junction.	4.28	8.56	0	593
BENTON	US 65	7P3453	Pavement resurfacing from Rte. AA to Rte. 32 in Dallas County and add southbound left turn lane at Victory Road north of Buffalo.	33.64	70.04	0	4,806
BENTON		SR0149	Pavement resurfacing including Rte. VV from Rte. 7 to 1 mile south of Rte. AA and on Rtes. U, T, YY and Rte. E from Rte. 73 to Rte. T in Dallas County.	41.17	82.34	0	5,620
CEDAR	RT AA	7S3476	Bridge replacement over South Fork Turkey Creek 4 miles north of Rte. M. Project involves bridge N0490.	0.11	0.23	1	1,091
CEDAR	RT M	7S0510	Bridge replacement over Bear Creek 0.9 mile east of Rte. 32. Project involves bridge P0360.	0.13	0.25	1	1,576
CHRISTIAN	US 160	853138	Add intersection turn lanes, replace signals and upgrade striping and signage at Rte. CC near Nixa.	0.31	1.50	0	6,381
CHRISTIAN	US 160	8S3138B	Bridge rehabilitation on northbound bridge over the James River and add turn lanes and replace signal at Rte. AA. Project involves bridge A1198.	0.41	1.81	1	5,666
CHRISTIAN	US 60	7P3470	Upgrade pedestrian facilities to comply with the ADA Transition Plan in Billings, on Rte. ZZ in Marionville, on Rte. 14 and Rte. K in Clever and on Rte. 14 and Rte. PP in Sparta.	2.94	6.80	0	441
CHRISTIAN	RT AA	SU0065	Pavement preservation treatment from Rte. 160 to Blue Springs Road (end of state maintenance) and on Rte. JJ from Rte. 125 to Rte. 14.	7.21	14.42	0	222
CHRISTIAN	RT P	7\$3435	Pavement resurfacing and add rumblestripes from County Road 194 in Republic to Rte. 14 in Clever.	4.23	8.45	0	689

Southwest District

<u>County</u>	<u>Route</u>	<u>Job</u> <u>Number</u>	Description	<u>Length</u>	<u>Lane</u> <u>Miles</u>	<u>Number of</u> <u>Bridges</u>	<u>Est Total</u> <u>Cost</u> (\$1000)
ASSET M		MENT					
DADE	MO 215	7S3480	Bridge rehabilitation over Stockton Lake 1.3 miles west of Bona. Project involves bridge A2083.	0.35	0.70	1	1,077
DADE	RT D	7S3508	Bridge replacement over Horse Creek. Project involves bridge P0844.	0.22	0.45	1	1,255
DADE	RT K	7S3479	Bridge replacement over Jordan Creek near Everton. Project involves bridge N0280.	0.12	0.25	1	1,416
DALLAS	US 65	7P3391	Pavement resurfacing from north of Rte. 32 to north of Ash Street in Buffalo.	1.03	3.13	0	286
DALLAS	US 65	SR0127	Upgrade pedestrian facilities to comply with the ADA Transition Plan from Rte. 32 to 0.1 mile south of Truman Road in Buffalo. \$372,000 Statewide Transportation Alternatives funds.	0.88	2.64	0	1,002
GREENE	MO 13	8P3087E	Add lanes, improve pedestrian access and replace signal on Kansas Expressway at Sunset Street in Springfield. \$278,200 Springfield and \$1,112,800 STBG-Urban funds.	0.37	1.17	0	2,782
GREENE	MO 13	8P3087F	Add lanes, improve pedestrian access and replace signal on Kansas Expressway at Walnut Lawn Street in Springfield. \$404,500 Springfield and \$1,324,800 STBG-Urban funds.	0.45	1.81	0	3,457
GREENE	MO 13	8S3165	Pavement resurfacing on Kansas Expressway from north of I-44 to Rte. 60 (James River Freeway). \$3,839.99 DEMO ID MO250.	7.62	33.16	0	3,308
GREENE	MO 13	853173	Upgrade pedestrian facilities to comply with the ADA Transition Plan and add sidewalks at various locations on Kansas Expressway from north of I-44 to Rte. 60 (James River Freeway). \$149,703 Springfield, \$598,809 STBG-Urban and \$329,000 Statewide Trans. Alt. funds.	7.62	33.25	0	5,470
GREENE	US 160	SU0020	Bridge deck sealing on northbound bridge over James River Overflow south of Springfield. Project involves bridge A1199.	0.16	0.34	1	166

Southwest District

<u>County</u>	<u>Route</u>	<u>Job</u> <u>Number</u>	Description	<u>Length</u>	<u>Lane</u> <u>Miles</u>	<u>Number of</u> <u>Bridges</u>	<u>Est Total</u> <u>Cost</u> (\$1000)
ASSET M	ANAGEN	ЛЕМТ					
GREENE	MO 413	853157	Bridge replacement, add sidewalks and upgrade pedestrian facilities to comply with the ADA Transition Plan on Sunshine Street from 0.1 mile east of Scenic Avenue to Rte. 13 (Kansas Expressway) in Springfield. Project involves bridge H0945.	0.61	3.33	1	5,888
GREENE	IS 44	SU0146	Rebuild pavement on the westbound lanes from 2.1 miles east of of Rte. 125 to 0.7 mile east of Rte. 125 near Strafford.	1.37	2.74	0	1,949
GREENE	LP 44	8P3050B	Pavement resurfacing on Glenstone Avenue from Evergreen Street to BNSF Railway and on Rte. H from north of Stoneridge Street to McClernon Street in Springfield.	3.19	15.26	0	1,212
GREENE	S OR 60	853175	Upgrade pedestrian facilities to comply with the ADA Transition Plan on Nature Center Way from 0.1 mile east of Republic Road to end of route.	0.82	0.82	0	508
GREENE	US 60	7P3271	Pavement resurfacing from 0.5 mile east of Rte. 125 to 0.2 mile west of Rte. VV in Rogersville.	2.90	12.68	0	1,027
GREENE	US 60	8P3122B	Pavement resurfacing from Highland Springs Boulevard east of Springfield to west of Rte. 125 in Rogersville.	4.94	20.80	0	2,266
GREENE	US 60	8P3197	Railroad crossing safety improvements at various locations from County Rd. 194 west of Republic to O'Neal St. and at BNSF Railway crossings on Main St., Hampton Ave., Hines St. and Rte. 174 in Republic. \$394,000 CRISI Program and \$395,000 GCSA funds.	1.82	4.74	0	850
GREENE	US 60	8P3198	Pavement resurfacing from County Road 194 to 0.7 mile west of Illinois Street in Republic.	0.83	1.43	0	245
GREENE	US 60	8P0683E	Add interchange at Rte. 125 in Rogersville. \$4,008,000 Open Container, \$1,000,000 Rogersville and \$1,000,000 Greene County funds.	0.97	3.76	0	25,133
GREENE	BU 65	853112	Pavement resurfacing on Glenstone Avenue from Battlefield Road to Rte. 60 (James River Freeway) and on Nature Center Way at Reed Avenue in Springfield.	1.55	10.19	0	888

Southwest District

County	Route	Job Number	Description	<u>Length</u>	<u>Lane</u> <u>Miles</u>	<u>Number of</u> <u>Bridges</u>	<u>Est Total</u> <u>Cost</u> (\$1000)
GREENE	BU 65	853117	Pavement resurfacing on Glenstone Avenue from BNSF Railway south of Loop 44 (Chestnut Expressway) to Battlefield Road in Springfield.	3.69	19.37	0	1,493
GREENE	BU 65	853160	Modify access, signals, ADA Transition Plan improvements and replace bus stop pads from Valley Water Mill Rd. to Rte. 60 in Springfield. \$677,000 Open Container, \$315,000 Statewide Trans. Alt., \$315,434 STBG-Urban, \$78,859 Springfield and \$67,500 CU Transit funds.	8.10	43.96	0	9,137
GREENE	US 65	8P3043	Pavement resurfacing on various sections at the Rte. D (Sunshine Street) interchange.	0.52	4.11	0	405
GREENE	US 65	8P3242	Concrete repairs at various locations from Rtes. A and KK to 0.9 mile south of Rte. F in Ozark and on Rte. 60 at various locations from County Road 194 near Republic to Rte. 125 in Rogersville.	48.96	228.29	0	633
GREENE	MO 744	813243	Replace signs at various locations on Rte. 744 (Kearney Street), Loop 44 (Chestnut Expressway), Bus. 65 (Glenstone Avenue), Rte. 13 (Kansas Expressway), Rte. 413 (Sunshine Street) and Rte. 160 (West Bypass) in Greene and Christian Counties.	74.59	333.98	0	447
GREENE	MO 744	8P3050C	Pavement resurfacing on Kearney Street from Rte. 13 (Kansas Expressway) to Loop 44 (Glenstone Avenue).	2.64	13.45	0	795
GREENE	MO 744	853149	Upgrade pedestrian facilities to comply with the ADA Transition Plan on Kearney Street at various locations between Rte. 13 (Kansas Expressway) and Loop 44 (Glenstone Avenue) in Springfield.	2.69	13.49	0	2,879
GREENE	MO 744	853162	Pavement resurfacing from east of Loop 44 (Glenstone Avenue) to Mulroy Road and on Mulroy Road from Rte. OO to I-44.	4.66	17.23	0	1,646
GREENE	MO 744	853169	Pavement resurfacing on Kearney Street from Springfield-Branson National Airport to west of Rte. 13 (Kansas Expressway) in Springfield.	3.73	14.74	0	908
GREENE	MO 744	853172	Upgrade pedestrian facilities to comply with the ADA Transition Plan at various locations on Kearney Street from east of Loop 44 (Glenstone Avenue) to LeCompte Road.	2.44	12.14	0	2,266

Southwest District

County	<u>Route</u>	<u>Job</u> <u>Number</u>	Description	<u>Length</u>	<u>Lane</u> <u>Miles</u>	<u>Number of</u> <u>Bridges</u>	<u>Est Total</u> <u>Cost</u> (\$1000)
ASSET N	IANAGEN	IENT					
GREENE	MO 744	SU0085	Add lanes and modify signals on Kearney Street from Springfield-Branson National Airport to LeCompte Avenue.	9.04	41.77	0	2,272
GREENE	MO 744	853190	Upgrade pedestrian facilities to comply with the ADA Transition Plan on Kearney Street from Rte. 160 (West Bypass) to Rte. 13 (Kansas Expressway) in Springfield.	1.94	9.63	0	2,524
GREENE	CST BATTLEFIELD RD	853212	Pavement resurfacing from Moulder Avenue to Ruskin Avenue in Springfield. \$416,098 Springfield funds.	0.70	3.39	0	768
GREENE	RT BB	7P3107M	Bridge replacement over the Little Sac River 3.4 miles west of Rte. 13. Project involves bridge K0818.	0.07	0.13	1	2,286
GREENE	CST CHERRY ST	853221	Pavement resurfacing, upgrade pedestrian facilities to comply with the ADA Transition Plan and bridge rehabilitation over Rte. 65 from Ingram Mill Avenue to Eastgate Avenue in Springfield. Project involves bridge A1652.	0.17	0.35	1	269
GREENE	RT P	853199	Pavement resurfacing from Rte. 60 to County Road 194 in Republic.	1.15	2.30	0	198
GREENE	RT P	853200	Upgrade pedestrian facilities to comply with the ADA Transition Plan from Rte. 60 to Grace Street and on Rte. 174 from Lindsey Avenue to Walnut Avenue in Republic.	1.45	2.90	0	352
GREENE	RT ZZ	SU0054	Add bicycle and pedestrian trail from Rte. M to County Road 182 in Republic. \$1,246,730 Coronavirus Response and Relief Supplemental Appropriations Act, \$169,400 STBG Large Urban and \$42,350 Ozark Greenways funds.	0.00	1.56	0	1,872
GREENE	RT ZZ	853194	Add roundabout on Wilson's Creek Boulevard at County Road 182. \$870,000 Federal Lands Access Program and \$100,000 National Parks Service funds.	0.34	0.67	0	1,717
HENRY	MO 13	713525	Concrete repairs including St. Clair County and on Rte. 65 in Benton County, Rte. 32 in Cedar County, Rte. 54 in Vernon County and on interchange ramps at I-49 and Rte. B in Bates County.	31.28	130.91	0	1,504

Southwest District

County	Route	<u>Job</u> <u>Number</u>	Description	<u>Length</u>	<u>Lane</u> <u>Miles</u>	<u>Number of</u> <u>Bridges</u>	<u>Est Total</u> <u>Cost</u> (\$1000)
HENRY	MO 52	7P3499	Bridge replacement over the Katy Trail in Windsor. Project involves bridge K0930.	0.06	0.12	1	1,122
HICKORY	US 54	7P3450	Pavement and bridge resurfacing from west of Rte. D to 1.8 miles east of Rte. BB. Project involves bridge K0091.	8.27	16.54	1	1,821
HICKORY	MO 64	7P3503	Pavement preservation treatment including Rte. 83; Rtes. T and 83 in Polk County; Rtes. M and 76 in Stone County; Rtes. 76, E and BB in McDonald County; Rte. CC in Webster County and Rte. W in Barry County.	83.40	167.70	0	2,629
JASPER	MO 249	7P3372C	Repair slide at Rte. 171 in Carterville.	2.50	8.01	0	3,203
JASPER	LP 44	7S3440	Pavement resurfacing on High Street from Rte. 37 to I-44 and upgrade pedestrian facilities to comply with the ADA Transition Plan at the 5th Street and 9th Street intersections in Sarcoxie.	1.45	2.91	0	394
JASPER	RT BB	SR0037	Pavement resurfacing and add rumblestripes from Rte. N to Rte. 96.	6.64	13.29	0	1,536
JASPER	RT M	SR0036	Pavement resurfacing and add rumblestripes from Rte. 171 to Rte. 43.	6.90	13.80	0	2,073
LAWRENCE	BU 60	7P3527	Upgrade pedestrian facilities to comply with the ADA Transition Plan on Bus. 60 and Rte. 39 in Aurora, on Rte. H in Freistatt, on Rte. DD and Rte. 39 in Miller, on Loop 44 in Mt. Vernon, on Rte. 37 and Rte. 97 in Pierce City and on Rte. P in Verona.	4.85	10.94	0	3,104
LAWRENCE	US 60	7P3433	Railroad crossing safety improvements at various locations from Western Avenue in Marionville to County Road 194 west of Republic. \$1,689,000 Consolidated Rail Infrastructure and Safety Improvements Program and \$1,519,000 Grade Crossing Safety Account.	10.69	27.48	0	3,263
LAWRENCE	US 60	7P3434	Pavement resurfacing and add turn lanes at various locations from 0.1 mile east of Western Avenue in Marionville to County Road 194 west of Republic.	10.60	27.24	0	3,798

Southwest District

<u>County</u>	<u>Route</u>	<u>Job</u> <u>Number</u>	Description	<u>Length</u>	<u>Lane</u> <u>Miles</u>	<u>Number of</u> <u>Bridges</u>	<u>Est Total</u> <u>Cost</u> (\$1000)
ASSET MA	ANAGEI	VIENI					
LAWRENCE	MO 97	7S3381	Bridge replacement and culvert replacement over the Spring River and Spring Creek. Project involves bridges L0180 and Y0134.	0.61	1.21	2	2,674
MCDONALD	MO 43	753379	Bridge replacement and streambank stabilization over the Elk River. Project involves bridge A0826.	0.33	0.66	1	4,873
MCDONALD	MO 59	7P3428	Streambank stabilization and add sidewalk from Rte. 90 west junction to Rte. 90 east junction (Main Street) in Noel.	0.32	0.64	1	2,183
MCDONALD	MO 59	7\$3519	Upgrade pedestrian facilities to comply with the ADA Transition Plan in Lanagan and on Rte. 90 in Noel, Rte. W in Pineville and Rte. 76 in Anderson.	1.23	2.45	0	902
MCDONALD	US 71	7P3260	Pavement resurfacing from south of Goodin Hollow Road to the Arkansas State line, construct offset right turn lane at Rains Road and close median opening west of Wolf Den Road.	9.00	38.33	0	4,040
MCDONALD	MO 76	753438	Pavement resurfacing from Rte. 59 to 0.3 mile west of Patterson Street in Anderson.	0.23	0.66	0	179
MCDONALD	MO 76	7S3447	Pavement resurfacing and add rumblestripes from Rte. U to 0.2 mile east of Old Exeter Road and on Bus. 37 (Main Street) from east of County Road 2182 to 5th Street in Cassville.	16.73	34.04	0	3,539
MCDONALD	MO 76	7S3448	Pavement resurfacing from the Oklahoma State line to Rte. 43.	0.66	1.30	0	95
MCDONALD	RT F	7\$3445	Pavement resurfacing from end of state maintenance to Rte. 59 in Anderson.	8.23	16.46	0	674
MCDONALD	RT OO	7\$3443	Pavement resurfacing from Rte. 71 to the Arkansas State line.	0.31	0.61	0	121

Southwest District

<u>County</u>	<u>Route</u>	<u>Job</u> <u>Number</u>	Description	<u>Length</u>	<u>Lane</u> <u>Miles</u>	<u>Number of</u> <u>Bridges</u>	<u>Est Total</u> <u>Cost</u> (\$1000)
ASSET M	ANAGEI	MENT					[\$1000]
NEWTON	MO 43	SR0075	Replace culverts from Thurman Street to Cleveland Street in Seneca and at Rte. NN 0.1 mile north of Freeburg Road. Project involves culverts T1059, T1060, T1061 and T1062.	0.07	0.12	4	978
NEWTON	MO 59	7S3446	Pavement resurfacing including the culvert on Splitlog Road, add rumblestripes from Loop 49 in Neosho to the Arkansas State line and curve widening at Rte. EE west intersection. Project involves culvert A4335.	23.59	49.48	1	5,453
NEWTON	MO 86	7\$3454	Pavement resurfacing and add rumblestripes from I-44 in Joplin to Rte. BB (Iris Road).	8.28	17.87	0	2,467
NEWTON	MO 86	7\$3487	Add roundabout on Loop 49 at Hammer Road. Design, right of way acquisition and inspection by Neosho. \$843,947 Neosho and \$1,159,696 Cost Share funds.	0.10	0.50	0	2,025
ST. CLAIR	MO 82	7P3477	Bridge rehabilitation over the Sac River at Truman Lake. Project involves bridge A3905.	0.14	0.28	1	1,983
ST. CLAIR	RT V	7\$3475	Bridge rehabilitation over Coon Creek 4.7 miles north of Rte. 54. Project involves bridge A3911.	0.37	0.75	1	948
STONE	MO 265	SR0010	Upgrade pedestrian facilities to comply with the ADA Transition Plan from North Hemphill Avenue to Rte. D and on Rte. D from Rte. 265 to Pirate Lane in Crane.	1.42	2.88	0	469
STONE	MO 76	753234	Pavement resurfacing from Rte. 13 in Branson West to Rte. 376 and on Rte. 376 from the Ozark Mountain Highroad to 76 Country Boulevard/Shepherd of the Hills Expressway in Branson.	7.48	25.57	0	2,637
STONE	MO 76	7\$3395	Upgrade pedestrian facilities to comply with the ADA Transition Plan at various locations from Bus. 13 in Branson West to Rte. 376 and on Rte. 376 from Rte. 76 to Shepherd of the Hills Expressway in Branson. \$1,000,000 Statewide Transportation Alternatives Funds.	1.52	3.12	0	1,684
TANEY	MO 76	7P3548	Bridge rehabilitation over Roark Creek and Missouri and Northern Arkansas Railroad near Branson. Project involves bridges A5434 and A5435.	0.12	0.47	2	1,871

Southwest District

		Jop			<u>Lane</u>	Number of	Est Total
<u>County</u>	<u>Route</u>	<u>Number</u>	Description	<u>Length</u>	<u>Miles</u>	<u>Bridges</u>	<u>Cost</u> (\$1000)
ASSET M	ANAGEN	VENT					
TANEY	CST 76 COUNTRY BLVD	802373	Payment to Branson for Phase I multimodal improvements on 76 Country Boulevard from Rte. 376 to 6th Street in Branson. \$413,000 Statewide Transportation Alternatives funds.	4.50	14.36	0	929
VARIOUS	Various	7P3468	Job Order Contracting for guard cable and guardrail repair in the rural Southwest District.	0.00	0.00	0	4,108
VARIOUS	Various	8P3213	Job Order Contracting for guard cable and guardrail repair in the urban Southwest District.	0.00	0.00	0	1,438
VERNON	US 54	7P3452	Pavement resurfacing from east of I-49 in Nevada to east of Rte. 32 in El Dorado Springs.	18.31	37.98	0	3,719
VERNON	RT KK	7S3478	Bridge rehabilitation over Drywood Creek 4 miles west of Rte. 43. Project involves bridge N0960.	0.10	0.19	1	733
VERNON	RT T	7S3535	Rebuild pavement from Rte. 54 to 0.6 mile south of Rte. 54 and pavement resurfacing from 0.6 mile south of Rte. 54 to Rte. FF.	8.16	16.32	0	4,571
WEBSTER	IS 44	713010	Pavement resurfacing from 2.8 miles east of Rte. 125 in Strafford to 2 miles west of Rtes. J and Y in Conway, realign curve 3.5 miles east of Rte. 125 in Strafford and extend exit ramps at Rte. B, Rte. 38, Sampson Road and Conway Rest Area.	20.23	80.95	0	17,392
ASSET MAN	AGEMENT	Projects	97		1,998.18	30	236,180

Southwest District

		Job			<u>Lane</u>	Number of	<u>Est Total</u> <u>Cost</u>
<u>County</u>	<u>Route</u>	<u>Number</u>	Description	<u>Length</u>	<u>Miles</u>	<u>Bridges</u>	(\$1000)
CAPITAL	IMPRO	VEMEN	Г				
CHRISTIAN	US 65	8P0605I	Add lanes from Rte. CC to Rte. 14 in Ozark.	3.27	13.21	0	12,878
CHRISTIAN	US 65	8P0605J	Add lanes from Rte. 14 to Rte. F and bridge rehabilitation over the Finley River in Ozark. Project involves bridges A0646 and A3110.	1.44	6.07	2	10,291
GREENE	OR 6	753488	Add outer roads from Rte. 125 to County Road 243 in Rogersville.	1.13	0.00	0	2,533
CAPITAL IM	PROVEME	NT Project	ts 3		19.27	2	25,702

Southwest District

<u>County</u>	Route	Job Number	Description	<u>Length</u>	<u>Lane</u> <u>Miles</u>	<u>Number of</u> <u>Bridges</u>	<u>Est Total</u> <u>Cost</u> (\$1000)
BARRY	MO 248	SR0119	Pridge replacement over Elat Creek, Preject involves bridge 10292	0.08	0.17	1	2,963
DARRI	100 246	3K0119	Bridge replacement over Flat Creek. Project involves bridge J0382.	0.08	0.17	1	2,905
BARRY	MO 37	7P3455	Pavement resurfacing from Central Avenue to Rte. 60 in Monett.	0.42	1.66	0	272
BARRY	MO 37	752182	Rebuild pavement and sidewalk and intersection reconfiguration on Central Ave from Cleveland St to Bond St and add roundabout at Broadway St in Monett. Design, right of way acquisition by Monett. \$1,982,304 Cost Share, \$1,994,000 Monett and \$399,826 Trans. Alt. funds.	0.68	1.46	0	4,607
BARRY	BU 60	7\$3472	Upgrade pedestrian facilities to comply with the ADA Transition Plan from BNSF Railway to Bridle Lane, on Rte. 37 from Cleveland Street to Myrtle Street and on Rte. 60 from Eisenhower Street to Miller Way in Monett.	2.09	5.76	0	1,572
BARRY	US 60	SR0021	Pavement resurfacing, add roundabout at County Road 1100 and add turn lanes at County Roads 1160, 1180, 1200, 1235, 1247, 1250, 2000 and 2210 from Rte. 37 in Monett to Rte. 14 in Marionville.	18.74	49.25	0	11,362
BARRY	MO 86	7S3492	Pavement resurfacing and add centerline rumblestripes from the Kings River to Rte. 13 in Stone County and from Rte. 13 to Rte. 65 in Taney County.	22.50	45.13	0	3,851
BARRY	MO 86	7S3500	Pavement resurfacing and add rumblestripes from Rte. 76 to the Kings River.	20.29	40.58	0	3,196
BARRY	RT BB	7S3493	Pavement resurfacing from Rte. 37 to County Road 2060.	5.77	11.53	0	1,009
BARRY	RT F	7S3491	Pavement resurfacing and add rumblestripes from Rte. 112 to Rte. 86 and upgrade pedestrian facilities to comply with the ADA Transition Plan in Roaring River State Park.	5.22	10.44	0	1,020
BARTON	US 160	7S3531	Upgrade pedestrian facilities to comply with the ADA Transition Plan on 12th Street in Lamar and Fourth Street and Rte. 97 (Main Street) in Lockwood, Rte. 126 in Golden City, Rte. W in lantha and Rte. C in Irwin. \$1,049,000 Transportation Alternatives.	3.42	8.27	0	4,664

Southwest District

<u>County</u>	<u>Route</u>	<u>Job</u> <u>Number</u>	Description	<u>Length</u>	<u>Lane</u> <u>Miles</u>	<u>Number of</u> <u>Bridges</u>	<u>Est Total</u> <u>Cost</u> (\$1000)
ASSET M	ANAGE	VENT					
BARTON	US 160	SR0002	Bridge replacement over North Fork Spring River north of Golden City. Project involves bridge H0901.	0.06	0.12	1	2,482
BARTON	US 160	SR0042	Pavement resurfacing and add rumblestripes from Rte. KK to Rte. 39 south of Greenfield and extend culverts from east of Lockwood to Rte. 39 south of Greenfield.	30.34	61.37	0	6,672
BARTON	MO 43	7S3495	Pavement resurfacing from Rte. 160 to Rte. 171 in Airport Drive.	24.79	49.64	0	3,363
BARTON	RT K	7P3484B	Bridge replacement over Drywood Creek 2.8 miles east of Kansas State Line (State Line Road). Project involves bridge R0141.	0.04	0.09	1	1,262
BARTON	RT NN	7S3441	Pavement resurfacing from Rte. K in Liberal to Rte. 160.	5.05	10.10	0	392
BARTON	RT NN	7S3473	Upgrade pedestrian facilities to comply with the ADA Transition Plan from Maple Street to Darwin Street in Liberal.	0.41	0.81	0	96
BARTON	RT O	7\$3522	Bridge replacement over West Fork Spring River 1.3 miles south of Rte. 160. Project involves bridge N0754.	0.06	0.12	1	816
BARTON	RT V	SR0096	Bridge replacement and curve straightening over Little Drywood Creek 4.4 miles west of I-49. Project involves bridge P0343.	0.70	1.40	1	2,881
BATES	MO 18	7P3511	Upgrade pedestrian facilities to comply with the ADA Transition Plan on Rte. 18 in Drexel and Adrian, Rte. Y in Merwin and Loop 49, Rte. 52 and Rte. H in Butler.	2.31	2.31	0	145
BATES	IS 49	7P3485	Bridge improvements on various routes including Benton, Cedar, Henry, St Clair and Vernon Counties. Potential Design-Build. Involves bridges A3694;A6930;H0258;J0534;K0232;L0179;R0272;S0979;T0467; X0190;X0742;A0490. Potential bridges A2135;A2620;A2820;P0210;A0842;A4071.	0.65	1.40	18	29,714

Southwest District

County	<u>Route</u>	<u>Job</u> <u>Number</u>	Description	<u>Length</u>	<u>Lane</u> <u>Miles</u>	<u>Number of</u> <u>Bridges</u>	<u>Est Total</u> <u>Cost</u> (\$1000)
ASSET M	ANAGE	MENT					
BATES	IS 49	713515	Job Order Contracting for pavement repair from the Cass County line to Rte. 54 in Vernon County.	44.82	182.92	0	108
BATES	MO 52	SR0081	Replace railroad underpass on Fort Scott Street in Butler.	0.10	0.19	0	14,581
BENTON	MO 52	753398	Upgrade pedestrian facilities to comply with the ADA Transition Plan including on Rtes. F and U in Cole Camp, Rte. C in Lincoln, Rtes. J and C in Calhoun and Rte. N in Blairstown.	5.80	11.61	0	1,816
BENTON	MO 52	SR0111	Pavement resurfacing and add shoulders from Rte 65 to Haw Creek in Morgan Co, pavement resurfacing on Rte P from Rte ZZ to Rte 65 and Main St from 1st St to 3rd St in Ionia, Rte F from Rte 52 to end of state maintenance and Rte U from Whiteman Rd to Rte 52 in Cole Camp.	27.94	55.88	0	5,691
BENTON	MO 7	7P3490	Pavement resurfacing from Rte. 65 to Rte. AA.	15.35	30.70	0	2,005
BENTON	MO 7	SR0062	Bridge rehabilitation over Truman Reservoir. Project involves bridge A3465.	0.41	0.81	1	305
BENTON	MO 7	SR0109	Add roundabout at Rte. 65 south junction and safety signage at various locations from Rte. 65 to 0.3 mile east of Rte. AA.	15.76	31.65	0	1,647
BENTON	MO 7	SR0110	Add roundabout at Cold Spring Avenue, add pedestrian signal at Main Street in Warsaw and add safety signage at various locations from 0.3 mile west of Rte. C to Rte. 65 in Warsaw.	20.90	41.95	0	1,795
BENTON	RT KK	SR0108	Pavement resurfacing and add shoulders on Rte. KK from Rte. 7 to end of route, on Rte. Z from Rte. 13 to Rte. 7 and on Rte. T from Rte. C to Rte. 65.	29.85	59.69	0	5,435
CEDAR	MO 32	7P3397	Upgrade pedestrian facilities to comply with the ADA Transition Plan on East Street/West Street and Rte. 39 (South Street) in Stockton and on Rte. 97 (Ridge Street/Main Street) in Jericho Springs.	4.14	8.34	0	1,544

Southwest District

County	<u>Route</u>	Job Number	Description	<u>Length</u>	<u>Lane</u> <u>Miles</u>	<u>Number of</u> <u>Bridges</u>	<u>Est Total</u> <u>Cost</u> (\$1000)
ASSET M	ANAGEI	VIENI					
CEDAR	MO 32	SR0059	Realign curves at Rte. CC, County Road 1350 and 2.3 miles west of Bolivar, bridge replacement over Barren Creek and add turn lanes at Rte. 245 and Rte. 123. Project involves bridge H0021.	1.56	3.11	1	6,191
CEDAR	US 54	SR0033	Pavement resurfacing from 0.1 mile east of Rte. 32 in El Dorado Springs to Rte. MM.	25.07	50.22	0	5,789
CHRISTIAN	MO 125	SU0103	Add safety signage 0.1 mile north of Lindenlure Drive.	0.13	0.26	0	16
CHRISTIAN	US 160	7P3529	Replace signals in Highlandville including Rte. 52 in Butler, Rte. 54 in El Dorado Springs, Rte. 65 in Buffalo, Rte. 43 in Joplin, Rte. 60 and Loop 49 in Neosho, Rte. 39 in Aurora, Rte. 59 in Goodman and Anderson and Bus. 71 in Anderson and Pineville.	0.70	2.06	0	5,346
CHRISTIAN	US 65	SR0105	Add climbing lanes, guard cable and safety signage at various locations and add northbound right turn lane at Saddlebrooke Drive from 0.4 mile north of Rte. EE in Christian County to 0.8 mile north of Rte. 76 in Taney County.	16.18	65.40	0	8,167
CHRISTIAN	RT CC	8S0736E	Intersection improvements at 22nd Street in Ozark. Project involves culvert A3861.	0.18	0.38	1	3,442
CHRISTIAN	RT CC	8S0736F	Add roundabout at Main Street in Nixa.	0.22	0.39	0	2,140
CHRISTIAN	RT EE	SR0061	Safety improvements at various locations from Rte. 160 in Highlandville to Rte. 65 and add roundabout at Rte. 160.	3.71	7.55	0	8,532
CHRISTIAN	RT J	8\$3245	Ramp and intersection improvements at Rtes. CC and J and bridge rehabilitation on eastbound bridge over Rte. 65 in Ozark. Project involves bridge A3860.	0.06	0.91	1	788
CHRISTIAN	RT W	SR0041	Pavement resurfacing from 0.1 mile south of Timbercrest Road to end of state maintenance.	7.05	14.10	0	736

Southwest District

County	Route	Job Number	Description	<u>Length</u>	<u>Lane</u> <u>Miles</u>	<u>Number of</u> <u>Bridges</u>	<u>Est Total</u> <u>Cost</u> (\$1000)
CHRISTIAN	RT W	SU0012	Pavement resurfacing from Rte. 14 to south of Timbercrest Road near Ozark.	1.01	2.02	0	162
DADE	US 160	SR0053	Bridge rehabilitations including I-49 in Jasper and McDonald Cos, Rte. 13 in St Clair Co, Rte. 7 in Henry Co and Rtes. 65, 76 and Bus. 65 in Taney Co. Bridges J0705, A2541, A3580, A5355, A5357, A5359, A5812, A5813, A6566, A6567, A6926, A6932, A7002, A7685, B0428, A6378.	0.67	2.39	16	4,544
DADE	US 160	SR0104	Curve realignment from County Road 114 to Rte. 245.	0.57	1.15	0	2,044
DALLAS	MO 64	7P3542	Bridge replacement over the Niangua River near Bennett Spring State Park. Project involves bridge J0782.	0.11	0.21	1	6,171
GREENE	MO 125	853238	Intersection improvements at various locations from 0.2 mile north of Evergreen Street to 0.1 mile west of Washington Avenue in Strafford.	1.10	3.35	0	5,055
GREENE	CRD 127	853156	Bridge improvement on Melville Road over I-44 in Springfield. Project involves bridge A0441.	0.07	0.14	1	3,708
GREENE	US 160	SU0051	Bridge painting over Rte. 60 (James River Freeway), on Republic Street over Rte. 60 and on Rte. 266 (Chestnut Expressway) over I-44 in Springfield. Project involves bridges A4146, A4184 and A0598.	0.25	0.82	3	1,546
GREENE	MO 266	SU0080	Add roundabout at Rte. AB and at Rte. B west of Springfield.	0.10	0.19	0	5,339
GREENE	MO 360	SU0014	Pavement resurfacing from I-44 to Rte. 60 in Springfield.	3.68	14.49	0	652
GREENE	IS 44	813225	Pavement resurfacing from 0.6 mile west of Rte. 266 (Chestnut Expressway) to Rte. H (Glenstone Avenue) in Springfield and from Rte. 65 in Springfield to 0.5 mile east of Rte. 125 in Strafford.	15.52	66.20	0	7,064

Southwest District

County	<u>Route</u>	<u>Job</u> <u>Number</u> MENT	Description	<u>Length</u>	<u>Lane</u> <u>Miles</u>	<u>Number of</u> <u>Bridges</u>	<u>Est Total</u> <u>Cost</u> (\$1000)
GREENE	IS 44	813232	Job Order Contracting for pavement repair in the urban Southwest District.	37.26	161.31	0	502
GREENE	IS 44	SR0098	Add high friction surface treatment on the eastbound lanes west of Rte. N in Greene County, the westbound lanes 1.5 miles west of Rte. 38 (Spur Drive) in Marshfield and on Rte. 39 south of Rte. P in Lawrence County.	1.90	5.30	0	1,272
GREENE	IS 44	SU0013	Pavement resurfacing from 0.5 mile east of Rte. 125 in Strafford to the Webster County line.	1.54	6.34	0	450
GREENE	IS 44	SU0114	Sound abatement at various locations from Rte. 13 (Kansas Expressway) to Rte. 65 in Springfield.	2.28	10.36	0	6,758
GREENE	IS 44	SU0058	Add high friction surface treatment on westbound lanes in Strafford, Rte. 60 in Springfield, Rtes. NN and 125 in Christian County and pavement resurfacing on Rte. 60 auxiliary lanes from Kansas Expressway to Campbell Avenue in Springfield.	3.36	14.94	0	4,139
GREENE	LP 44	8P3144	Safety improvements on Chestnut Expressway from I-44 to Rte. 65 in Springfield.	9.21	45.36	0	1,779
GREENE	LP 44	8P3192	Upgrade pedestrian facilities to comply with the ADA Transition Plan at various locations on Loop 44, Rte. EE, Rte. YY, Outer Road 65, Rte. 160 in Springfield, Rte. 14, Rte. CC, Rte. J and Rte. NN in Ozark and Rte. M in Nixa.	50.80	161.86	0	2,130
GREENE	LP 44	853166	Pavement resurfacing on Chestnut Expressway from Scenic Avenue to west of Rte. 13 (Kansas Expressway).	1.10	4.60	0	519
GREENE	LP 44	853167	Pavement resurfacing on Chestnut Expressway from 0.1 mile west of Bus. 65 (Glenstone Avenue) to 0.1 mile east of Eastgate Avenue and on Eastgate Avenue from 0.1 mile north of Cherry Street to 0.3 mile north of Chestnut Expressway in Springfield.	3.18	13.77	0	1,316
GREENE	LP 44	853224	Pavement resurfacing on Chestnut Expressway from Lullwood Avenue to Scenic Avenue and from east of Rte. 13 (Kansas Expressway) to 0.1 mile east of Delaware Avenue in Springfield.	5.16	25.92	0	2,103

Southwest District

<u>County</u>	<u>Route</u>	<u>Job</u> <u>Number</u>	Description	<u>Length</u>	<u>Lane</u> <u>Miles</u>	<u>Number of</u> <u>Bridges</u>	<u>Est Total</u> <u>Cost</u> (\$1000)
ASSET M	ANAGEN	VENT					(91000)
GREENE	BU 65	853171	Upgrade pedestrian facilities to comply with the ADA Transition Plan at various locations on Chestnut Expressway from east of Bus. 65 (Glenstone Avenue) to east of Belcrest Avenue in Springfield. \$79,000 Statewide Transportation Alternatives funds.	1.66	8.08	0	1,159
GREENE	BU 65	SU0003	Operational and pedestrian improvements on Glenstone Avenue from Valley Water Mill Road to Rte. 60 (James River Freeway) in Springfield.	8.10	43.96	0	4,923
GREENE	E OR 65	853158	Bridge replacement on Eastgate Avenue over BNSF Railway in Springfield. Project involves bridge W0574.	0.02	0.05	1	2,865
GREENE	US 65	7P3393	Pavement resurfacing on northbound lanes from Rtes. KK and A to north of Rte. AA in Dallas County.	7.00	14.47	0	1,000
GREENE	US 65	813246	Bridge improvements northbound over S. Dry Sac Creek, Republic Road over Rte. 60 in Springfield, Rte. 14 over Rte. 65 in Ozark and Rte. M over McCaferty Branch. Project involves bridges A3361, A4181, A3109 and A3514.	0.22	0.73	4	1,252
GREENE	US 65	8P3164	Pavement resurfacing on northbound lanes from north of I-44 in Springfield to Rtes. KK and A.	6.59	13.24	0	1,338
GREENE	US 65	7P2212D	Pavement improvements from Pomme de Terre River to Rte. KK.	5.19	10.37	0	3,036
GREENE	US 65	SU0046	Bridge deck sealing over County Road 197 and James River Freeway including Bus. 65 (Glenstone Avenue) and National Avenue over James River Freeway in Springfield and Rte. MM over Rte. 360 in Republic. Project involves bridges A3360, A2072, A4175, A4177 and A5907.	0.29	0.78	5	3,166
GREENE	US 65	SU0101	Add J-turn at Bluegrass Road (County Road 94). \$840,000 Open Container funds.	0.19	0.77	0	1,772
GREENE	MO 744	8P3236	Replace signals on Kearney St at Mayfair Ave, on Loop 44 at Haseltine Rd, on Evans Rd at Rte. 65 ramps, on Bus. 65 at Seminole St, Portland St and Barataria St, on Rte. D at Oak Grove Ave and Ventura Ave in Springfield and on Rte. 60 at Rte. MM in Republic.	0.22	1.04	0	4,912

Southwest District

July 1, 2023 - June 30, 2027

		Job			<u>Lane</u>	<u>Number of</u>	Est Total
<u>County</u>	<u>Route</u>	<u>Number</u>	Description	<u>Length</u>	<u>Miles</u>	<u>Bridges</u>	<u>Cost</u> (\$1000)

ASSET MANAGEMENT

GREENE	MO 744	8P3237	Replace signals on Kearney St at National Ave, Summit Ave, Grant Ave and Broadway Ave, on Bus. 65 at Patterson Ave and Cedarbrook Ave, on Bus. 65 at Sunset Ave in Springfield, on Rte. FF at Rte. MM in Battlefield and on Rte. CC at Cheyenne Rd in Christian County.	0.16	0.78	0	3,562
GREENE	RT C	853226	Pavement resurfacing from Rte. 65 to Rte. 125 north of Strafford.	3.67	7.35	0	274
GREENE	RT D	8S0745	Pavement resurfacing on Sunshine Street from Bus. 65 (Glenstone Avenue) to Blackman Road in Springfield.	2.62	12.72	0	1,378
GREENE	RT D	853133	Safety and operational improvements on Sunshine Street from Bus. 65 (Glenstone Avenue) to 0.3 mile east of County Road 199.	4.53	16.58	0	3,838
GREENE	RT D	853153	Upgrade pedestrian facilities to comply with the ADA Transition Plan on Sunshine Street from Bus. 65 (Glenstone Avenue) to Blackman Road in Springfield. \$252,000 Transportation Alternatives	2.56	12.63	0	1,587
GREENE	RT D	853215	Pavement resurfacing from east of Blackman Road to Rte. 125 east of Springfield.	5.47	10.94	0	1,385
GREENE	RT DD	853228	Pavement resurfacing from Rte. 125 in Strafford to the Webster County line.	2.75	5.50	0	213
GREENE	RT EE	SU0066	Bridge improvement over I-44 in Springfield. Project involves bridge A0713.	0.05	0.10	1	1,104
GREENE	RT FF	SU0018	Pavement resurfacing from Weaver Road in Battlefield to end of route at Haseltine Road.	3.06	6.11	0	444

Southwest District

<u>County</u>	<u>Route</u>	<u>Job</u> <u>Number</u>	Description	<u>Length</u>	<u>Lane</u> <u>Miles</u>	<u>Number of</u> <u>Bridges</u>	<u>Est Total</u> <u>Cost</u> (\$1000)
ASSET M	ANAGEN	/ENT					
GREENE	RT J	853211	Pavement resurfacing from Rte. D to 0.3 mile north of Rte. 60 east of Springfield.	5.50	11.01	0	512
GREENE	RT K	SR0023	Pavement resurfacing from Rte. 266 to I-44.	0.51	1.01	0	170
GREENE	RT MM	853239	Add signals at ramps and reconfigure lanes at I-44.	0.12	0.25	0	1,253
GREENE	CST REPUBLIC ST	853240	Bridge rehabilitation over Rte. 60 (James River Freeway) 0.5 mile east of Rte. 13 (Kansas Expressway) in Springfield. Project involves bridge A4184.	0.08	0.16	1	1,709
GREENE	RT V	7\$3486	Bridge replacement over Clear Creek north of Ash Grove. Project involves bridge T0493.	0.06	0.12	1	2,291
GREENE	RT V	SR0025	Pavement resurfacing from Rte. 123 in Walnut Grove to Rte. 160 in Ash Grove.	8.03	16.05	0	557
GREENE	RT WW	853227	Pavement resurfacing and add shoulders from Rte. 13 to Rte. H.	3.50	7.00	0	563
HENRY	MO 13	SR0029	Pavement resurfacing from north of NW 1400 Road to Rte. 7 in Clinton.	12.41	25.25	0	2,248
HENRY	MO 13	SR0130	Bridge deck sealing on northbound bridge over the Truman Reservoir 3.1 miles south of Rte. 7. Project involves bridge A5385.	0.22	0.43	1	1,220
HENRY	MO 13	7P3484C	Bridge replacement on southbound bridges over Deepwater Creek and Menson Creek near Deepwater. Project involves bridges A0488 and A0489.	1.40	2.81	2	10,773

Southwest District

County	<u>Route</u>	<u>Job</u> <u>Number</u> MENT	Description	<u>Length</u>	<u>Lane</u> <u>Miles</u>	<u>Number of</u> <u>Bridges</u>	<u>Est Total</u> <u>Cost</u> (\$1000)
HENRY	MO 13	SR0031	Pavement resurfacing from 0.2 mile south of Rte. 7 in Clinton to Rte. 52.	7.66	32.61	0	2,508
HENRY	MO 18	SR0028	Pavement resurfacing on Ohio Street from Montgomery Street to Rte. 13 in Clinton.	2.08	4.61	0	791
HENRY	BU 52	753399	Upgrade pedestrian facilities to comply with the ADA Transition Plan at various locations in Deepwater, on Rte. BB in Brownington, on Rte. D in Lowry City and on Rtes. 52, KK and P in Appleton City.	5.66	11.32	0	846
HENRY	MO 7	7P3528	Bridge replacements on the southbound bridges over Big River Overflow. Project involves bridges A3700 and A3701.	0.38	0.77	2	3,977
HENRY	MO 7	SR0024	Pavement resurfacing from east of Rte. B to 0.2 mile south of Rte. 18 (Ohio Street) in Clinton.	20.93	89.60	0	4,012
HENRY	MO 7	SR0027	Pavement resurfacing from Rte. 13 to 0.1 mile east of Vansant Road in Clinton.	0.32	1.98	0	234
HENRY	RT C	SR0090	Pavement resurfacing and add shoulders from Rte. 7 to Rte. 65.	17.51	35.02	0	4,111
HICKORY	RT P	7S3504	Upgrade pedestrian facilities to comply with the ADA Transition Plan in Cross Timbers, Flemington, Hermitage, Humansville, Pittsburg, Urbana, Weaubleau and various Frisco Highline Trail crossings in Polk County. \$329,000 Statewide Transportation Alternatives funds.	1.66	3.33	0	1,379
JASPER	MO 43	SR0073	Bridge rehabilitations 0.4 mile south of Pine Road over North Fork Spring River and 0.6 mile south of Pecan Road over Spring River. Project involves bridges A2690 and A2691.	0.20	0.39	2	2,603
JASPER	MO 43	SR0008	Bridge replacements on Main Street over Kansas City Southern railroad and Turkey Creek and add sidewalk from F Street to Murphy Boulevard in Joplin. Project involves bridges K0415 and J0339.	0.22	1.06	2	9,335

Southwest District

County	Route	Job Number	Description	<u>Length</u>	<u>Lane</u> <u>Miles</u>	<u>Number of</u> <u>Bridges</u>	<u>Est Total</u> <u>Cost</u> (\$1000)
JASPER	MO 43	SR0017	Pavement resurfacing from 0.1 mile south of Rte. 171 in Airport Drive to 0.1 mile south of Murphy Boulevard in Joplin. Project involves bridge J0339.	2.88	14.19	1	946
JASPER	MO 43	SR0048	Replace signal on Main Street Road at Fountain Road in Airport Drive.	0.02	0.11	0	481
JASPER	MO 66	7S2185B	Pavement and operational improvements on 7th Street from Rte. P (Schifferdecker Avenue) to Maiden Lane in Joplin.	0.99	4.24	0	7,850
JASPER	MO 66	7S2185C	Pavement, operational improvements and upgrade pedestrian facilities to comply with the ADA Transition Plan on 7th Street from Maiden Lane to Rte. 43 (Main Street) in Joplin. \$500,000 Statewide Transportation Alternatives funds.	0.98	4.00	0	11,940
JASPER	MO 66	7S2185D	Pavement, operational improvements and upgrade pedestrian facilities to comply with the ADA Transition Plan on 7th Street from Rte. 43 (Main Street) to St. Louis Avenue in Joplin. \$300,000 Statewide Transportation Alternatives funds.	1.02	4.61	0	12,900
JASPER	MO 66	7S2185E	Pavement and operational improvements on 7th Street from St. Louis Avenue to Loop 49 (Rangeline Road) in Joplin.	0.99	4.90	0	8,535
JASPER	MO 66	7S2185F	Upgrade pedestrian facilities to comply with the ADA Transition Plan on 7th Street from Rte. P (Schifferdecker Avenue) to Maiden Lane Avenue in Joplin.	0.99	4.24	0	2,869
JASPER	MO 66	7S2185G	Upgrade pedestrian facilities to comply with the ADA Transition Plan on 7th Street from St. Louis Avenue to Loop 49 (Range Line Road) in Joplin.	0.99	4.90	0	3,356
JASPER	MO 96	7S3501	Bridge replacement over Rte. 171 west of Carthage. Project involves bridge A3227.	0.08	0.16	1	3,490
JASPER	MO 96	7S3506B	Upgrade pedestrian facilities to comply with the ADA Transition Plan on Central Avenue from I-49 to Garrison Avenue in Carthage.	1.12	5.23	0	2,301

Southwest District

<u>County</u>	<u>Route</u>	<u>Job</u> <u>Number</u>	Description	<u>Length</u>	<u>Lane</u> <u>Miles</u>	<u>Number of</u> <u>Bridges</u>	<u>Est Total</u> <u>Cost</u> (\$1000)
ASSET MA	ANAGE	MENT					
JASPER	MO 96	SR0060	Pavement and operational improvements on Central Avenue from I-49 to Rte. 571 (Garrison Street) in Carthage.	1.12	5.20	0	8,464
JASPER	RT M	SR0074	Bridge rehabilitation 0.7 mile east of Rte. 43 over Duval Creek. Project involves bridge A2862.	0.02	0.04	1	370
LAWRENCE	MO 39	SR0019	Pavement resurfacing from west of Lewis Shaw Avenue to Rte. 60 in Aurora.	2.73	7.35	0	755
LAWRENCE	BU 60	7S3442	Pavement resurfacing and add rumblestripes from Rte. 60 in Verona to west of Cowan Drive in Aurora.	4.46	8.92	0	928
LAWRENCE	BU 60	7S3444	Pavement resurfacing and add rumblestripes from Rte. H in Monett to Rte. 60.	4.06	9.10	0	759
LAWRENCE	BU 60	SR0022	Pavement resurfacing from west of Cowan Drive to Rte. 60 in Aurora.	3.53	7.30	0	573
LAWRENCE	RT P	7S3494	Pavement resurfacing and add rumblestripes from Rte. 39 to Bus. 60 in Verona.	5.59	11.18	0	868
MCDONALD	IS 49	713517	Job Order Contracting for pavement repair from Rte. 59 to Arkansas State line.	15.98	67.36	0	158
MCDONALD	IS 49	SR0016	Pavement resurfacing from Rte. 59 near Goodman to 2.1 miles south of Rte. 76.	6.64	28.05	0	3,593
MCDONALD	MO 90	7S0532	Bridge replacement over Little Sugar Creek 1.3 miles east of Jane. Project involves bridge P0973.	0.08	0.16	1	3,714

Southwest District

<u>County</u>	<u>Route</u>	<u>Job</u> <u>Number</u>	Description	<u>Length</u>	<u>Lane</u> <u>Miles</u>	<u>Number of</u> <u>Bridges</u>	<u>Est Total</u> <u>Cost</u> (\$1000)
ASSET MA	ANAGEI	VIENI					
MCDONALD	MO 90	SR0097	Add safety signage at Slate Gap Lane, on Rte. 59 0.1 mile south of Mount Shira Road in Ginger Blue and on Rte. O south of Queen's Lace Drive near Stella.	0.40	0.80	0	66
MCDONALD	RT C	7\$3523	Bridge rehabilitation over Indian Creek. Project involves bridge R0567.	0.23	0.47	1	1,059
NEWTON	MO 43	SR0092	Intersection improvement at 34th Street and signal improvement at Loop 49 (Range Line Road) and Rte. TT (Newman Road) in Joplin.	0.19	0.90	0	549
NEWTON	IS 44	713514	Job Order Contracting for pavement repair from the Oklahoma State line to Rte. 360 in Greene County.	69.11	286.40	0	502
NEWTON	IS 49	SR0045	Bridge improvements over Shoal Creek and on Rte. 66 over Rte. 249 in Duenweg. Project involves bridges A5224, A5225 and A6147.	0.18	0.82	3	1,603
NEWTON	BU 60	753390	Pavement resurfacing from Rtes. 60 and 59 north junction 2.2 miles west of Granby to Rtes. 60 and 59 south junction in Neosho.	7.00	20.68	0	1,264
NEWTON	BU 60	SR0113	Rebuild pavement from Stadium Drive to north of Daugherty Road in Neosho.	1.15	5.74	0	4,380
NEWTON	US 60	7P3386	Pavement resurfacing and bridge rehabilitations from the Oklahoma State line to Rte. 37 in Monett. Project involves bridges A0333 and A0334.	41.77	87.12	2	7,587
NEWTON	US 60	7P3386B	Concrete pavement repairs from 0.1 mile east of I-49 to Rte. 59 in Neosho and from 0.8 mile west of Rtes. W and M to Vixen Road east of Granby.	5.90	12.34	0	307
NEWTON	US 60	SR0095	Add roundabout at Rte. HH in Neosho and at Rte. 97 in Yonkerville and add turn lanes at Rtes. Y and CC, Hammer Road and Oak Ridge Drive. \$2,624,000 Open Container funds.	0.44	1.08	0	5,976

Southwest District

County	Route	Job Number	Description	<u>Length</u>	<u>Lane</u> <u>Miles</u>	<u>Number of</u> <u>Bridges</u>	<u>Est Total</u> <u>Cost</u> (\$1000)
NEWTON	RT B	753496	Pavement resurfacing from Rte. 60 in Granby to Rte. 86.	2.63	5.26	0	294
NEWTON	RT E	7S3497	Pavement resurfacing from Rte. J east of Diamond to Rte. 60 in Granby.	5.27	10.53	0	484
NEWTON	RT T	7S3506	Upgrade pedestrian facilities to comply with the ADA Transition Plan in Fairview and on Rtes. E and 60 in Granby, Bus. 60 in Neosho, Rte. A in Stella, Rte. 37 in Wentworth and Rte. U in La Russell.	0.72	1.46	0	832
POLK	MO 123	SR0055	Repair culverts at Spring Creek, on Rte. 83 at Mile Creek and on Rte. O at Ashlock Creek. Project includes bridges H0406, L0341 and P0984.	0.04	0.07	3	1,525
POLK	MO 83	SR0035	Pavement resurfacing and add rumblestripes from Rte. V to Rte. 32 in Bolivar.	14.23	28.46	0	2,117
POLK	RT D	7S3509	Bridge rehabilitation over Piper Creek 2 miles north of Bolivar. Project involves bridge A2638.	0.07	0.15	1	749
POLK	RT U	SR0026	Pavement resurfacing and add rumblestripes from Rte. 13 in Bolivar to end of state maintenance. \$436,000 Open Container funds.	5.12	10.36	0	1,177
POLK	RT Z	7S3368B	Culvert replacement over Pratter Branch 0.2 mile west of Rock Prairie. Project involves culvert W0507.	0.02	0.04	1	562
ST. CLAIR	MO 13	7P3034B	Pavement improvements on the southbound lanes from SE 1100 Road to NE 201 Road.	1.27	2.59	0	912
ST. CLAIR	MO 82	7P3534	Bridge rehabilitation over Truman Reservoir. Project involves bridge A4070.	0.09	0.19	1	762

Southwest District

<u>County</u>	<u>Route</u>	<u>Job</u> <u>Number</u>	Description	<u>Length</u>	<u>Lane</u> <u>Miles</u>	<u>Number of</u> <u>Bridges</u>	<u>Est Total</u> <u>Cost</u> (\$1000)
ASSET M	ANAGE	MENT					
STONE	MO 13	7P3394	Pavement resurfacing from south of the Kimberling City Bridge to the Arkansas State line in Blue Eye.	11.09	22.17	0	1,905
STONE	MO 13	7P3457	Bridge washing over Table Rock Lake in Kimberling City and on Rte. 39 over Table Rock Lake in Shell Knob. Project involves bridges A0585 and A0260.	0.64	1.29	2	110
STONE	MO 13	SR0094	Add roundabout at Rte. 160 near Reeds Spring.	0.09	0.22	0	3,376
STONE	MO 13	SR0132	Bridge rehabilitation over Table Rock Lake. Project involves bridge A0585.	0.36	0.73	1	639
STONE	US 160	7P3533C	Pavement resurfacing and add rumblestripes from Rte. 13 to 0.4 mile east of Rte. 65.	9.24	19.44	0	4,840
STONE	MO 76	SR0050	Bridge painting including Rte. 248, Rte. 65, I-49, Rte. 171 and Rte. B over I-49, Rte. 171, Rte. 65 and I-44. Project involves bridges A2728, A2729, A3020, A3065, A3070, A3477, A3564, A3821, A4258, A4820, A5812, A5813, X0793, A0588 and A0337.	1.13	3.20	15	5,849
TANEY	US 160	7P3507	Replace signals and roadway realignment at Rte. 39 and Hadley Street in Aurora, replace signals at Rte. 76 and Main Street in Branson and replace signals and add right turn lane at Rte. 160 and Coy Boulevard in Forsyth.	0.18	0.62	0	2,583
TANEY	US 160	SR0011	Bridge replacement over Beaver Creek. Project involves bridge L0382.	0.09	0.18	1	5,627
TANEY	US 160	SR0087	Add high friction surface treatment near Merriam Woods including Rte. 76 east of Branson, Rte. 265 in Branson, Rte. 65 in Hollister, Rte. 13 in Stone County, I-49 in Nevada and Rte. 59 in McDonald County. \$307,000 Open Container funds.	8.28	20.28	0	2,966
TANEY	US 160	SR0121	Bridge replacement over Swan Creek in Forsyth. Project involves bridge J0952.	0.08	0.17	1	5,012

Southwest District

<u>County</u>	<u>Route</u>	<u>Job</u> <u>Number</u>	Description	<u>Length</u>	<u>Lane</u> <u>Miles</u>	<u>Number of</u> <u>Bridges</u>	<u>Est Total</u> <u>Cost</u> (\$1000)
ASSET M	ANAGEN	JENT					
TANEY	MO 248	7P3533B	Pavement resurfacing and add rumblestripes from Rte. 160 to Shepherd of the Hills Expressway in Branson.	6.67	13.60	0	1,141
TANEY	MO 248	SR0056	Upgrade pedestrian facilities to comply with the ADA Transition Plan from Branson Commerce Parkway to Rte. 65 and on Rte. 376 from Rte. 265 to Old Shepherd's Trail.	6.36	25.81	0	5,640
TANEY	MO 376	7P3533	Pavement resurfacing from Rte. 265 to Shepherd of the Hills Expressway in Branson.	1.74	8.69	0	1,159
TANEY	BU 65	SR0039	Pavement resurfacing from east of Blue Sky Lane to Rte. 65 in Hollister.	0.99	5.66	0	645
TANEY	BU 65	SR0122	Bridge improvement over Missouri and Northern Arkansas Railroad in Hollister. Project involves bridge J0710.	0.04	0.09	1	3,428
TANEY	MO 76	SR0099	Add safety signage at various locations on Rtes. 39, 76, 160, 90, 176 and 248 in Barry, Lawrence, Stone, Taney and Webster Counties. \$678,000 Open Container funds.	28.88	57.04	0	882
TANEY	CST 76 COUNTRY BLVD	802373B	Payment to Branson for road relinquishment of Rte. 76 from Shepherd of the Hills Expressway to Sunshine Street. \$3,746,574 over 10 years from SFY 2019 through SFY 2028.	4.34	13.38	0	3,648
TANEY	RT BB	SR0040	Pavement resurfacing and add rumblestripes from Bus. 65 in Hollister to Layton Road.	3.61	7.22	0	723
TANEY	RT F	SR0038	Pavement resurfacing and add rumblestripes from 0.1 mile east of Rte. 65 to Rte. 160 in Merriam Woods.	3.35	7.00	0	1,055
TANEY	RT F	SR0115	High friction surface treatment at various locations from Rte. 65 to Rte. 160.	0.70	1.40	0	294

Southwest District

<u>County</u>	<u>Route</u>	<u>Job</u> <u>Number</u>	Description	<u>Length</u>	<u>Lane</u> <u>Miles</u>	<u>Number of</u> <u>Bridges</u>	<u>Est Total</u> <u>Cost</u> (\$1000)
ASSET M	ANAGE	MENT					
VARIOUS	Various	713467	Job Order Contracting for bridge repairs at various locations in the rural Southwest District.	0.00	0.00	1	2,470
VARIOUS	Various	8P3234	Job Order Contracting for bridge repairs at various locations in the urban Southwest District.	0.00	0.00	1	260
VARIOUS	Various	SR0071	Job Order Contracting for guard cable and guardrail repair in the rural Southwest District.	0.00	0.00	0	3,835
VARIOUS	Various	SR0117	Job Order Contracting for concrete repairs in the rural Southwest District.	0.00	0.00	0	1,151
VARIOUS	Various	SR0145	Pavement preservation treatment at various locations in the rural Southwest District.	0.00	0.00	0	3,392
VARIOUS	Various	SU0072	Job Order Contracting for guard cable and guardrail repair in the urban Southwest District.	0.00	0.00	0	1,395
VARIOUS	Various	SU0118	Job Order Contracting for concrete repairs in the urban Southwest District.	0.00	0.00	0	702
VERNON	MO 43	7P3518	Upgrade pedestrian facilities to comply with the ADA Transition Plan in Bronaugh, on Spur 71 (Main Street) in Milo, Rte. F in Moundville, Loop 49 in Nevada, Rte. H in Richards, Rte. AA in Schell City and Rte. EE in Walker.	3.50	7.82	0	1,098
VERNON	IS 49	SR0064	Bridge rehabilitation over Rte. K in Nevada. Project involves twin bridges A1775.	0.07	0.27	2	1,489
VERNON	IS 49	713489	Pavement resurfacing from Rte. 54 in Nevada to Rte. 160 in Lamar.	25.35	103.90	0	12,980

Southwest District

<u>County</u>	<u>Route</u>	<u>Job</u> <u>Number</u>	Description	<u>Length</u>	<u>Lane</u> <u>Miles</u>	<u>Number of</u> <u>Bridges</u>	<u>Est Total</u> <u>Cost</u> (\$1000)
ASSET M	ANAGEI	MENT					
VERNON	IS 49	713516	Job Order Contracting for pavement repair from Rte. 54 in Vernon County to I-44 in Jasper County.	55.94	231.03	0	379
VERNON	IS 49	SR0063	Bridge rehabilitation over Missouri and Northern Arkansas Railroad in Nevada. Project involves twin bridges A1774.	0.06	0.42	2	2,531
VERNON	US 54	7P3521	Bridge rehabilitation over Little Dry Wood Creek west of Nevada. Project involves twin bridges A2948.	0.09	0.35	2	1,571
WEBSTER	IS 44	713510	Job Order Contracting for pavement repair in Webster County.	20.76	85.51	0	256
WEBSTER	IS 44	SR0015	Pavement resurfacing from Greene County line to Webster County line and on westbound lanes from Webster County line to 2.3 miles east of Rtes. J and Y in Conway.	20.78	93.21	0	9,385
WEBSTER	BU 60	SR0034	Pavement resurfacing from 0.1 mile south of Rte. 60 to 0.1 mile east of White Oak Road in Rogersville.	3.06	6.08	0	762
WEBSTER	RT B	SR0030	Pavement resurfacing and add rumblestripes from Rte. AD to 1.8 miles north of Rte. 60 in Rogersville.	5.26	10.51	0	838
WEBSTER	RT FF	7P3533D	Pavement resurfacing on Rtes. FF and PP from Rte. 60 west junction to Rte. 60 east junction in Fordland and on Bus. 60 from Rte. 60 west junction to County Line Road in Rogersville.	1.69	3.33	0	202
WEBSTER	RT PP	SR0032	Pavement resurfacing from Rte. KK to Rte. FF in Fordland.	5.85	11.69	0	456
ASSET MAN	AGEMENT	Projects	178		3,250.45	115	510,197

Southwest District

<u>County</u>	<u>Route</u>	<u>Job</u> <u>Number</u>	Description	<u>Length</u>	<u>Lane</u> <u>Miles</u>	<u>Number of</u> <u>Bridges</u>	<u>Est Total</u> <u>Cost</u> (\$1000)
CAPITAL I	MPRO\	/EMENT	Г				
CHRISTIAN	MO 14	8P0583B	Roadway improvements on South Street from 6th Avenue to 14th Avenue in Ozark.	0.51	1.17	0	5,886
DALLAS	US 65	SR0089	Add roundabouts at Rte. 73 and at Truman Road in Buffalo and add passing lane from Rte. D to Rte. 64 in Urbana.	6.41	13.00	0	3,297
GREENE	MO 13	SU0079	Interchange improvements at I-44 in Springfield.	0.20	0.67	0	30,053
GREENE	MO 13	SU0093	Capital improvement on Kansas Expressway from Grand Street to Rte. 413 (Sunshine Street) in Springfield.	1.01	4.28	1	9,851
GREENE	IS 44	813044C	Add lanes from Rte. H (Glenstone Avenue) to Rte. 65 in Springfield.	2.08	9.35	0	11,123
GREENE	IS 44	SU0076	Add lanes and replace bridges from Rte. 13 (Kansas Expressway) to Rte. H (Glenstone Avenue) in Springfield. Project involves bridges A0444, A0445, A0446 and A0447.	2.65	11.28	4	27,859
GREENE	US 60	8P0683G	Capital improvements from Rte. 65 to Rtes. NN and J.	1.43	6.17	0	19,904
GREENE	US 60	SU0078	Capital improvement from west of County Road 103 to Rte. 360 (James River Freeway) in Republic.	1.06	4.76	0	6,628
GREENE	RT MM	8S0836B	Add lanes on Brookline Avenue from I-44 to Rte. 360 (James River Freeway) in Republic. Design, right-of-way and inspection by Republic. \$6,000,000 Cost Share, \$2,296,000 STBG-Urban and \$581,247 Republic funds.	1.51	3.22	0	8,991
GREENE	RT MM	8S0836D	Relocate Brookline Avenue, add railroad grade separation and sidewalks from County Road 160 to Rte. 60 in Republic. \$564,000 Open Container and \$374,000 Statewide Transportation Alternatives funds.	0.15	0.15	0	33,764

Southwest District

<u>County</u>	<u>Route</u>	<u>Job</u> <u>Number</u>	Description	<u>Length</u>	<u>Lane</u> <u>Miles</u>	<u>Number of</u> <u>Bridges</u>	<u>Est Total</u> <u>Cost</u> (\$1000)
CAPITAL	IMPRO	VEMEN	r in the second s				
JASPER	IS 44	SR0102	Roadway improvements at the I-49 and Rte. 59 interchange in Fidelity.	4.08	16.54	0	28,846
JASPER	RT FF	7S3059	Add railroad overpass on 32nd Street at Kansas City Southern Railway in Joplin.	0.40	2.00	0	11,263
JASPER	RT FF	7S3059B	Relocate Davis Boulevard intersection and add signal on 32nd Street in Joplin.	0.40	2.00	0	2,570
TANEY	US 65	SR0091	Intersection improvements at Rte. 265.	0.40	2.12	0	3,354
WEBSTER	US 60	7P3425C	Railroad crossing improvements from 0.2 mile west of Rte. Z in Fordland to Rte. O in Diggins and add interchange at Rte. A. \$10,357,239 CRISI, \$4,000,000 STBG-Rail, \$1,500,000 Grade Crossing Safety Account, \$1,500,000 BNSF Railway and \$1,010,168 Webster County funds.	4.76	18.99	0	27,271
WEBSTER	US 60	SR0112	Remove at-grade intersections and add access roads in Seymour.	2.55	10.51	0	34,775
CAPITAL IMI	PROVEME	NT Project	ts 16		106.22	5	265,435

Fiscal Years 2023 - 2027

Totals Southwest District

District	<u>Number of</u> <u>Projects</u>	<u>Length</u>	<u>Lane</u> <u>Miles</u>	<u>Number of</u> <u>Bridges</u>	<u>Est Total</u> <u>Cost(\$1000)</u>
SOUTHWEST	294	1,760.26	5,374.11	152	1,037,514
Other Projects*	13				4,581
Garvee Payments**	2				110,266
Totals	309				1,152,361

*Other projects are not considered Asset Management or Capital Improvement projects therefore included as total only. Other projects include such things as emergency response operations, Intelligent Transportation System (ITS) operations, and on-call work zone enforcement.

**GARVEE Payments are debt repayments for Safe and Sound, I-64 and Mississippi River Bridge. Includes programmed totals prior to fiscal year 2023.

SOUTHEAST DISTRICT

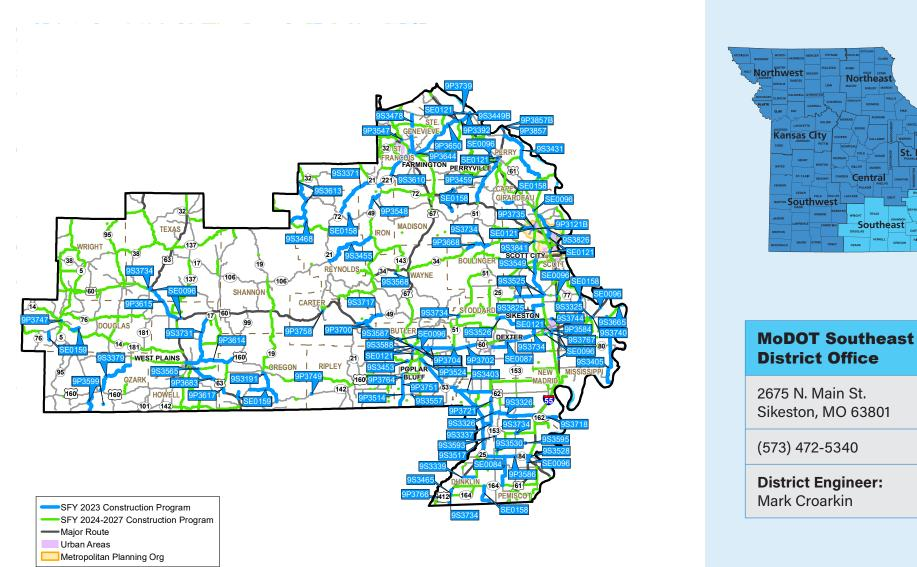
Contact Information

Northeast

Central

Southeast

St. Loui



Southeast District

County		Job Number	Description	<u>Length</u>	<u>Lane</u> <u>Miles</u>	<u>Number of</u> <u>Bridges</u>	<u>Est Total</u> <u>Cost</u> (\$1000)
				0.00	40.47		
BOLLINGER	MO 34	9P3668	Pavement resurfacing from County Road 808 to 0.6 mile south of Rte. B.	9.08	18.17	0	1,815
BUTLER	MO 142	9S3557	Bridge replacement over Cane Creek. Project involves bridge S0524.	0.02	0.04	1	944
BUTLER	MO 53	9P3524	Pavement resurfacing from Bus. 67 to Rte. 25.	33.96	68.46	0	7,182
BUTLER	N OR 60	9\$3587	Pavement resurfacing from Short Leaf Drive to Rte. W.	2.08	4.16	0	240
BUTLER	S OR 60	9S3588	Pavement resurfacing from Township Line Road to end of state maintenance.	1.22	2.44	0	132
BUTLER	US 60	9P3700	Pavement resurfacing westbound from 0.8 mile west of Rte. PP to 0.3 mile east of Rte. V and eastbound from 0.8 mile east of Rte. 21 south to Rte. V at Ellsinore.	2.64	18.64	0	2,373
BUTLER	US 60	9P3704	Shoulder resurfacing from Rte. 60/67 interchange to 2.3 miles east of Rte. 51 and on Bus. 60 from Rte. 60 to Rte. B.	16.45	50.32	0	3,478
BUTLER	US 67	9P3514	Pavement resurfacing from Arkansas State line to Rte. 160.	11.77	23.80	0	2,492
BUTLER	RT M	9S3453	Intersection improvements at County Road 459.	0.77	1.55	0	1,051
CAPE GIRARDEAU	MO 25	9S3841	Add roundabout at Rte. K.	0.10	0.30	0	859

Southeast District

<u>County</u>	<u>Route</u>	<u>Job</u> <u>Number</u>	Description	<u>Length</u>	<u>Lane</u> <u>Miles</u>	<u>Number of</u> <u>Bridges</u>	<u>Est Total</u> <u>Cost</u> (\$1000)
ASSET MA	ANAGE	MENT					
CAPE GIRARDEAU	US 61	9P3735	Bridge replacement at Hubble Creek and add turn lanes at Mary Street in Jackson. Project involves bridge H0144.	0.25	0.49	1	5,122
CAPE GIRARDEAU	MO 72	9P3121B	Pavement resurfacing from Rte. 34 to Rte. 25/61 in Jackson.	3.49	11.51	0	1,526
CAPE GIRARDEAU	MO 77	9\$3549	Pavement resurfacing and add rumblestripes from Rte. 25 to Rte. 61. Resurface only from County Road 264 to Rte. 61.	13.33	26.69	0	2,252
CAPE GIRARDEAU	RT W	953826	Pavement resurfacing from Rte. 177 to Rte. 61.	9.70	19.73	0	1,699
CARTER	US 60	9P3758	Bridge rehabilitation in the westbound lane over Current River in Van Buren. Project involves bridge A5000.	0.44	0.88	1	551
CARTER	RT A	9\$3717	Pavement preservation treatment from Rte. 60 near Ellsinore to Rte. 49.	8.32	16.65	0	243
CARTER	RT B	9\$3761	Bridge rail and guardrail upgrades at various locations in the Southeast District.	110.62	269.24	0	1,868
DOUGLAS	MO 14	9P3747	Modify roundabout at Springfield Road and Jefferson Street.	0.10	0.27	0	861
DUNKLIN	MO 108	9\$3465	Pavement resurfacing from Arkansas State line to Rte. 412.	5.70	11.54	0	551
DUNKLIN	MO 153	9\$3517	Bridge replacement over Taylor Slough. Project involves bridge J0842.	0.30	0.60	1	251

Southeast District

<u>County</u>	<u>Route</u>	<u>Job</u> <u>Number</u>	Description	<u>Length</u>	<u>Lane</u> <u>Miles</u>	<u>Number of</u> <u>Bridges</u>	<u>Est Total</u> <u>Cost</u> (\$1000)
ASSET MA	ANAGEN	VENT					
DUNKLIN	MO 162	9S3326	Pavement resurfacing from Rte. 25 near Clarkton to Rte. 61 near Portageville.	16.49	32.98	5	2,567
DUNKLIN	MO 25	9P3721	Pavement resurfacing and add shoulders from 1.8 miles south of Rte. 62 near Malden to 0.3 mile north of Rte. 153. Add shoulders only from 0.3 mile north of Rte. 153 to 0.1 mile north of Rte. E in Kennett.	22.04	44.22	0	9,657
DUNKLIN	US 412	9P3766	Payment to ARDOT for bridge repair on St. Francis River bridge. Project involves bridge A4554.	0.24	0.96	1	502
DUNKLIN	RT J	953403	Pavement resurfacing and add rumblestripes from Bus. 25 in Malden to Rte. 53.	11.50	23.01	1	3,408
DUNKLIN	RT M	953337	Pavement resurfacing from Rte. 25 to Rte. 153.	2.51	5.03	0	336
DUNKLIN	RT P	953339	Pavement resurfacing from Rte. C in Senath to Rte. Y.	4.30	8.60	0	565
DUNKLIN	/retrR	SE0158	Pavement resurfacing from Rte. 164 to the Arkansas State line, Rte. U Reynolds County, Rte. AA Cape Girardeau County, Rte. V Madison County, Rte. NN Madison County and Rte. NN in Scott and Mississippi County.	26.86	53.72	0	3,534
HOWELL	US 160	9P3614	Pavement resurfacing from Rte. 63 to Rte. 99. Rumblestripes from Allen Street to Rte. 99. Add southbound turn lane at intersection at Rte. BB. Project involves bridges S0270 and S0271.	20.96	42.48	2	5,910
HOWELL	MO 17	9\$3731	Add rumblestripes from 0.4 mile south of Rte. WW to Rte. 160. \$2,683,000 Open Container funds.	17.41	34.83	0	3,278
HOWELL	US 60	9P3615	Pavement resurfacing in the westbound lanes from 0.1 mile west of Rte. 63 south to 0.2 mile east of Rte. 63 north.	13.00	26.00	0	6,789

Southeast District

<u>County</u>	<u>Route</u>	<u>Job</u> <u>Number</u>	Description	<u>Length</u>	<u>Lane</u> <u>Miles</u>	<u>Number of</u> <u>Bridges</u>	<u>Est Total</u> <u>Cost</u> (\$1000)
ASSET MA	ANAGEN	MENT					
HOWELL	US 63	9P3617	Pavement resurfacing from 0.1 mile south of South Bus. 63 to 0.5 mile south of Rte. F. Project involves bridge F0372.	14.91	43.06	1	8,009
HOWELL	US 63	9P3683	Bridge replacement over BNSF Railway. Project involves bridge F0373.	0.60	1.45	1	5,106
HOWELL)rtzl	9\$3565	Bridge replacement over Howell Creek. Project involves bridge N0497.	0.02	0.05	1	1,083
IRON	MO 21	9P3548	Pavement and bridge resurfacing and safety improvements from Rte. E to Rte. 49. Project involves bridges A4450, A4379 and A4380.	8.06	16.12	3	3,940
IRON	RT KK	953613	Pavement and bridge resurfacing from Rte. 32 to Rte. 72. Project involves bridge A2342.	20.43	40.86	1	2,938
IRON	RT N	9\$3371	Pavement and bridge resurfacing from Rte. 21 north to Rte. 21 south. Project involves bridge A2205.	18.96	37.92	1	2,100
MISSISSIPPI	US 60	9S3665	Payment to IDOT for expansion joint repairs on Mississippi River "Old Cairo bridge." Project involves bridge K0950.	0.15	0.30	1	1,252
MISSISSIPPI	US 62	9\$3325	Bridge rehabilitation and pavement replacement at I-57. Project involves bridge A2024.	0.60	1.20	1	2,071
MISSISSIPPI	US 62	953740	Add center turn lane from 0.5 mile west of I-57 to 0.4 mile east of I-57 in Charleston.	0.90	1.80	0	3,785
MISSISSIPPI	MO 77	9\$3405	Pavement resurfacing from Rte. 60/62 to end of state maintenance.	25.57	51.15	0	2,332

Southeast District

County	Route	Job Number	Description	<u>Length</u>	<u>Lane</u> <u>Miles</u>	<u>Number of</u> <u>Bridges</u>	<u>Est Total</u> <u>Cost</u> (\$1000)
NEW MADRID		953718	Pavement preservation treatment from I-55 near Portageville to Rte. M.	6.59	13.18	0	196
OREGON	MO 142	9P3686	Bridge replacement over Eleven Point River and raise roadway from bridge east 0.6 mile. Project involves bridge T0395.	0.96	1.92	1	6,872
OREGON	/FTR	SE0159	Pavement resurfacing from Rte. 19 to Rte. E, Rte. OO from Rte. 63 to end of state maintenance in Oregon County, Rte. VV in Douglas County from Rte. 14 to end of state maintenance and Rte. KK in Douglas County from Rte. 76 to end of state maintenance.	14.70	29.40	0	1,935
OREGON	RT E	953191	Pavement and bridge resurfacing from Rte. 142 to Rte. 19. Project involves bridge R0541.	12.42	24.84	1	1,287
OZARK	MO 181	953379	Pavement resurfacing from Rte. H to Rte. 160.	18.15	36.31	0	1,659
OZARK	MO 5	9P3599	Pavement resurfacing and add rumblestripes from Rte. 160 to Arkansas State line and pavement resurfacing on Rte. T from 0.1 miles east of county road 527 to 0.1 miles west of county road 512.	8.70	17.41	0	2,343
PEMISCOT	US 412	9P3586	Pavement resurfacing from Rte. 25 to I-155.	16.23	65.77	0	1,626
PEMISCOT	MO 84	953528	Pavement resurfacing from Rte. 412 to I-55.	2.88	8.49	0	1,166
PEMISCOT	DRTAL	9\$3530	Bridge replacement over Drainage Ditch 72. Project involves bridge T0536.	0.20	0.40	1	411
PEMISCOT	RT A	9S3734	Upgrade pedestrian facilities to comply with the ADA Transition Plan at various locations in Arbyrd, Cabool, Marble Hill, Morehouse, Puxico and Wardell. \$1,421,000 Statewide Transportation Alternatives funds.	3.65	7.38	0	1,959

Southeast District

<u>County</u>	<u>Route</u>	<u>Job</u> <u>Number</u>	Description	<u>Length</u>	<u>Lane</u> <u>Miles</u>	<u>Number of</u> <u>Bridges</u>	<u>Est Total</u> <u>Cost</u> (\$1000)
ASSET MA	ANAGEI	MENT					
PEMISCOT	RT C	SE0084	Pavement resurfacing from Rte. 412 to Rte.164.	10.98	21.95	0	2,345
PEMISCOT	RT HH	9\$3593	Bridge replacement over Drainage Ditch 85. Project involves bridge X0939.	0.20	0.40	1	694
PEMISCOT	RT K	9\$3595	Bridge replacement over Main Ditch 8. Project involves bridge T0142.	0.20	0.40	1	1,185
PERRY	MO 51	9P3459	Pavement resurfacing 0.4 mile south of I-55 in Perryville to Rte. 72.	15.89	31.77	0	1,866
PERRY	MO 51	9P3857	Bridge replacement over the Mississippi River "Chester Bridge." Design-Build. Project involves bridge L0135. \$101,748,000 IDOT funds.	0.31	0.61	1	209,200
PERRY	MO 51	9P3857B	Bridge replacement over Horse Island Chute and construct new two-lane roadway on the Missouri approach to the Mississippi River "Chester Bridge." Design-Build. Project involves bridge L1004.	0.50	1.00	1	21,502
PERRY	MO 51	SE0146	Install signage at various locations in Southeast District.	107.29	274.16	0	1,180
PERRY	RT C	9\$3431	Pavement resurfacing from Rte. 51 to Rte. A in Frohna.	23.69	47.39	0	2,095
PERRY	Rte. 15	9P3857C	Pavement improvements on the approach to the Mississippi River "Chester Bridge." in Randolph County Illinois. Design-Build. Project involves bridge L0135. \$1,715,000 IDOT funds.	0.00	0.00	0	1,715
REYNOLDS	RT K	9S3455	Curve improvements from Rte. 21 to Rte. 49.	21.74	43.49	0	1,222

Southeast District

County	<u>Route</u>	<u>Job</u> <u>Number</u>	Description	<u>Length</u>	<u>Lane</u> <u>Miles</u>	<u>Number of</u> <u>Bridges</u>	<u>Est Total</u> <u>Cost</u> (\$1000)
ASSET MA	NAGE	MENT					
REYNOLDS	RT TT	9S3468	Pavement resurfacing from Rte. KK to Rte. 72.	3.68	7.35	0	432
RIPLEY	MO 142	9P3749	Bridge replacement over Mill Creek. Project involves bridge X0394.	0.20	0.40	1	892
SCOTT	MO 91	9\$3525	Pavement resurfacing from Rte. P to Rte. 61 and Rte. 61 to Kelly Street in Morley.	10.17	19.23	0	3,674
SCOTT	RT HH	9\$3744	Add intersection turn lanes at Ingram Road and County Road 473 near Sikeston.	0.34	0.68	0	433
SCOTT	RT Z	9S3825	Pavement resurfacing from Rte. 61 to Rte. 114.	13.58	27.16	0	1,114
ST. FRANCOIS	MO 221	953610	Pavement resurfacing and roadway improvements from Rte. 67 to Rte. 21 in Farmington.	16.19	50.86	0	5,306
ST. FRANCOIS	MO 32	9P3644	Pavement resurfacing from Maple Valley Drive to 1.3 miles east of Rte. OO in Farmington.	3.65	14.72	0	1,861
ST. FRANCOIS	MO 32	9P3650	Pavement and bridge resurfacing from 1.3 miles east of Rte. OO near Farmington to 0.3 mile east of I-55 and add left turn lane at I-55 intersection. Project involves bridges K0251 and J0911.	19.81	39.63	2	6,372
ST. FRANCOIS	US 67	9P3547	Bridge rehabilitation over Union Pacific Railroad. Project involves bridge L0666.	0.07	0.14	1	608
ST. FRANCOIS	RT D	953478	Pavement resurfacing from Rte. Y to Rte. EE in Farmington.	12.70	25.39	0	1,441

Southeast District

<u>County</u>	<u>Route</u>	<u>Job</u> <u>Number</u>	Description	<u>Length</u>	<u>Lane</u> <u>Miles</u>	<u>Number of</u> <u>Bridges</u>	<u>Est Total</u> <u>Cost</u> (\$1000)
ASSET MA	ANAGE	MENT					
STE. GENEVIEVE	MO 32	9P3392	Pavement resurfacing from I-55 to Gerard Street in Ste. Genevieve.	5.23	11.83	0	1,224
STE. GENEVIEVE	IS 55	913619	Job Order Contracting for concrete pavement repair from the Jefferson County line to the Arkansas State line and all of I-57 and all of I-155.	198.10	812.35	0	278
STE. GENEVIEVE	IS 55	913828	Job Order Contracting for concrete pavement repair from the Jefferson County line to the Arkansas State line and all of I-57 and I-155.	198.10	812.35	0	278
STE. GENEVIEVE	IS 55	913829	Job Order Contracting for asphalt pavement repair from the Jefferson County line to the Arkansas State line and all of I-57 and I-155.	198.10	812.35	0	278
STE. GENEVIEVE	IS 55	SE0142	Replace signage along I-55, I-57 and I-155.	198.08	812.12	0	2,240
STE. GENEVIEVE	US 61	9P3739	Add turn lane at intersection at Industrial River Road.	0.20	0.40	0	454
STE. GENEVIEVE	RT M	9S3449B	Upgrade pedestrian facilities to comply with the ADA Transition Plan in the City of Ste. Genevieve.	0.69	1.56	0	191
STODDARD	MO 114	SE0087	Pavement resurfacing from Rte. 25 to Rte. 60.	14.90	29.81	0	3,826
STODDARD	US 60	9P3702	Pavement resurfacing on the eastbound lanes from 2 miles east of Rte. 51 to Rte. F and shoulder resurfacing at various locations from Rte. DD to west of Rte. F.	6.28	30.54	0	2,619
STODDARD	RT AB	9\$3526	Pavement resurfacing from Rte. 25 to Rte. Y.	11.60	23.19	0	1,008

Southeast District

<u>County</u>	<u>Route</u>	<u>Job</u> <u>Number</u>	Description	<u>Length</u>	<u>Lane</u> <u>Miles</u>	<u>Number of</u> <u>Bridges</u>	<u>Est Total</u> <u>Cost</u> (\$1000)
ASSET M	ANAGE	MENT					
VARIOUS	Various	9P3635	Job Order Contracting for concrete pavement repair on all major highways except interstates.	0.00	0.00	0	528
VARIOUS	Various	9P3733	Add lights or conversion to low profifle islands in various locations throughout the Southeast District (Phase II).	0.00	0.00	0	2,522
VARIOUS	Various	9P3753	Job Order Contracting for erosion control repairs at various locations within the Southeast District.	0.00	0.00	0	1,049
VARIOUS	Various	9P3754	Job Order Contracting for guard cable and guardrail repair for Wright, Douglas, Ozark, Texas, Howell, Shannon, Reynolds, Iron, Carter, Oregon and Ripley Counties.	0.00	0.00	0	325
VARIOUS	Various	9P3755	Job Order Contracting for guard cable and guardrail repair for St. Francois, Ste. Genevieve, Madison, Perry, Cape Girardeau, Wayne, Bollinger, Stoddard, Scott, Butler, New Madrid, Mississippi, Pemiscot and Dunklin Counties.	0.00	0.00	0	2,379
VARIOUS	Various	9P3756	Job Order Contracting for asphalt pavement repair on all major highways except interstates.	0.00	0.00	0	272
VARIOUS	Various	9P3837	Erosion control repairs at various locations along Rtes. 60 and 67.	0.00	0.00	0	545
VARIOUS	Various	9S3752	Job Order Contracting for ADA Transition Plan Improvements at various locations in the Southeast District.	0.00	0.00	0	115
WAYNE	Orel	9\$3568	Bridge replacement over Rings Creek. Project involves bridge N0205.	0.03	0.06	1	1,277
ASSET MAN	AGEMENT	Projects	89		5,169.61	35	410,651

Southeast District

		Jop			<u>Lane</u>	<u>Number of</u>	Est Total
<u>County</u>	<u>Route</u>	<u>Number</u>	Description	<u>Length</u>	<u>Miles</u>	<u>Bridges</u>	<u>Cost</u> (\$1000)
CAPITAL	IMPRO	VEMEN ⁻	г				
BUTLER	US 67	9P3751	Add lanes and outer roads to upgrade corridor to freeway standards from County Road 338 south to County Road 352. \$5,085,253 Cost Share and \$6,868,213 Poplar Bluff funds.	2.00	4.01	0	13,736
BUTLER	US 67	9P3764	Add lanes and outer roads to upgrade corridor to freeway standards from County Road 360 to County Road 338. \$2,631,917 Governor's Cost Share Program, \$507,271 Cost Share Program and \$3,622,456 Poplar Bluff funds.	1.00	2.00	0	7,245
CAPITAL IM	PROVEME	NT Project	ts 2		6.01	0	20,981

Southeast District

<u>County</u>	<u>Route</u>	<u>Job</u> <u>Number</u>	Description	<u>Length</u>	<u>Lane</u> <u>Miles</u>	<u>Number of</u> <u>Bridges</u>	<u>Est Total</u> <u>Cost</u> (\$1000)
ASSET MA	ANAGEN	VENT					
BOLLINGER	MO 34	9P3745	Intersection improvements at the south intersection of Rte. 51 in Marble Hill.	0.08	0.16	0	1,723
BOLLINGER	MO 34	SE0057	Pavement resurfacing from Rte. B to Rte. 72.	15.20	30.40	0	3,347
BOLLINGER	MO 34	SE0067	Intersection improvements at the north intersection of Rte. 51 in Marble Hill.	0.20	0.40	0	1,404
BOLLINGER	MO 51	SE0113	Pavement resurfacing from Rte. 91 to Rte. 60.	36.02	72.04	0	6,333
BOLLINGER	MO 72	9P3842	Intersection improvements at Rte. 51.	0.10	0.20	0	964
BOLLINGER	RT FF	SE0098	Pavement resurfacing from Rte. H to Rte. 51 and on Spur N from Rte. N to end of state maintenance.	7.32	14.64	0	725
BOLLINGER	RT N	9S3716	Pavement preservation treatment and add rumblestripes from Rte. 51 to Rte. 25 in Delta.	17.40	34.80	0	3,601
BOLLINGER	RT UU	SE0064	Pavement resurfacing from Rte. B to Rte. 34.	7.52	15.05	0	818
BOLLINGER	RT ZZ	953646	Bridge replacement over Little Crooked Creek. Project involves bridge N0987.	0.22	0.45	1	1,331
BUTLER	MO 142	953673	Pavement improvements from Rte. HH to Rte. 53.	13.12	26.24	0	1,831

Southeast District

County	Route	Job Number	Description	<u>Length</u>	<u>Lane</u> <u>Miles</u>	<u>Number of</u> <u>Bridges</u>	<u>Est Total</u> <u>Cost</u> (\$1000)
BUTLER	MO 158	953672	Pavement improvements from Rte. 67 to Rte. 142.	5.22	10.44	0	519
BUTLER	MO 158	SE0115	Bridge replacement over Craven Drainage Ditch. Project involves bridge T0170.	0.20	0.40	1	834
BUTLER	US 160	SE0060	Intersection improvements at Rte. C and Rte. V.	0.10	0.20	0	1,956
BUTLER	MO 51	SE0118	Bridge replacement over St. Francis River. Project involves bridge J0092.	0.16	0.33	1	3,579
BUTLER	MO 53	SE0061	Add turn lane from Rte. 142 to Rte. UU.	2.04	4.09	0	7,060
BUTLER	BU 60	953603	Pavement resurfacing from Rte. W to 0.2 mile west of Rte. B in Poplar Bluff. Project involves bridges A3267 and A3266.	5.10	23.94	2	2,685
BUTLER	US 60	9P3681	Pavement improvements from 0.4 mile west of County Road 411 to 0.5 mile to west of County Road 411 includes ramps at Rte. 60/67.	1.53	2.99	0	470
BUTLER	BU 67	SE0106	Bridge rehabilitation over Pike Creek. Project involves bridge A0595.	0.05	0.20	1	877
BUTLER	BU 67	953602	Pavement resurfacing from Bus. 60 to Rte. M and on Rte. M from 0.5 mile west of Bus. 67 to Bus. 67 in Poplar Bluff. Project involves bridge A0595.	4.67	17.63	1	1,717
BUTLER	US 67	SE0126	Pavement resurfacing from northbound lane Rte. 60 to County Road 402 and southbound lane County Road 521 to Rte. 60.	6.13	26.46	0	3,940

Southeast District

<u>County</u>	<u>Route</u>	<u>Job</u> <u>Number</u>	Description	<u>Length</u>	<u>Lane</u> <u>Miles</u>	<u>Number of</u> <u>Bridges</u>	<u>Est Total</u> <u>Cost</u> (\$1000)
ASSET M	ANAGEN	/ENT					
BUTLER	US 67	SE0140	Bridge replacements over Harviell Drainage Ditch, Hart Drainage Ditch and Neelyville Drainage Ditch. Project involves bridges F0665, K0982 and K0983.	0.60	1.20	3	4,044
BUTLER	W OR 67	SE0091	Pavement resurfacing from Rte. M to Rte. 67.	2.42	4.83	0	363
BUTLER	W OR 67	SE0092	Pavement resurfacing from Rte. 67 to end of state maintenance.	1.41	2.82	0	300
BUTLER	RT AA	9S3677	Bridge replacements over Drainage Ditch 1 and 10. Project involves bridges X0789 and X0790.	0.40	0.80	2	1,757
BUTLER	RT B	953606	Bridge replacement over Drainage Ditch 1. Project involves bridge G0277.	0.22	0.43	1	1,032
BUTLER	RT EE	SE0109	Bridge rehabilitation over Cane Creek Overflow. Project involves bridge N0884.	0.20	0.40	1	587
BUTLER	RT M	SE0090	Pavement resurfacing from Rte. 67 to end of state maintenance.	8.18	16.81	0	946
BUTLER	RT MM	SE0114	Bridge replacement over Harviell Drainage Ditch. Project involves bridge N0686.	0.20	0.40	1	977
BUTLER	RT PP	SE0066	Pavement resurfacing from roundabout to Bus. 60.	2.76	13.00	0	1,499
BUTLER	RT U	9S3608	Bridge rehabilitation over St. Francis River. Project involves bridge A2470.	0.26	0.53	1	1,617

Southeast District

<u>County</u>	<u>Route</u>	<u>Job</u> <u>Number</u>	Description	<u>Length</u>	<u>Lane</u> <u>Miles</u>	<u>Number of</u> <u>Bridges</u>	<u>Est Total</u> <u>Cost</u> (\$1000)
ASSET MA	ANAGEI	VIENI					
BUTLER	RT U	9\$3779	Pavement resurfacing from Rte. CC to Rte. 25.	11.77	23.54	0	1,156
BUTLER	RT W	9\$3781	Pavement resurfacing from Rte. O to Bus. 60.	4.09	8.19	0	616
BUTLER	RT WW	SE0131	Signal replacement at Rte. WW and Henry Street in Poplar Bluff at Bus. 60 and 9th Street in Poplar Bluff and at Rte. 160 and Rte. Y in Doniphan.	0.93	2.99	0	2,011
CAPE GIRARDEAU	MO 177	9\$3590	Pavement resurfacing from Rte. J to end of state maintenance. Add rumblestripes from Ute Lane to Lexington Avenue.	11.92	23.90	0	3,011
CAPE GIRARDEAU	MO 25	9P3772	Bridge replacement over Drainage Ditch 25. Project involves bridge H0431.	0.20	0.40	1	788
CAPE GIRARDEAU	MO 25	9S3706	Bridge rehabilitation over Diversion Channel. Project involves bridge A4817.	0.25	0.50	1	821
CAPE GIRARDEAU	MO 25	SE0072	Add roundabout at Rte. 74 and Rte. A.	0.20	0.40	0	1,120
CAPE GIRARDEAU	MO 25	SE0117	Pavement resurfacing from Rte. 77 to Rte. 91.	15.64	31.28	0	4,033
CAPE GIRARDEAU	MO 25	SE0128	Pavement resurfacing from Rte. 61 to Rte. 77 and add turn lanes at Rte. Z and County Roads 325, 324 and 318.	11.18	23.44	0	3,610
CAPE GIRARDEAU	MO 34	9P3812	Bridge replacement over Dillard Creek. Project involves bridge J0883.	0.40	0.80	1	2,680

Southeast District

<u>County</u>	<u>Route</u>	<u>Job</u> <u>Number</u>	Description	<u>Length</u>	<u>Lane</u> <u>Miles</u>	<u>Number of</u> <u>Bridges</u>	<u>Est Total</u> <u>Cost</u> (\$1000)
ASSET MA	NAGE	MENT					
CAPE GIRARDEAU	IS 55	SE0073	Pavement resurfacing from Rte. FF to Rte. KK.	9.41	19.30	0	2,582
CAPE GIRARDEAU	IS 55	913838	Pavement resurfacing on southbound lanes from Rte. 61 to Rte. 74 and on northbound lanes from Rte. M to Rte. 61.	12.38	58.87	0	10,709
CAPE GIRARDEAU	US 61	9P3122	Bridge replacement over I-55 and capacity improvements at Exit 93. Project involves bridge A0628.	0.08	0.16	1	10,238
CAPE GIRARDEAU	US 61	9P3575	Drainage improvements in Cape Girardeau County.	10.76	34.30	0	1,474
CAPE GIRARDEAU	US 61	953782	Pavement resurfacing from Rte. 177 to Drury Lane.	1.40	5.18	0	817
CAPE GIRARDEAU	US 61	953810	Bridge replacement over Erlide Creek. Project involves bridge G0027.	0.30	0.60	1	665
CAPE GIRARDEAU	US 61	SE0071	Add intersection turn lanes and upgrade signals at Donna Drive.	0.20	1.00	0	1,790
CAPE GIRARDEAU	MO 74	9P3308	Bridge rehabilitation over Mississippi River "Emerson bridge". Project involves bridge A5076. \$6,500,000 from IDOT.	0.33	1.37	1	14,756
CAPE GIRARDEAU	MO 74	9P3840	Intersection improvements at I-55 interchange.	0.24	0.60	0	577
CAPE GIRARDEAU	RT BB	9\$3776	Bridge rehabilitation over Caney Creek. Project involves bridge R0071.	0.20	0.40	1	668

Southeast District

<u>County</u>	<u>Route</u>	<u>Job</u> <u>Number</u>	Description	Length	<u>Lane</u> <u>Miles</u>	<u>Number of</u> <u>Bridges</u>	<u>Est Total</u> <u>Cost</u> (\$1000)
ASSET MA	NAGE	MENT					
CAPE GIRARDEAU	RT D	9\$3645	Bridge replacement over Byrd Creek. Project involves bridge P0734.	0.23	0.47	1	1,481
CAPE GIRARDEAU	RT D	9\$3773	Bridge replacement over Cane Creek. Project involves bridge P0714.	0.20	0.40	1	1,044
CAPE GIRARDEAU	RT EE	9\$3477	Pavement resurfacing from Rte. 25 in Delta to Rte. 77 in Chaffee.	4.30	8.60	0	642
CAPE GIRARDEAU	RT K	953847	Roadway widening and adding signals from Greenbriar Drive to 0.2 mile west of I-55 in Cape Girardeau. \$2,606,000 Open Container funds and \$585,560 repurposed earmarks DEMO ID MO234.	2.60	5.20	0	4,845
CAPE GIRARDEAU	RT KK	SE0047	Pavement preservation treatment from Rte. BB to Rte. 61, Rte. T from Rte. BB to Rte. 51 and Rte. N from Rte. M to end of state maintenance.	35.10	70.19	0	992
CAPE GIRARDEAU	RT N	SE0044	Bridge replacement over Whitewater River. Project involves bridge S0291.	0.02	0.05	1	756
CAPE GIRARDEAU	RT N	SE0045	Bridge replacement over Small Creek. Project involves bridge S0532.	0.09	0.18	1	462
CAPE GIRARDEAU	RT OO	SE0030	Bridge replacement over Whitewater River. Project involves bridge N0690.	0.03	0.05	1	3,033
CAPE GIRARDEAU	RT Y	9\$3589	Bridge replacement over Little Indian Creek. Project involves bridge N0198.	0.20	0.20	1	968
CAPE GIRARDEAU	RT Z	953738	Bridge replacements over Hubble Creek and Hubble Creek Overflow. Project involves bridges T0788 and T0842.	0.35	0.70	2	3,221

Southeast District

<u>County</u>	<u>Route</u>	<u>Job</u> <u>Number</u>	Description	<u>Length</u>	<u>Lane</u> <u>Miles</u>	<u>Number of</u> <u>Bridges</u>	<u>Est Total</u> <u>Cost</u> (\$1000)
ASSET MA	ANAGEI	VIENI					
CARTER	BU 60	SE0022	Pavement resurfacing on Bus. 60 in Van Buren.	2.07	4.13	0	380
CARTER	RT A	9\$3609	Bridge replacement over Cane Creek in Ellsinore. Project involves bridge G0348.	0.21	0.42	1	890
CARTER	RT B	953612	Bridge replacement over Ten Mile Creek. Project involves bridge R0240.	0.24	0.47	1	1,205
CARTER	RT D	SE0149	Add rumblestripes from County Road 123 to Bus. 60.	2.06	4.12	0	769
CARTER	RT N	SE0051	Bridge replacement over Middle Brushy Creek. Project involves bridge G0770.	0.14	0.28	1	1,085
CHRISTIAN	RT T	SE0014	Pavement resurfacing from Rte. UU to Rte. 76 in Douglas County.	8.38	16.77	0	823
DENT	MO 72	9P3843	Pavement resurfacing from the east intersection of Rte. 32 to the west intersection of Rte. 21.	33.76	67.53	0	3,743
DOUGLAS	MO 14	9P3701	Pavement resurfacing from Rte. 181 south to Rte. 63.	20.34	40.67	0	1,668
DOUGLAS	MO 14	9P3808	Pavement resurfacing from Rte. Z to Rte. 5.	12.55	25.30	0	1,754
DOUGLAS	MO 14	SE0013	Pavement resurfacing from Bus. 5 to Rte. 181.	31.37	62.73	0	3,149

Southeast District

County	Route	<u>Job</u> <u>Number</u>	Description	<u>Length</u>	<u>Lane</u> <u>Miles</u>	<u>Number of</u> <u>Bridges</u>	<u>Est Total</u> <u>Cost</u> (\$1000)
DOUGLAS	BU 5	SE0016	Pavement resurfacing on Bus. 5 loop in Ava.	2.36	5.59	0	563
DOUGLAS	MO 76	SE0012	Pavement resurfacing from Rte. 5 to Rte. 181. Project involves bridges P0351 and T0609.	33.11	66.22	2	4,026
DOUGLAS	MO 76	SE0025	Bridge rehabilitation over Indian Creek. Project involves bridge T0972.	0.05	0.09	1	792
DOUGLAS	MO 95	SE0020	Pavement resurfacing from Rte. 76 to Rte. 14.	9.50	19.00	0	940
DUNKLIN	MO 153	SE0070	Bridge replacement over Drainage Slough. Project involves bridge J0854.	0.10	0.20	1	555
DUNKLIN	MO 164	9P3678	Bridge replacement over Deering Drainage Ditch and Lateral Ditch 4. Project involves bridges L0305 and L0304.	0.40	0.80	2	1,939
DUNKLIN	MO 164	953780	Pavement resurfacing and add rumblestripes from Rte. 412 to Rte. 61.	29.15	58.30	0	9,301
DUNKLIN	BU 25	SE0144	Add center turn lane from Rte. 25 to Broadwater Road.	1.40	2.86	0	1,633
DUNKLIN	US 412	SE0058	Pavement resurfacing from Rte. VV to Rte. 84.	1.40	6.90	0	712
DUNKLIN	MO 53	9P3768	Bridge replacement over Drainage Ditch 2 and Lateral Ditch 2. Project involves bridges G0423 and G0424.	0.27	0.54	2	2,753

Southeast District

County	<u>Route</u>	<u>Job</u> <u>Number</u>	Description	<u>Length</u>	<u>Lane</u> <u>Miles</u>	<u>Number of</u> <u>Bridges</u>	<u>Est Total</u> <u>Cost</u> (\$1000)
ASSET M	ANAGE	MENT					
DUNKLIN	US 62	9P3667	Pavement resurfacing from Arkansas State line to Rte. 53 and from Rte. 53 to Rte. 25. Add rumblestripes from Arkansas State line to Rte. 53.	10.29	20.58	0	2,509
DUNKLIN	MO 84	9P3839	Pavement resurfacing from Rte. O to Rte. 412 through Kennett.	2.72	8.60	0	843
DUNKLIN	MO 84	SE0132	Signal replacement at Rte. 84 and Kennett Street in Kennett, Rte. 84 and Main Street in Kennett, Rte. 61 and Cape Rock Drive in Cape Girardeau and at Rte. 62 and Rte. 105 in Charleston.	1.20	3.95	0	2,556
DUNKLIN	RT A	9S3676	Bridge replacements over Drainage Ditch 5, Main Drainage Ditch and Levee Ditch. Project involves bridges S0973, S0974 and S0975.	0.60	1.20	3	1,750
DUNKLIN	RT D	SE0079	Pavement preservation from Rte. 25 to Rte. 61.	22.24	44.48	0	671
DUNKLIN	RT DD	SE0095	Bridge painting over Saint Francis River and over Rte. 60 at Marble Hill Road and Rte. T in Butler County. Project involves bridges A2382, A3723 and A3681.	0.26	0.51	2	874
DUNKLIN	RT F	SE0055	Pavement preservation treatment from Rte. 412 to Arkansas State line.	5.70	11.40	0	187
DUNKLIN	RT H	SE0088	Bridge improvement over Lateral Ditch No. 2. Project involves bridge X0586.	0.20	0.40	1	906
DUNKLIN	RT J	SE0086	Bridge improvement over Drainage Ditch. Project involves bridge S0375.	0.20	0.40	1	610
DUNKLIN	RT MM	SE0130	Bridge replacement over Lateral Ditch 1. Project involves bridge N0626.	0.20	0.40	1	1,241

Southeast District

County	Route	<u>Job</u> <u>Number</u>	Description	<u>Length</u>	<u>Lane</u> <u>Miles</u>	<u>Number of</u> <u>Bridges</u>	<u>Est Total</u> <u>Cost</u> (\$1000)
ASSET M	ANAGEN	VIENI					
DUNKLIN	RT N	SE0054	Pavement preservation treatment from Rte. 412 to Rte. 164.	6.92	13.85	0	210
DUNKLIN	RT N	SE0101	Bridge replacement over Drainage Ditch 35. Project involves bridge P0876.	0.20	0.40	1	678
DUNKLIN	RT UU	SE0065	Bridge replacement over Lateral Ditch 78 and Lateral Ditch 79. Project involves bridges P0663 and P0664.	0.40	0.80	2	1,448
DUNKLIN	RT WW	SE0053	Pavement preservation treatment from Rte. 53 to Rte. J.	5.58	11.16	0	184
DUNKLIN	RT Y	SE0102	Pavement resurfacing from Rte. 412 to Rte. 164.	9.13	18.26	0	927
DUNKLIN	RT YY	SE0103	Pavement resurfacing from Rte. 164 to end of state maintenance.	0.52	1.03	0	29
DUNKLIN	RT Z	9S3774	Bridge replacement over Main Drainage Ditch. Project involves bridge S0924.	0.20	0.40	1	828
HOWELL	MO 137	953801	Bridge replacement over BNSF Railway. Project involves bridge K0789.	0.22	0.45	1	5,296
HOWELL	MO 142	953684	Bridge replacement over Myatt Creek. Project involves bridge P0058.	0.20	0.40	1	1,700
HOWELL	MO 142	953846	Pavement resurfacing from Rte. E to Bus. 63 in Thayer.	26.18	52.35	0	2,320

Southeast District

<u>County</u>	<u>Route</u>	<u>Job</u> Number	Description	<u>Length</u>	<u>Lane</u> <u>Miles</u>	<u>Number of</u> <u>Bridges</u>	<u>Est Total</u> <u>Cost</u> (\$1000)
ASSET M	ANAGE	MENT					
HOWELL	US 160	SE0006	Pavement resurfacing from County Road 6070 to Rte. 63.	0.59	2.94	0	276
HOWELL	MO 17	9S3692	Pavement resurfacing from Rte. 63 to Arkansas State line.	17.86	35.73	0	2,420
HOWELL	BU 63	SE0133	Signal replacement at Bus. 63 and Missouri Avenue in West Plains and at Porter Wagoner Boulevard and Broadway in West Plains.	0.45	1.70	0	1,561
HOWELL	US 63	SE0004	Pavement resurfacing from south of Rte. 60 to north of Rte. P.	4.70	9.41	0	1,122
HOWELL	RT DD	SE0009	Pavement resurfacing from Rte. 137 to end of state maintenance.	3.73	7.45	0	320
HOWELL	RT JJ	SE0011	Pavement resurfacing from Rte. 160 to Arkansas State line.	13.29	26.58	0	1,301
HOWELL	RT JJ	SE0034	Bridge replacement over South Fork Spring River. Project involves bridge P0797.	0.06	0.12	1	1,597
HOWELL	RT WW	SE0008	Pavement resurfacing from Rte. 17 to end of state maintenance.	3.78	7.55	0	331
HOWELL	RT ZZ	9\$3845	Pavement resurfacing from Rte. 63 to end of state maintenance.	7.58	15.16	0	701
IRON	MO 143	953783	Pavement preservation treatment from Rte. 49 to Rte 34.	17.40	34.80	0	501

Southeast District

<u>County</u>	<u>Route</u>	<u>Job</u> <u>Number</u>	Description	<u>Length</u>	<u>Lane</u> <u>Miles</u>	<u>Number of</u> <u>Bridges</u>	<u>Est Total</u> <u>Cost</u> (\$1000)
ASSET M	ANAGE	MENT					
IRON	MO 21	9P3570	Pavement resurfacing from Rte. 32 to Rte. N.	6.81	13.62	0	1,475
IRON	MO 32	SE0038	Bridge replacement over Reid Creek. Project involves bridge G0269.	0.08	0.17	1	509
IRON	MO 32	SE0039	Bridge replacement over Richardson Creek. Project involves bridge G0270.	0.06	0.12	1	214
IRON	MO 32	SE0040	Bridge replacement over Keesling Creek. Project involves bridge G0272.	0.33	0.65	1	310
IRON	MO 32	SE0148	Pavement preservation treatment, add shoulders, curve widening and curve relocation from Rte. KK to Rte. Z.	8.22	16.44	0	4,852
IRON	MO 49	9P3796	Pavement preservation treatment from Rte. 21 to Rte. 34 and add rumblestripes from Rte. 143 to Rte. 34.	28.80	57.60	0	3,053
IRON	MO 49	9P3849	Bridge replacement over Branch Creek near Vulcan. Project involves bridge G0633.	0.09	0.18	1	1,226
IRON	MO 72	9P3736	Pavement resurfacing and add rumblestripes from Rte. 21 to Rte. 67.	17.74	35.49	0	5,480
IRON	RT M	SE0120	Bridge box culvert extension over Mill Dam Creek. Project involves bridge X0524.	0.20	0.40	1	294
LACLEDE	MO 5	9P3697	Pavement resurfacing from Rte. J to Rte. 60.	30.86	61.72	0	3,911

Southeast District

<u>County</u>	<u>Route</u>	<u>Job</u> <u>Number</u>	Description	<u>Length</u>	<u>Lane</u> <u>Miles</u>	<u>Number of</u> <u>Bridges</u>	<u>Est Total</u> <u>Cost</u> (\$1000)
ASSET MA	ANAGEN	JENT					
LACLEDE	MO 95	953696	Pavement and bridge resurfacing from Rte. 32 to Rte. 60. Project involves bridge A2113.	28.66	57.32	1	2,572
MADISON	BU 67	SE0018	Pavement resurfacing from Rte. 72 to Rte. E.	4.48	8.97	0	723
MADISON	E OR 67	SE0017	Pavement resurfacing from Rte. 72 to end of state maintenance.	0.70	1.39	0	108
MADISON	US 67	SE0069	Intersection improvements at Rte. A and Rte. C.	1.40	5.60	0	1,659
MADISON	MO 72	SE0043	Pavement resurfacing from Rte. 67 to Rte. OO.	2.16	4.28	0	651
MADISON	MO 72	SE0085	Bridge replacement over Turkey Creek. Project involves bridge G0328.	0.20	0.40	1	2,559
MADISON	RT C	SE0035	Bridge replacement over Leatherwood Creek. Project involves bridge T0763.	0.05	0.10	1	965
MADISON	RT M	SE0036	Bridge replacement over Shetley Creek. Project involves bridge T0092.	0.09	0.18	1	1,244
MADISON	RT M	SE0037	Bridge replacement over Big Creek. Project involves bridge T0093.	0.05	0.09	1	935
MISSISSIPPI	MO 102	953680	Bridge replacement over Black Bayou. Project involves bridge T0545.	0.20	0.40	1	1,050

Southeast District

County	Route	<u>Job</u> <u>Number</u>	Description	<u>Length</u>	<u>Lane</u> <u>Miles</u>	<u>Number of</u> <u>Bridges</u>	<u>Est Total</u> <u>Cost</u> (\$1000)
MISSISSIPPI	MO 105	953714	Pavement resurfacing from Rte. 62 in Charleston to Rte. 80 in East Prairie.	10.64	23.94	0	3,041
MISSISSIPPI	IS 57	913730	Pavement resurfacing in the northbound lane from east of Rte. B to west of Rte. 105 and from Rte. 105 to Rte. 60 and on I-55 in the southbound lane from 0.6 mile north of Rte. O to the Arkansas State line.	1.73	5.48	0	8,812
MISSISSIPPI	IS 57	913583	Payment to IDOT for bridge painting on Mississippi River "Cairo bridge." Project involves bridge A2000.	0.50	2.00	1	15,006
MISSISSIPPI	IS 57	913666	Payment to IDOT for deck sealing on Mississippi River "Cairo bridge." Project involves bridge A2000.	0.30	1.20	1	78
MISSISSIPPI	IS 57	913765	Payment to IDOT for replacing approach pavement on Mississippi River "Cairo bridge." Project involves bridge A2000.	0.30	1.20	1	503
MISSISSIPPI	US 60	9S3707	Add rumblestripes from Rte. EE to Mississippi River Bridge.	4.84	9.68	0	673
MISSISSIPPI	MO 75	9S3769	Bridge replacement over Drainage Ditch 14. Project involves bridge F0757.	0.20	0.40	1	534
MISSISSIPPI	MO 77	SE0062	Bridge replacements over Lateral Ditch 3, Main Ditch, Lateral Ditch 4 and Lateral Ditch 7. Project involves bridges T0418, T0419, T0542 and T0543.	0.80	1.60	4	4,732
MISSISSIPPI	MO 80	SE0077	Bridge replacements over Drainage Ditch 23 and Drainage Ditch 29. Project involves bridges F0786 and F0788.	0.40	0.80	2	1,536
MISSISSIPPI	RT D	SE0076	Bridge replacement over Governor's Diversion Ditch. Project involves bridge Z0757.	0.20	0.40	1	945

Southeast District

<u>County</u>	<u>Route</u>	<u>Job</u> <u>Number</u>	Description	<u>Length</u>	<u>Lane</u> <u>Miles</u>	<u>Number of</u> <u>Bridges</u>	<u>Est Total</u> <u>Cost</u> (\$1000)
ASSET MA	NAGE	MENT					
MISSISSIPPI	RT DD	9\$3679	Bridge replacement over Drainage Ditch 31. Project involves bridge X0396.	0.10	0.10	1	776
MISSISSIPPI	RT DD	SE0078	Bridge replacement over Drainage Ditch 23. Project involves bridge X0395.	0.20	0.40	1	873
MISSISSIPPI	RT UU	9\$3715	Pavement resurfacing from Rte. 62 in Charleston to Rte. D.	5.42	10.84	0	601
NEW MADRID	IS 55	913844	Pavement resurfacing on southbound lanes from Rte. 61 north to north of Rte. A and on northbound lanes from Rte. A to Rte. 61 North.	20.14	87.34	0	15,460
NEW MADRID	BU 60	953722	Pavement resurfacing and add rumblestripes from Rte. 60 to Rte. 114 near Sikeston.	1.30	3.50	0	1,339
NEW MADRID	US 61	9\$3516	Pavement resurfacing from 0.1 mile north of Rte. 60 in Sikeston to 0.3 mile south of I-55 at exit 44.	21.36	44.27	0	5,112
NEW MADRID	US 61	953798	Upgrade pedestrian facilities to comply with the ADA Transition Plan at various locations in Lilbourn, Cooter, Hayti, Portageville, Parma, Matthews and Vanduser. \$1,216,000 Statewide Transportation Alternative funds.	2.22	4.44	0	1,739
NEW MADRID	US 62	SE0089	Bridge replacement over Drain Ditch 44. Project involves bridge F0204.	0.20	0.40	1	792
NEW MADRID	RT D	953641	Bridge replacement over Drainage Ditch 1. Project involves bridge L0224.	0.23	0.47	1	1,656
NEW MADRID	RT D	9\$3724	Bridge replacement over Drainage Ditch 1. Project involves bridge L0226.	0.21	0.43	1	700

Southeast District

<u>County</u>	<u>Route</u>	<u>Job</u> <u>Number</u>	Description	<u>Length</u>	<u>Lane</u> <u>Miles</u>	<u>Number of</u> <u>Bridges</u>	<u>Est Total</u> <u>Cost</u> (\$1000)
ASSET MA	NAGE	MENT					
NEW MADRID	RT E	SE0127	Bridge replacement over Little River Ditch 251. Project involves bridge T0254.	0.20	0.40	1	883
NEW MADRID	RT E	9\$3723	Bridge replacement over Otter Slough Ditch. Project involves bridge S0443.	0.21	0.43	1	768
NEW MADRID	RT J	SE0059	Pavement resurfacing from Rte. 62 to Rte. 153.	3.97	7.94	0	407
NEW MADRID	RT T	953800	Pavement preservation treatment from Rte. 61 to end of state maintenance.	8.60	17.20	0	257
NEW MADRID	RT U	SE0080	Pavement preservation treatment from Rte. D to Rte. 61.	4.46	8.92	0	160
NEW MADRID	RT W	SE0124	Pavement resurfacing from Rte. Z to Rte. 61.	8.23	16.46	0	827
NEW MADRID	RT ZZ	SE0107	Bridge replacement over Drainage Ditch 52. Project involves bridge T0783.	0.20	0.40	1	842
OREGON	US 160	953802	Bridge replacement over Cox Creek. Project involves bridge H0173.	0.20	0.40	1	1,237
OREGON	US 160	SE0021	Pavement resurfacing from Rte. FF to Rte. 21 and add rumblestripes from Rte. C to Rte. 21.	28.75	57.52	1	4,795
OREGON	US 160	SE0041	Bridge replacement over Barren Fork Creek. Project involves bridge H0458.	0.04	0.08	1	1,547

Southeast District

<u>County</u>	<u>Route</u>	<u>Job</u> <u>Number</u>	Description	<u>Length</u>	<u>Lane</u> <u>Miles</u>	<u>Number of</u> <u>Bridges</u>	<u>Est Total</u> <u>Cost</u> (\$1000)
ASSET MA	ANAGEI	VIENI					
OREGON	MO 19	SE0033	Bridge replacement over Eleven Point River. Project involves bridge K0344.	0.10	0.20	1	3,608
OREGON	RT AA	953809	Pavement resurfacing from Rte. 19 to end of state maintenance.	9.18	18.36	0	813
OREGON	RT M	SE0108	Add rumblestripes from Rte. 160 to Rte. 63. \$1,836,000 Open Container funds.	9.64	19.27	0	2,269
OZARK	US 160	9P3728	Bridge washing over Bull Shoals Lake. Project involves bridge K0817.	0.50	1.00	1	51
OZARK	RT PP	SE0015	Pavement resurfacing from Rte. H to Rte. 160.	5.31	10.62	0	523
PEMISCOT	IS 155	913729	Bridge washing over the Mississippi River and Rte. 74 over the Mississippi River in Cape Girardeau County. Project involves bridges A1700 and A5076.	0.96	3.91	2	121
PEMISCOT	MO 164	9S3795	Pavement preservation treatment from I-55 to Rte. D.	5.31	10.62	0	168
PEMISCOT	RT A	9S3778	Pavement resurfacing from Rte. 412 to Rte. EE.	10.95	21.90	0	922
PEMISCOT	RT A	9\$3794	Pavement preservation treatment from Rte. EE to I-55.	10.34	20.68	0	309
PEMISCOT	RT B	SE0104	Bridge replacement over Drainage Ditch 66. Project involves bridge L0349.	0.20	0.40	1	1,123

Southeast District

<u>Route</u>	<u>Job</u> <u>Number</u>	Description	<u>Length</u>	<u>Lane</u> <u>Miles</u>	<u>Number of</u> <u>Bridges</u>	<u>Est Total</u> <u>Cost</u> (\$1000)
ANAGEI	MENT					
RT C	9S3770	Bridge replacement over Drainage Ditch 4. Project involves bridge S0712.	0.20	0.40	1	595
RT D	SE0075	Pavement resurfacing and add rumblestripes from Rte. U to Rte. 164.	6.07	12.14	0	2,604
RT DD	SE0074	Pavement resurfacing from Rte. 164 to Arkansas State line.	6.47	12.94	0	702
RT E	9\$3675	Pavement improvements from Rte. 61 to Rte. DD.	7.74	15.47	0	800
RT J	SE0105	Pavement resurfacing from Rte. 84 to Rte. K.	4.96	9.93	0	505
RT O	9S3669	Bridge replacement over Pemiscot Bayou. Project involves bridge P0132.	0.20	0.40	1	667
RT A	9\$3792	Pavement preservation treatment from Rte. 61 to end of state maintenance.	12.88	25.76	0	375
RT B	953821	Pavement resurfacing from National Guard Drive to Rte. KK.	11.29	22.58	0	1,145
RT C	9\$3793	Pavement preservation treatment from Rte. A to Rte. 61.	12.10	24.20	0	358
RT C	SE0056	Bridge replacement over Apple Creek. Project involves bridge P0803.	0.02	0.03	1	2,123
	ANAGEI RT C RT D RT D RT E RT J RT O RT A RT A RT B RT C	RouteNumberRT C9S3770RT DSE0075RT DDSE0074RT E9S3675RT JSE0105RT O9S3669RT A9S3792RT B9S3793	RouteNumberDescriptionANAGEMENTRT C9S3770Bridge replacement over Drainage Ditch 4. Project involves bridge S0712.RT DSE0075Pavement resurfacing and add rumblestripes from Rte. U to Rte. 164.RT DDSE0074Pavement resurfacing from Rte. 164 to Arkansas State line.RT E9S3675Pavement improvements from Rte. 61 to Rte. DD.RT JSE0105Pavement resurfacing from Rte. 84 to Rte. K.RT O9S3669Bridge replacement over Pemiscot Bayou. Project involves bridge P0132.RT A9S3792Pavement preservation treatment from Rte. 61 to end of state maintenance.RT B9S3821Pavement preservation treatment from Rte. A to Rte. 61.	RouteNumberDescriptionLengthANAGEMENTRT C953770Bridge replacement over Drainage Ditch 4. Project involves bridge 50712.0.20RT DSE0075Pavement resurfacing and add rumblestripes from Rte. U to Rte. 164.6.07RT DDSE0074Pavement resurfacing from Rte. 164 to Arkansas State line.6.47RT E953675Pavement improvements from Rte. 61 to Rte. DD.7.74RT JSE0105Pavement resurfacing from Rte. 84 to Rte. K.4.96RT O953669Bridge replacement over Pemiscot Bayou. Project involves bridge P0132.0.20RT A953792Pavement preservation treatment from Rte. 61 to end of state maintenance.12.88RT B953821Pavement preservation treatment from Rte. 61.11.29RT C953793Pavement preservation treatment from Rte. 61.12.10	RouteNumberDescriptionLengthMilesANAGEMENTRT C953770Bridge replacement over Drainage Ditch 4. Project involves bridge S0712.0.200.40RT DSE0075Pavement resurfacing and add rumblestripes from Rte. U to Rte. 164.6.0712.14RT DDSE0074Pavement resurfacing from Rte. 164 to Arkansas State line.6.4712.94RT E953675Pavement resurfacing from Rte. 61 to Rte. DD.7.7415.47RT JSE0105Pavement resurfacing from Rte. 84 to Rte. K.4.969.93RT O953669Bridge replacement over Pemiscot Bayou. Project involves bridge P0132.0.200.40RT A953792Pavement preservation treatment from Rte. 61 to end of state maintenance.12.8825.76RT B953821Pavement preservation treatment from Rte. A to Rte. 61.12.1024.20RT C953793Pavement preservation treatment from Rte. A to Rte. 61.12.1024.20	RouteNumberDescriptionLengthMilesBridgesANAGEMENTRT C953770Bridge replacement over Drainage Ditch 4. Project involves bridge 50712.0.200.401RT DSE0075Pavement resurfacing and add rumblestripes from Rte. U to Rte. 164.6.0712.140RT DSE0074Pavement resurfacing from Rte. 164 to Arkansas State line.6.4712.940RT E953675Pavement improvements from Rte. 61 to Rte. DD.7.7415.470RT JSE0105Pavement resurfacing from Rte. 84 to Rte. K.4.969.930RT A953695Bridge replacement over Pemiscot Bayou. Project involves bridge P0132.0.001RT A953792Pavement preservation treatment from Rte. 61 to end of state maintenance.12.8825.760RT B953821Pavement preservation treatment from Rte. At to Rte. 61.12.1024.200

Southeast District

<u>County</u>	<u>Route</u>	<u>Job</u> <u>Number</u>	Description	<u>Length</u>	<u>Lane</u> <u>Miles</u>	<u>Number of</u> <u>Bridges</u>	<u>Est Total</u> <u>Cost</u> (\$1000)
ASSET M	ANAGEN	VENT					
PERRY	RT K	9S3671	Bridge rehabilitation over Apple Creek. Project involves bridge N0877.	0.20	0.40	1	631
PERRY	RT K	953791	Pavement preservation treatment from Rte. B to Rte. O.	5.70	11.40	0	178
PERRY	RT NN	953771	Bridge replacement over Saline Creek. Project involves bridge N0062.	0.20	0.40	1	1,738
PERRY	RT P	953799	Pavement preservation treatment from Rte. 61 to Rte. C.	6.67	13.34	0	205
PERRY	RT T	9S3670	Bridge replacement over Saline Creek. Project involves bridge S0734.	0.20	0.40	1	2,188
REYNOLDS	MO 34	SE0003	Pavement resurfacing from Rte. 21 to near Wayne County line.	9.21	14.87	0	1,209
REYNOLDS	RT AA	953786	Pavement preservation treatment from end of state maintenance to Rte. 49.	6.90	13.80	0	211
REYNOLDS	RT B	953688	Bridge replacement over Logan Creek. Project involves bridge S0851.	0.20	0.40	1	1,726
RIPLEY	MO 142	9S3685	Bridge replacement over Drainage Ditch 2. Project involves bridge T0758.	0.20	0.40	1	561
RIPLEY	MO 142	SE0031	Bridge replacement over Harris Creek. Project involves bridge S0814.	0.04	0.08	1	790

Southeast District

<u>County</u>	<u>Route</u>	<u>Job</u> <u>Number</u>	Description	<u>Length</u>	<u>Lane</u> <u>Miles</u>	<u>Number of</u> <u>Bridges</u>	<u>Est Total</u> <u>Cost</u> (\$1000)
ASSET M	ANAGEN	VIENI					
RIPLEY	MO 142	SE0032	Bridge replacement over Logan Creek. Project involves bridge S0889.	0.04	0.09	1	1,333
RIPLEY	US 160	953806	Pavement and bridge resurfacing from south intersection of Rte. 21 to Rte. JJ. Project involves bridge A3087.	9.13	23.56	1	2,676
RIPLEY	RT W	9S3817	Bridge replacement over Drainage Ditch 1. Project involves bridge P0676.	0.20	0.40	1	1,148
RIPLEY	RT W	953848	Bridge replacement over Drainage Ditch 3. Project involves bridge P0677.	0.20	0.40	1	1,147
SCOTT	US 61	9S3777	Pavement resurfacing from Rte. 77 to Rte. Y.	11.03	22.88	0	2,433
SCOTT	RT A	953827	Pavement resurfacing from Rte. 77 to Rte. 61.	9.02	18.16	0	1,017
SCOTT	RT BB	953741	Pavement resurfacing and add rumblestripes from Rte. ZZ to Rte. 114 near Sikeston.	3.87	7.74	0	1,624
SCOTT	RT C	953727	Bridge rehabilitation over St. Johns Drainage Ditch. Project involves bridge N0761.	0.23	0.46	1	565
SCOTT	RT E	SE0082	Pavement preservation treatment from Rte. 77 to Commerce.	8.01	16.02	0	252
SCOTT	RT H	SE0081	Pavement preservation treatment from Rte. 77 to Rte. U.	5.77	11.54	0	189

Southeast District

<u>County</u>	<u>Route</u>	<u>Job</u> Number	Description	<u>Length</u>	<u>Lane</u> <u>Miles</u>	<u>Number of</u> <u>Bridges</u>	<u>Est Total</u> <u>Cost</u> (\$1000)
ASSET MA	ANAGE	MENT					
SCOTT	RT H	SE0123	Pavement resurfacing from Rte. U to Rte. 62.	8.09	16.18	0	1,361
SCOTT	RT M	9\$3813	Pavement resurfacing from Rte. A to I-55.	7.46	14.92	0	1,247
SCOTT	RT N	SE0143	Intersection improvements at Rte. K.	0.10	0.20	0	462
SCOTT	RT N	953811	Pavement resurfacing from Rte. E to Rte. D.	10.09	20.18	0	849
SCOTT	RT Y	SE0150	Intersection improvements at Rte. BB.	0.50	1.00	0	1,299
SCOTT	RT Z	9S3640	Bridge replacement over Drainage Ditch 1. Project involves bridge S0971.	0.21	0.43	1	784
SCOTT	RT ZZ	953743	Pavement resurfacing and add rumblestripes from beginning of state maintenance to Rte. 61 near Sikeston. Rumblestripes only from Rte. BB to 0.5 mile west of Rte. 61.	4.34	8.74	0	1,228
SHANNON	MO 19	9P3687	Bridge replacement over Hurricane Creek. Project involves bridge K0358.	0.20	0.40	1	1,896
SHANNON	MO 19	9P3785	Pavement preservation treatment from Rte. 60 to Rte. 160.	25.80	51.60	0	730
SHANNON	MO 19	9P3814	Bridge replacement over Spring Valley. Project involves bridge J0420.	0.26	0.52	1	8,015

Southeast District

<u>County</u>	<u>Route</u>	<u>Job</u> <u>Number</u>	Description	<u>Length</u>	<u>Lane</u> <u>Miles</u>	<u>Number of</u> <u>Bridges</u>	<u>Est Total</u> <u>Cost</u> (\$1000)
ASSET MA	NAGEI	MENT					
ST. FRANCOIS	MO 221	9\$3853	Box culvert replacement over Brewers Creek. Project involves bridge Y0935.	0.08	0.25	1	588
ST. FRANCOIS	MO 32	9P3852	Pavement and bridge resurfacing from High Street in Bismark to the south intersection of Bus. 32. Project involves bridges A2668 and A2670.	6.95	13.91	2	2,282
ST. FRANCOIS	BU 67	9S3851	Pavement resurfacing from Rte 8. to Main Street through Park Hills.	0.91	1.86	0	549
ST. FRANCOIS	US 67	SE0002	Pavement resurfacing from Jefferson County line to Rte. 221.	21.48	90.74	0	11,711
ST. FRANCOIS	US 67	SE0068	Interchange improvements and bridge replacement at Rte. 32 in Leadington. Project involves bridge A0144.	0.40	1.62	1	16,039
ST. FRANCOIS	MO 8	9P3448	Add intersection turn lanes and upgrade signals at State Street in Desloge.	0.15	0.48	0	1,877
ST. FRANCOIS	MO 8	SE0010	Pavement resurfacing from Washington County line to RR Bridge (Bus. 67) and add shoulders from east of Rte. P to RR Bridge (Bus. 67).	6.85	14.12	0	1,775
ST. FRANCOIS	RT B	SE0152	Add rumblestripes from Rte. 32 to Rte. 221.	7.25	14.51	0	1,544
ST. FRANCOIS	RT BB	9S3789	Pavement preservation treatment from Rte. M to Rte. 32.	6.38	12.76	0	200
ST. FRANCOIS	RT C	9S3788	Pavement preservation treatment from Rte. D to Rte. 32.	12.80	25.60	0	372

Southeast District

County	Route	<u>Job</u> <u>Number</u>	Description	<u>Length</u>	<u>Lane</u> Miles	<u>Number of</u> <u>Bridges</u>	<u>Est Total</u> <u>Cost</u> (\$1000)
ST. FRANCOIS	RT D	SE0050	Rebuild pavement and add turn lanes from Rte. EE to Rte. 32.	0.52	1.04	0	2,844
ST. FRANCOIS	RT F	9\$3797	Pavement preservation treatment from Rte. OO to Rte. WW.	11.88	23.76	0	346
ST. FRANCOIS	RT K	SE0019	Pavement and bridge resurfacing from Rte. 47 to Rte. D. Project involves bridge A0968.	6.95	14.09	1	1,330
ST. FRANCOIS	RT K	SE0154	Intersection improvements at North Wood Drive.	0.14	0.30	0	2,037
ST. FRANCOIS	RT NN	9S3787	Pavement preservation treatment from Rte. N to Rte. 221.	4.30	8.60	0	139
ST. FRANCOIS	RT OO	953490	Pavement and bridge resurfacing and add rumblestripes from 0.1 mile south of Rte. 32 in Farmington to Rte. 72 in Fredericktown. Project involves bridges H0488, J0081, J0080, H0500, J0079 and H0501.	16.76	33.52	6	6,918
STE. GENEVIEVE	MO 32	9S3854	Drainage improvements 0.25 mile east of Rte. 61 and at Siebert Rd.	0.80	2.00	0	3,476
STE. GENEVIEVE	IS 55	913830	Job Order Contracting for concrete pavement repair from the Jefferson County line to the Arkansas State line and all of I-57 and I-155.	198.10	812.35	0	286
STE. GENEVIEVE	IS 55	9 3831	Job Order Contracting for asphalt pavement repair from the Jefferson County line to the Arkansas State line and all of I-57 and I-155.	198.10	812.35	0	286
STE. GENEVIEVE	IS 55	SE0112	Job Order Contracting for asphalt pavement repair from the Jefferson County line to the Arkansas State line and all of I-57 and all of I-155.	198.09	812.14	0	291

Southeast District

<u>County</u>	<u>Route</u>	<u>Job</u> <u>Number</u>	Description	<u>Length</u>	<u>Lane</u> <u>Miles</u>	<u>Number of</u> <u>Bridges</u>	<u>Est Total</u> <u>Cost</u> (\$1000)
ASSET MA	ANAGE	MENT					
STE. GENEVIEVE	IS 55	SE0134	Job Order Contracting for concrete pavement repair from the Jefferson County line to the Arkansas State line and all of I-57 and all of I-155.	198.08	812.12	0	293
STE. GENEVIEVE	US 61	9P3855	Intersection improvements at Rte. Y.	0.80	1.60	0	806
STE. GENEVIEVE	RT B	953698	Pavement and bridge resurfacing from Rte. 32 to Rte. WW. Project involves bridges R0535 and R0536.	13.73	27.46	2	1,650
STE. GENEVIEVE	RT M	9S3790	Pavement preservation treatment from Rte. 61 to Rte. J.	7.13	14.36	0	218
STE. GENEVIEVE	RT N	SE0026	Bridge replacement over Saline Creek. Project involves bridge P0631.	0.06	0.13	1	1,189
STE. GENEVIEVE	RT O	9S3699	Pavement resurfacing from Rte. 61 to Rte. 32.	6.20	12.40	0	661
STE. GENEVIEVE	RT Z	SE0094	Bridge painting over I-55 at Rte. Z, Rte. M, county road Eisenbeis Bottom and Rte. 32. Project involves bridges A2460, A2420, A2417 and A2406.	0.12	0.24	4	1,529
STE. GENEVIEVE	RT Z	SE0100	Add rumblestripes from Rte. N to Rte. 61.	4.32	8.64	0	960
STODDARD	MO 114	9\$3725	Bridge improvements over Drainage Ditch 5 and Little River Drainage Ditch. Project involves bridges J0740 and F0565.	0.46	0.91	2	2,435
STODDARD	MO 114	953726	Bridge replacement over Dexter Creek. Project involves bridge K0031.	0.23	0.46	1	2,159

Southeast District

STODDARDMO 259P3674Pavement improvements from Rte. Z to Bus. 25.5.3010.600STODDARDUS 60SE0063Pavement resurfacing from Rte. F to Rte. 25.6.9413.870	<u>Description</u>	<u>County</u>	<u>Length</u>	<u>Lane</u> <u>Miles</u>	<u>Number of</u> <u>Bridges</u>	<u>Est Total</u> <u>Cost</u> (\$1000)
STODDARDMO 259P3674Pavement improvements from Rte. Z to Bus. 25.5.3010.600STODDARDUS 60SE0063Pavement resurfacing from Rte. F to Rte. 25.6.9413.870STODDARDUS 609P3703Shoulder resurfacing from County Road 531 to Rte. 60/61 interchange.6.8321.980		SET MA				
STODDARDUS 60SE0063Pavement resurfacing from Rte. F to Rte. 25.6.9413.870STODDARDUS 609P3703Shoulder resurfacing from County Road 531 to Rte. 60/61 interchange.6.8321.980	ge replacement over Union Pacific Railroad. Project involves bridge K0032.	TODDARD	0.20	0.40	1	2,288
STODDARD US 60 9P3703 Shoulder resurfacing from County Road 531 to Rte. 60/61 interchange. 6.83 21.98 0	ement improvements from Rte. Z to Bus. 25.	TODDARD	5.30	10.60	0	1,391
	ement resurfacing from Rte. F to Rte. 25.	TODDARD	6.94	13.87	0	1,723
STODDARD MO 91 9S3824 Pavement resurfacing from Rte. 25 to Rte. P. 6.59 13.18 0	ulder resurfacing from County Road 531 to Rte. 60/61 interchange.	TODDARD	6.83	21.98	0	1,205
	ement resurfacing from Rte. 25 to Rte. P.	TODDARD	6.59	13.18	0	727
STODDARD RT AB SE0093 Bridge replacement over Drainage Ditch 24. Project involves bridge N0380. 0.20 0.40 1	ge replacement over Drainage Ditch 24. Project involves bridge N0380.	TODDARD	0.20	0.40	1	1,930
STODDARD RT BB SE0122 Pavement resurfacing from Rte. C to Rte. M. 10.77 21.54 0	ement resurfacing from Rte. C to Rte. M.	TODDARD	10.77	21.54	0	882
STODDARD RT J SE0097 Pavement resurfacing from Rte. T to Rte. 25. 19.09 38.19 0	ement resurfacing from Rte. T to Rte. 25.	TODDARD	19.09	38.19	0	1,788
STODDARD RT M 9S3485 Pavement resurfacing from Rte. K to Rte. 25 in Aquilla. 9.35 18.71 0	ement resurfacing from Rte. K to Rte. 25 in Aquilla.	TODDARD	9.35	18.71	0	949
STODDARD RT O SE0116 Bridge replacement over Drainage Ditch 287. Project involves bridge X0730. 0.20 0.40 1	ge replacement over Drainage Ditch 287. Project involves bridge X0730.	TODDARD	0.20	0.40	1	692

Southeast District

<u>County</u>	<u>Route</u>	<u>Job</u> Number	Description	<u>Length</u>	<u>Lane</u> <u>Miles</u>	<u>Number of</u> <u>Bridges</u>	<u>Est Total</u> <u>Cost</u> (\$1000)
ASSET M	ANAGE	MENT					
STODDARD	RT P	9S3642	Bridge replacement over Drainage Ditch 35. Project involves bridge R0185.	0.22	0.43	1	550
STODDARD	RT PP	SE0125	Pavement resurfacing from Rte. 51 to Rte. M.	10.03	20.07	0	843
STODDARD	RT Y	SE0052	Pavement preservation treatment from 0.8 mile north of Rte. P to Kingshighway in Sikeston.	10.98	21.96	0	345
STODDARD	RT ZZ	SE0119	Bridge replacement over Main Drainage Ditch. Project involves bridge N0899.	0.20	0.40	1	978
TEXAS	MO 137	953693	Pavement resurfacing from Rte. 17 to Bus. 60	23.97	47.93	0	2,131
TEXAS	MO 137	SE0027	Bridge replacement over Pine Creek. Project involves bridge S0528.	0.08	0.15	1	1,228
TEXAS	MO 137	SE0028	Bridge replacement over Big Creek. Project involves bridge S0607.	0.05	0.10	1	889
TEXAS	MO 137	SE0029	Bridge replacement over South Prong Jacks Fork. Project involves bridge S0529.	0.08	0.16	1	1,713
TEXAS	MO 17	9P3604	Pavement resurfacing from Rte. 38 to Rte. 63.	7.67	15.99	0	1,225
TEXAS	MO 17	9P3607	Pavement resurfacing from Rte. 32 to Rte. 38.	14.88	29.76	0	4,855

Southeast District

County	Route	<u>Job</u> <u>Number</u> VENT	Description	<u>Length</u>	<u>Lane</u> <u>Miles</u>	<u>Number of</u> <u>Bridges</u>	<u>Est Total</u> <u>Cost</u> (\$1000)
TEXAS	MO 17	9P3690	Bridge rehabilitation over Roubidoux Creek. Project involves bridge L0713.	0.20	0.40	1	1,822
TEXAS	US 63	9P3819	Pavement resurfacing from Rte. CC to Rte. 32.	6.07	14.85	0	3,718
TEXAS	US 63	9P3820	Pavement resurfacing from Rte. E to Rte. B.	2.67	7.46	0	1,405
TEXAS	RT B	953803	Pavement resurfacing from Rte. 63 to end of state maintenance.	23.21	46.42	0	2,093
TEXAS	RT K	SE0042	Pavement resurfacing from Rte. KK to Rte. 17.	4.95	9.90	0	485
TEXAS	RT VV	SE0007	Pavement resurfacing from Rte. 137 to end of state maintenance in Dent County.	9.83	19.65	0	922
VARIOUS	Various	9P3631	Job Order Contracting for asphalt pavement repair on all major highways except interstates.	0.00	0.00	0	287
VARIOUS	Various	9P3624	Job Order Contracting for guard cable and guardrail repair for St. Francois, Ste. Genevieve, Madison, Perry, Cape Girardeau, Wayne, Bollinger, Stoddard, Scott, Butler, New Madrid, Mississippi, Pemiscot and Dunklin Counties.	0.00	0.00	0	2,458
VARIOUS	Various	9P3632	Job Order Contracting for asphalt pavement repair on all major highways except interstates.	0.00	0.00	0	294
VARIOUS	Various	9P3757	Job Order Contracting for concrete pavement repair on all major highways except interstates.	0.00	0.00	0	555

Southeast District

	Route	Job Number	Description	<u>Length</u>	<u>Lane</u> <u>Miles</u>	<u>Number of</u> <u>Bridges</u>	<u>Est Total</u> <u>Cost</u> (\$1000)
ASSET M	ANAGEI						
VARIOUS	Various	9P3832	Job Order Contracting for guard cable and guardrail repair for Wright, Douglas, Ozark, Texas, Howell, Shannon, Reynolds, Iron, Carter, Oregon and Ripley Counties.	0.00	0.00	0	335
VARIOUS	Various	9P3834	Job Order Contracting for erosion control repairs at various locations within the Southeast District.	0.00	0.00	0	1,080
VARIOUS	Various	9P3835	Erosion control repairs at various locations along Rtes. 60 and 67.	0.00	0.00	0	1,143
VARIOUS	Various	9P3850	Wrong way striping and signing at various freeway and expressway interchange locations in Southeast District.	0.00	0.00	0	1,179
VARIOUS	Various	953833	Job Order Contracting for ADA Transition Plan Improvements at various locations in the Southeast District.	0.00	0.00	0	120
VARIOUS	Various	SE0110	Job Order Contracting for erosion control repairs at various locations within the Southeast District.	0.00	0.00	0	1,089
VARIOUS	Various	SE0129	Replace signage on major highways in the Southeast District.	0.00	0.00	0	2,462
VARIOUS	Various	SE0135	Job Order Contracting for concrete pavement repair on all major highways except interstates.	0.00	0.00	0	553
VARIOUS	Various	SE0136	Replace signage on major highways in the Southeast District.	0.00	0.00	0	2,400
VARIOUS	Various	SE0137	Job Order Contracting for guard cable and guardrail repair for Wright, Douglas, Ozark, Texas, Howell, Shannon, Reynolds, Iron, Carter, Oregon and Ripley Counties.	0.00	0.00	0	344

Southeast District

<u>County</u>	<u>Route</u>	<u>Job</u> <u>Number</u>	Description	<u>Length</u>	<u>Lane</u> <u>Miles</u>	<u>Number of</u> <u>Bridges</u>	<u>Est Total</u> <u>Cost</u> (\$1000)
ASSET M	ANAGE	VENT					
VARIOUS	Various	SE0138	Job Order Contracting for guard cable and guardrail repair for St. Francois, Ste. Genevieve, Madison, Perry, Cape Girardeau, Wayne, Bollinger, Stoddard, Scott, Butler, New Madrid, Mississippi, Pemiscot and Dunklin Counties.	0.00	0.00	0	2,562
VARIOUS	Various	SE0139	Erosion control repairs at various locations along Rtes. 60 and 67.	0.00	0.00	0	576
WAYNE	MO 34	9P3784	Pavement preservation treatment from Rte. 67 to County Road 808.	24.24	48.47	0	692
WAYNE	MO 34	9P3816	Bridge rehabilitation over Clark Creek. Project involves bridge A1300.	0.20	0.40	1	2,103
WAYNE	MO 34	SE0049	Pavement resurfacing from Wayne County line to Rte. 49 north.	12.24	24.49	0	2,894
WAYNE	MO 34	SE0141	Upgrade pedestrian facilities to comply with the ADA Transition Plan at various locations in Bloomfield, Glenallen and Piedmont. \$1,201,000 Statewide Transportation Alternative funds.	3.84	7.67	0	1,819
WAYNE	US 67	SE0083	Bridge replacement over Otter Creek. Project involves bridge L0210.	0.20	0.40	1	2,916
WAYNE	US 67	9P3822	Pavement resurfacing from Rte. 49 to south of Rte. JJ, Rte. 172 to south of F and Rte. A to north of Rte. F.	7.42	29.04	0	4,864
WAYNE	RT A	9\$3815	Bridge rehabilitation over Otter Creek. Project involves bridge A0518.	0.20	0.40	1	1,676
WAYNE	RT A	SE0147	Bridge replacement over Small Creek. Project involves bridge S0497.	0.09	0.17	1	1,182

Southeast District

County	Route	Job Number	Description	<u>Length</u>	<u>Lane</u> Miles	<u>Number of</u> <u>Bridges</u>	<u>Est Total</u> <u>Cost</u> (\$1000)
WRIGHT	MO 38	9S3689	Bridge replacement over Dove Creek. Project involves bridge A1812.	0.20	0.40	1	1,890
WRIGHT	MO 38	SE0046	Pavement preservation treatment from Rte. 95 to Rte. 17, Rte. 19 from Riverview Drive to north of Rte. 60, Rte. W from Rte. 17 to Mtn. View, Rte. CC from Rte. 181 to Rte. 63 and Rte. B from Rte. 160 to Rte. 142.	72.18	144.35	0	2,137
WRIGHT	MO 5	9P3605	Pavement resurfacing from Rte. 60 to Rte. A in Douglas County.	17.85	35.94	0	5,772
WRIGHT	US 60	SE0023	Pavement and bridge resurfacing east of Rte. C to east of Cabool. Project involves bridge A2647.	20.00	40.30	1	6,314
WRIGHT	US 60	SE0024	Pavement resurfacing from Rte. 95 to Webster County line.	23.62	47.24	0	7,836
WRIGHT	MO 95	SE0145	Add center turn lane from Red Springs Road to Bus. 60.	1.62	3.49	0	14,050
WRIGHT	RT A	9S3805	Pavement resurfacing from Bus. 60 in Mansfield to Rte. K.	6.00	12.00	0	580
WRIGHT	RT AF	9\$3691	Bridge replacement over Beaver Creek. Project involves bridge N0675.	0.20	0.40	1	2,315
WRIGHT	RT F	9\$3695	Pavement and bridge resurfacing from Rte. 5 to Rte. EE. Project involves bridges A2260 and A2259.	23.30	46.60	2	2,099
WRIGHT	RT M	953611	Box culvert replacement at Parks Creek. Project involves bridge X0164.	0.20	0.40	1	725

Southeast District

<u>County</u>	<u>Route</u>	<u>Job</u> <u>Number</u>	Description	<u>Length</u>	<u>Lane</u> <u>Miles</u>	<u>Number of</u> <u>Bridges</u>	<u>Est Total</u> <u>Cost</u> (\$1000)
ASSET M		MENT					(\$1000)
WRIGHT	RT PP	SE0005	Pavement resurfacing from Rte. C to end of state maintenance.	2.43	4.85	0	226
WRIGHT	RT U	953818	Bridge replacement over BNSF Railway. Project involves bridge H0290.	0.20	0.40	1	1,727
WRIGHT	RT V	953804	Pavement resurfacing from Rte. F to Rte. 5.	7.29	14.57	0	678
ASSET MAN	AGEMENT	Projects	303		6,847.59	153	572,372

Southeast District

		Job			<u>Lane</u>	<u>Number of</u>	Est Total
<u>County</u>	<u>Route</u>	<u>Number</u>	Description	<u>Length</u>	<u>Miles</u>	<u>Bridges</u>	<u>Cost</u> (\$1000)
CAPITAL I	MPRO	VEMEN	r in the second s				
CAPE GIRARDEAU	MO 74	9P3862	Payback to Cape Girardeau for eastbound intersection modification at Minnesota Avenue and construct westbound intersection at Minnesota Avenue. Design, right of way and construction by Cape Girardeau. \$296,000 Cost Share funds.	0.25	1.04	0	306
CAPITAL IMP	PROVEME	NT Project	s 1		1.04	0	306

Fiscal Years 2023 - 2027

Totals Southeast District

District	<u>Number of</u> <u>Projects</u>	<u>Length</u>	<u>Lane</u> <u>Miles</u>	Number of Bridges	<u>Est Total</u> <u>Cost(\$1000)</u>
SOUTHEAST	395	4,101.49	12,024.25	188	1,004,310
Other Projects*	6				3,421
Garvee Payments**	1				94,966
Totals	402				1,102,697

*Other projects are not considered Asset Management or Capital Improvement projects therefore included as total only. Other projects include such things as emergency response operations, Intelligent Transportation System (ITS) operations, and on-call work zone enforcement.

**GARVEE Payments are debt repayments for Safe and Sound, I-64 and Mississippi River Bridge. Includes programmed totals prior to fiscal year 2023.

Statewide projects

		Jop			<u>Lane</u>	<u>Number of</u>	Est Total
<u>County</u>	<u>Route</u>	<u>Number</u>	Description	<u>Length</u>	<u>Miles</u>	<u>Bridges</u>	<u>Cost</u> (\$1000)
ASSET M		MENT					
VARIOUS	Various	ST0001	Safety Circuit Rider statewide liaison for state fiscal year 2024.	0.00	0.00	0	75
VARIOUS	Various	ST0002	Safety Circuit Rider statewide liaison for state fiscal year 2025.	0.00	0.00	0	75
ASSET MAN	AGEMENT	Projects	2			0	150

Fiscal Years 2023 - 2027

Totals Statewide projects

District	<u>Number of</u> <u>Projects</u>	<u>Length</u>	<u>Lane</u> <u>Miles</u>	<u>Number of</u> <u>Bridges</u>	<u>Est Total</u> Cost(\$1000)
STATEWIDE	2			0	150
Other Projects*	0				0
Garvee Payments**	0				0
Totals	2				150

*Other projects are not considered Asset Management or Capital Improvement projects therefore included as total only. Other projects include such things as emergency response operations, Intelligent Transportation System (ITS) operations, and on-call work zone enforcement.

**GARVEE Payments are debt repayments for Safe and Sound, I-64 and Mississippi River Bridge. Includes programmed totals prior to fiscal year 2023.

Fiscal Years 20	23 - 2027				State Totals
District	<u>Number of</u> <u>Projects</u>	Length	Lane Miles	<u>Number of</u> <u>Bridges</u>	Total programmed
NORTHWEST	130	2,142.67	5,216.64	226	639,793
NORTHEAST	174	1,634.80	3,904.18	101	517,821
KANSAS CITY	248	747.86	2,304.83	152	1,331,221
CENTRAL	250	4,108.01	12,923.81	168	880,748
ST. LOUIS	288	1,095.09	4,804.10	456	2,470,145
SOUTHWEST	309	1,760.26	5,374.11	152	1,152,361
SOUTHEAST	402	4,101.49	12,024.25	188	1,102,697
STATEWIDE	2			0	150
Total for all Districts	1,803	15,605.18	46,665.82	1,443	8,094,936

Fiscal Years 202	23 - 2027				State Totals
<u>District</u>	<u>Number of</u> <u>Projects</u>	Length	Lane Miles	<u>Number of</u> <u>Bridges</u>	Total programmed
GARVEE	11	9.76	73.91	0	1,031,601
CAPITAL IMPROVEMENT	42	115.80	452.13	47	1,174,326
OTHER	86	5.24	39.99	0	98,092
ASSET MANAGEMENT	1,664	15,474.37	46,099.78	1,396	5,790,917
Total for all Districts	1,803	15,605.18	46,665.82	1,443	8,094,936

Operations and Maintenance Summary

Calendar Year 2022 - 2024

The information contained on the following pages shows planned work as well as routine maintenance work for the next three calendar years. The planned maintenance work is programmed at 80% the first year, 60% the second year and 40% the third year. The routine maintenance work is a projection of responsive work for the next three years, based on historic data.

T - I - I

	Northwest	Northeast	Kansas City	Central	St. Louis	Southwest	Southeast	<u>Central</u> Office	<u>Total</u> (\$1,000)
2022	Northwest	Northeast	Kansas eity	central	<u>51. Louis</u>	<u>500tinwest</u>	Journeast	onice	<u>(91,000)</u>
Planned Maintenance (80%)	16,275	17,336	12,824	11,588	1,131	16,769	19,823		95,747
Asphalt Pavement Repair	9,849	15,288	7,516	7,007	782	12,640	12,155		65,237
Bridge Deck Seals	116	191	470	287	288	326	320		1,997
Chip Seals	5,541	155	3,966	2,389	0	2,274	5,307		19,631
Concrete Pavement Repair	124	9	0	342	0	275	474		1,225
Pipe Replacement	646	1,694	872	1,563	62	1,254	1,566		7,657
Routine Maintenance	38,525	33,264	38,076	49,212	55,669	57,931	51,077	28,400	352,153
Bridge Maintenance	2,584	2,109	930	2,113	2,112	3,474	4,580	1,800	19,703
Fleet and Utilities	13,800	16,500	13,900	12,300	11,700	13,600	16,300	1,000	99,100
Other	800	1,000	1,900	1,200	2,100	2,400	1,800	14,400	25,600
Roadsides	1,900	2,200	3,100	3,700	5,800	7,300	5,500	7,400	36,900
Roadways	11,640	4,355	11,046	21,099	26,757	21,657	15,297	3,500	115,351
Winter Operations	7,800	7,100	7,200	8,800	7,200	9,500	7,600	300	55,500
2022 Total	54,800	50,600	50,900	60,800	56,800	74,700	70,900	28,400	447,900

Note: Planned Maintenance includes location specific work such as asphalt pavement repairs, chip seals, pipe replacements and bridge deck seals. Routine Maintenance includes responsive work such as winter operations, emergency response and pothole patching and comprehensive statewide work such as striping, mowing, bridge flushing and other operation division expenditures.

Operations and Maintenance Summary

Calendar Year 2022 - 2024

The information contained on the following pages shows planned work as well as routine maintenance work for the next three calendar years. The planned maintenance work is programmed at 80% the first year, 60% the second year and 40% the third year. The routine maintenance work is a projection of responsive work for the next three years, based on historic data.

T - I - I

	Northwest	Northeast	Kansas City	Central	St. Louis	Southwest	Southeast	<u>Central</u> Office	<u>Total</u> (\$1,000)
2023	Northwest	Northeast	Kansas eity	central	<u>51. Louis</u>	<u>30001110031</u>	Journeast		<u>(91,000)</u>
Planned Maintenance (60%)	13,902	22,954	13,083	9,946	690	17,186	16,947		94,708
Asphalt Pavement Repair	8,516	14,159	8,102	6,550	365	12,942	9,696		60,329
Bridge Deck Seals	730	5,179	561	133	303	340	191		7,437
Chip Seals	4,657	2,062	3,455	2,311	0	3,406	5,351		21,241
Concrete Pavement Repair	0	16	0	196	0	142	520		874
Pipe Replacement	0	1,538	965	756	22	357	1,190		4,828
Routine Maintenance	40,898	27,646	37,817	50,854	56,110	57,514	53,953	28,400	353,192
Bridge Maintenance	1,970	0	839	2,267	2,097	3,460	4,709	1,800	17,142
Fleet and Utilities	13,800	16,500	13,900	12,300	11,700	13,600	16,300	1,000	99,100
Other	800	1,000	1,900	1,200	2,100	2,400	1,800	14,400	25,600
Roadsides	1,900	2,200	3,100	3,700	5,800	7,300	5,500	7,400	36,900
Roadways	14,628	846	10,878	22,588	27,213	21,254	18,044	3,500	118,950
Winter Operations	7,800	7,100	7,200	8,800	7,200	9,500	7,600	300	55,500
2023 Total	54,800	50,600	50,900	60,800	56,800	74,700	70,900	28,400	447,900

Note: Planned Maintenance includes location specific work such as asphalt pavement repairs, chip seals, pipe replacements and bridge deck seals. Routine Maintenance includes responsive work such as winter operations, emergency response and pothole patching and comprehensive statewide work such as striping, mowing, bridge flushing and other operation division expenditures.

Operations and Maintenance Summary

Calendar Year 2022 - 2024

The information contained on the following pages shows planned work as well as routine maintenance work for the next three calendar years. The planned maintenance work is programmed at 80% the first year, 60% the second year and 40% the third year. The routine maintenance work is a projection of responsive work for the next three years, based on historic data.

Control

Total

	Northwest	Northeast	Kansas City	Central	<u>St. Louis</u>	Southwest	Southeast	<u>Central</u> Office	<u>Total</u> (\$1,000)
2024	Northwest	Northeast	Kansas erry	central	<u> 3t. Louis</u>	<u>southwest</u>	Journeuse	011100	<u>(91)0007</u>
Planned Maintenance (40%)	9,626	15,648	6,602	7,951	694	14,723	9,762		65,006
Asphalt Pavement Repair	5,552	13,799	4,180	4,523	379	11,904	6,639		46,975
Bridge Deck Seals	363	388	207	166	313	313	367		2,116
Chip Seals	3,711	335	2,081	2,288	0	2,058	2,317		12,791
Concrete Pavement Repair	0	0	0	302	0	63	179		543
Pipe Replacement	0	1,126	134	673	2	385	261		2,580
Routine Maintenance	45,174	34,952	44,298	52,849	56,106	59,977	61,138	28,400	382,894
Bridge Maintenance	2,337	1,912	1,193	2,234	2,087	3,487	4,533	1,800	19,584
Fleet and Utilities	13,800	16,500	13,900	12,300	11,700	13,600	16,300	1,000	99,100
Other	800	1,000	1,900	1,200	2,100	2,400	1,800	14,400	25,600
Roadsides	1,900	2,200	3,100	3,700	5,800	7,300	5,500	7,400	36,900
Roadways	18,537	6,240	17,005	24,615	27,219	23,690	25,404	3,500	146,210
Winter Operations	7,800	7,100	7,200	8,800	7,200	9,500	7,600	300	55,500
2024 Total	54,800	50,600	50,900	60,800	56,800	74,700	70,900	28,400	447,900
2022 - 2024 Total	164,400	151,800	152,700	182,400	170,400	224,100	212,700	85,200	1,343,700

Note: Planned Maintenance includes location specific work such as asphalt pavement repairs, chip seals, pipe replacements and bridge deck seals. Routine Maintenance includes responsive work such as winter operations, emergency response and pothole patching and comprehensive statewide work such as striping, mowing, bridge flushing and other operation division expenditures.